COUNCIL MEMBERS: LOCATION & CONTACT:

Mayor Debbie Bertlin, Deputy Mayor Salim Nice, Councilmembers: Lisa Anderl, Bruce Bassett, Wendy Weiker, David Wisenteiner, and Benson Wong Mercer Island City Hall - Council Chambers 9611 SE 36th Street | Mercer Island, WA 98040 Phone: 206.275.7793 | www.mercergov.org

In compliance with the Americans with Disabilities Act, those requiring accommodation for Council meetings should notify the City Clerk's Office at least 24 hours prior to the meeting at 206.275.7793.

CALL TO ORDER & ROLL CALL, 5:30 PM

AGENDA APPROVAL

STUDY SESSION

1. AB 5613: Aubrey Davis Park Master Plan Review

Recommended Action:

No formal action required. Receive report and provide direction to staff for final plan development.

SPECIAL BUSINESS, 7:00 PM

2. AB 5618: Domestic Violence Action Month Proclamation No. 247

Recommended Action:

Mayor presents the proclamation proclaiming October 2019 as Domestic Violence Action Month.

CITY MANAGER REPORT

APPEARANCES

CONSENT CALENDAR

3. Payroll: \$852,778.37 (10/11/2019)

4. AB 5614: HB 1406 Resolution No. 1568 - Shared Revenue for Affordable Housing

Recommended Action:

Approve Resolution No. 1568 declaring the intent of the Council to adopt legislation to authorize a sales and use tax for affordable housing and supportive services.

REGULAR BUSINESS

AB 5617: 2019 Comprehensive Plan Amendments (1st Reading)

Recommended Action:

Set Ordinance 19C-17 for second reading and adoption on November 4, 2019 Consent Calendar.

6. AB 5619: Draft 2020 Legislative Priorities

Recommended Action:

Review the draft 2020 State Legislative Priorities and provide comments and direction to staff for final review and adoption at the November 4, 2019 City Council meeting.

7. AB 5586: Code Amendments Related to Business Licenses

Recommended Action:

Set Ordinance No. 19C-13, amending Chapter 5 MICC related to business licenses, for second reading and adoption on the November 4, 2019 Consent Calendar.

OTHER BUSINESS

- 8. Planning Schedule
- 9. Councilmember Absences & Reports

EXECUTIVE SESSION

To discuss with legal counsel pending or potential litigation pursuant to RCW 42.30.110(1)(i) for approximately 30 minutes. After the Executive Session, the City Council may reconvene in open session and action may be taken.

ADJOURNMENT



BUSINESS OF THE CITY COUNCIL CITY OF MERCER ISLAND

AB 5613 October 15, 2019 Study Session

AGENDA BILL INFORMATION

TITLE:	AB 5613: Aubrey Davis Park Master Plan Review	☑ Discussion Only☐ Action Needed:					
250011115125							
RECOMMENDED	Discuss revisions presented and provide staff direction	☐ Motion					
ACTION:	for a final version of the master plan.	☐ Ordinance					
		☐ Resolution					
DEPARTMENT OF	Parks and Recreation Ryan Daly, Interim Parks & Recreation Director						
COUNCIL LIAISON	n/a						
	1. Draft Aubrey Davis Park Master Plan (Available electronically only)						
EXHIBITS	2. ADMP SEPA checklist						
	3. Open House #3 Meeting Notes and Survey Analysis						
CITY COUNCIL PRIORITY	2. Prepare for Light Rail and Improve Mobility						
	AMOUNT OF EXPENDITURE \$ n/a						
	AMOUNT BUDGETED \$ n/a						
	ADDRODRIATION REQUIRED \$ n/a						

SUMMARY

The purpose of this agenda bill is to discuss the content of the draft Aubrey Davis Park Master Plan ("ADMP") (see Exhibit 1) and recommend revisions based on public input and additional analysis by the planning team. For purposes of this agenda bill, the "planning team" refers to staff from multiple City departments, members from the Washington State Department of Transportation ("WSDOT"), and the project consultant team HBB Landscape Architecture. Adjustments or modifications proposed by the City Council tonight will be incorporated into a revised draft ADMP that City Council will consider for adoption on November 19.

NOTE ON VERSIONING

The versions of the ADMP discussed in this agenda bill are as follows:

- **Preliminary draft ADMP**: the plan sheets submitted for SEPA Review and shown at Open House #3 on Monday, September 23.
- **Draft ADMP**: the current work product in this Agenda Bill. This contains the same essential content as the preliminary draft ADMP with all the contextual material included in a graphic format.
- Revised draft ADMP: the version of the plan to be included in the agenda bill for the November 19
 City Council meeting with revisions from City Council input.
- Adopted ADMP: Final version as adopted by City Council.

PRIOR COUNCIL REVIEW

- November 21, 2017: Discussed the scope and process of the ADMP (see <u>AB 5357</u>).
- October 23, 2018: Reviewed preliminary trail sections for the portion of the Mountains to Sound Trail
 affected by the King County North Mercer Sewer Interceptor Project (see <u>AB 5489</u>).
- January 15, 2019: Previewed the preliminary site analysis, draft planning goals, and a summary of community input, which involved the first Online Survey, prior to Open House #1 (see AB 5525).
- July 16, 2019: Provided staff direction on preferred alternatives to be included in the draft ADMP (See AB 5563).

PRELIMINARY DRAFT ADMP SUBMITTED FOR SEPA REVIEW

The preliminary draft ADMP was submitted with a SEPA Checklist (see Exhibit 2) to Mercer Island Community Planning and Development ("CPD") for SEPA Review. The SEPA review process identifies and analyzes environmental impacts of the proposed plan and is a state requirement for a master plan. The SEPA package was posted on September 9 and remained open for comment until October 9. Mercer Island CPD is expected to issue a determination shortly thereafter. The SEPA determination must be issued prior to City Council adoption of the ADMP.

The ADMP is considered a "non-project" action. Projects in the ADMP are proposed as concepts; limited details are known about specific projects. It is difficult to precisely calculate their impacts. The planning team has provided estimated figures of impacts where possible. Further project design and permitting will be necessary to move forward with projects once the ADMP is adopted.

Non-project SEPA review at this level typically happens simultaneously with ongoing public input and finalization of the ADMP. This review process allows for minor changes in the plan to occur (e.g. location of a bathroom) without impacting the SEPA determination. If changes to the ADMP are requested that will result in an additional environmental impact, the plan will be resubmitted and will require an additional 30-day review and comment period.

PRELIMINARY DRAFT ADMP PRESENTED AT OPEN HOUSE #3

ADMP Open House #3 was held on Monday, September 23 at the Mercer Island Community and Events Center and over 50 people attended. The planning team presented the preliminary draft ADMP in large poster format and team members engaged with attendees. Participants provided written comments, placed dots on preferred ("favorite") projects and answered a brief survey. The survey included specific questions on vegetation and trails (See Exhibit 3 for a sample survey card and summary of the input received). The planning team posted the same graphics online with a link to identical survey questions. The Let's Talk project page was also available for comment on the preliminary draft ADMP.

ADDITION OF ARTS/PLACEMAKING ELEMENT TO THE ADMP

Since April 2019, the Mercer Island Arts Council has worked to identify a new vision for using arts and culture to deepen community connections to Aubrey Davis Park and further enhance the park as a place where community members want to spend their time. City Council received a preliminary report from Arts Council Chair Erin Vivion regarding this work at the July 16 ADMP Study Session.

Subsequently, the Arts Council drafted a vision and four tenets to guide how art will be used to create and maintain a sense of place in Aubrey Davis Park. It was included in the preliminary draft ADMP:

Draft Vision: Create and strengthen community connections through arts and culture.

- Provide welcoming and inclusive spaces to express and experience creativity.
- Experience nature and art through all seasons.
- Cultivate an art-inspired environment.
- Celebrate our Island past, present, and future.

In addition, a graphic plan sheet was developed to provide examples of how this vision could be implemented. These are only suggestions of the types of projects that could be developed in the future. Further discussions with the community are needed and anticipated to define more in-depth locations and art opportunities as part of future phases.

Arts/Placemaking concepts received entirely positive feedback at the Open House #3. A total of 18 "favorite" dots were placed on that board, with "interactive art installations" leading second with six dots. As such, the addition of the arts vision, the tenets and the graphic plan sheet have been included in the draft ADMP.

RECOMMENDED REVISIONS TO THE DRAFT ADMP

The following sections include specific elements of the draft ADMP that have been revised and recommended for Council consideration as part of the draft plan.

Planting Character

The draft ADMP includes three plant palettes as options for park areas that are to be replanted: Northwest feel, Ornamental and Sensory. Public input was sought to help identify a preferred plant palette. Input received included the following:

- The natural character of the park remains a strong community value.
- Open House #3 input was varied regarding the three plant palettes presented. No particular palette was identified as a clear preferred option.

Staff recommends specifying the "Northwest feel" palette as primary for the park and that ornamental and sensory plant palettes can be incorporated into specific project designs (e.g. playground accent plantings) or in conjunction with arts/placemaking initiatives.

Water Conservation

The draft ADMP includes two recommended options for conserving water in passive use lawn areas (non-athletic fields): 1) letting grass "brown out" in late summer and 2) converting lawn to a meadow plant mix and watering infrequently. Input received included:

- Lower maintenance meadows: almost half of Open House #3 survey respondents (21) identified lower maintenance meadows as preferred. Some comments questioned whether this would work long-term.
- Brown out lawns: Thirteen (13) Open House #3 survey respondents preferred simply shutting off
 water and letting lawns go brown during the summer. However, some comments received did not
 favor this approach.

A third option is to continue watering existing lawn areas (current practice) at current service levels. Ten (10) Open House #3 survey respondents preferred to be maintained to the current levels. **Staff's recommendation is to include all strategies in the ADMP.** Operationally, a brown out lawn strategy is recommended to be implemented on a trial basis in one or two of the water conservation areas identified in the plan. This will

consist of turning off specific zones and/or sprinklers mid-summer. Following the trial, staff will evaluate results and solicit public input. This method will be implemented in 2020 following adoption of the plan.

The draft Plan also recommends the installation of lower maintenance meadows in one or two of the water conservation areas. Implementation of this recommendation will require capital funding. Water conservation trials will include temporary signage explaining the project and request public input regarding the results.

Trail Width (Revision of Label Only)

The draft ADMP has placeholders for two schematic trail cross sections which specify the width of the paved trail and the adjacent shoulders. The sketches used in earlier plan versions will be replaced by photographic representations in the revised version of the ADMP. The following input was incorporated into the draft Plan recommendation:

- Public opinion is split on preferred trail width of the Mountains to Sound Trail. Many comments in
 Open House #3 expressed support for a 14-foot trail width in anticipation of potential changes to
 AASHTO (American Association of State Highway Transportation Officials) standards. This balances
 input received at previous open houses in support of keeping the trail at its current width through the
 Lid Park.
- The trail east of Island Crest Way would be widened by one foot to a 12-foot width (where possible) as proposed in the King County Sewer project to incorporate WSDOT's recommended trail width standards. The trail through the Lid Park is currently 12 feet wide and would remain this width going forward. Early in the planning process, this trail section was incorrectly identified as 10 feet wide. A Parks and Recreation Department survey confirmed that the trail is 12 feet wide through the entire Lid Park, varying only by inches.
- In both cross sections, the plan calls for two-foot clear zones or shoulders to be constructed or reestablished. The area of the trail rebuilt by the King County Sewer project will include two-footwide crushed rock shoulders on both sides of the trail. These shoulders will be allowed to grow grass, moss, or groundcovers to create a transitional edge on the sides of the trail that is walkable, does not impact necessary sight lines, and is free of overhanging vegetation.
- The majority of the trail is a WSDOT facility. If it is ever rebuilt, the trail will need to adhere to WSDOT standards at the time of design. WSDOT retains final approval authority over any trail reconstruction on its property.

Staff recommends maintaining the current trail cross sections as presented in the preliminary draft ADMP. In addition, change the width label for the Lid Park from "existing width" to "12 feet" to be factually correct and consistent with the width on the eastern section of trail.

Trail Ballfield Conflict Zone

The area directly east of 72nd Avenue SE near the restroom was identified repeatedly as a congestion area for trail and ballfield users. The draft ADMP proposes two solutions: 1) a multimodal plaza and 2) a cycling bypass trail behind the restroom.

• The trail behind the restroom received overwhelming support. This new trail option would channel cyclists behind the restroom. Twenty-six (26) respondents voted in favor through the Open House #3 survey.

- The multimodal plaza received limited support. This option would separate trails but provide a mixing zone in a plaza near the restroom. Six (6) respondents favored this through the Open House #3 survey.
- It is important to note that a trail behind the restroom would displace the maintenance facility currently used for the park. The feasibility, cost, and operational impact of relocating that facility have not been evaluated. Loss of this facility would significantly impact operational efficiency.

Staff's recommendation is to keep both options in the final draft plan as further analysis of the two options, including updated costs, and impacts to park maintenance operations are needed.

Soft Surface Trails (No Revision)

Separating cyclists and pedestrians is a consistent request of the ADMP. Two sections of soft surface trail will tie together the proposed ADA access routes and create an accessible pedestrian through-route in the center of the Lid Park. These trails will provide an alternate ADA accessible walking route in high-speed sections of the trail and increase separation of walkers and cyclists. Input regarding these soft surface trails include:

- The pedestrian path to tennis courts (from the basketball courts) was supported by seventeen (17) Open House #3 survey respondents.
- The pedestrian path along the trail (from ballfield area to underneath 72nd) was strongly supported by twenty-five (25) Open House #3 survey respondents.
- Six (6) Open House #3 survey respondents chose "neither" as their preference.

Staff's recommendation is to retain the Soft Surface Trails in the ADMP.

New Restroom

The draft ADMP includes a restroom at the playground off West Mercer Way. It was sited in this location because utilities needs are more challenging to acquire near the Lid C field. Input regarding the new restroom includes:

- The new restroom location near West Mercer Way received support and no opposition at the Open
 House
- Some commenters prefer a restroom location at the Lid C soccer/lacrosse field across West Mercer Way.
- While more people use the Lid C area in general, water and sewer utilities are particularly challenging in this area. A restroom in the Lid C location may require pumping of sewage to connect with the sewer utility infrastructure in this area.

Staff recommends amending the ADMP to consider the feasibility of both locations in early design. Staff proposes that the final location of the restroom be developed concurrently or subsequent to a new West Mercer Way crosswalk between the field and the playground.

Dog Off-Leash Area

The draft ADMP includes a fenced off-leash area at "The Stacks" east of the tennis courts. Currently off-leash dogs run at "The Stacks" regularly. This activity in the vicinity of a multi-use trail presents a safety concern that needs to be addressed. Appropriate fencing along this area of the trail would help restrict dogs from wandering onto the trail and allow dogs who don't respond to the owners' voice control the opportunity to use this area of the Park while off leash. Input received regarding this project include several comments from

the Open House that were critical of a fenced off-leash area, while other dog owners have previously expressed a desire to have a fenced area for dogs.

As proposed, the recommendation is to retain this project in the final draft plan. This project would include extensive public input in early design phase.

COST ESTIMATING AND PRIORITIZATION

The draft ADMP includes cost estimates and prioritization (Exhibit 1). Planning level cost estimating at this conceptual stage requires many assumptions and robust contingency for unanticipated details. Working on a lidded structure and the requirement for WSDOT project review add potential costs. It is likely that construction costs may be reduced through the design process.

Criteria for prioritization of these projects essentially mirrors the criteria used in the City's Capital Improvement Program (CIP), reiterated here:

- (1) Highest Priority Projects that are **critical** to be done right away in order to maintain existing infrastructure. Postponing this project would require a higher level of effort and would be at an overall greater cost to the City in future years.
- (2) Second Level of Priority If funding is available, it is recommended that this project be done in the biennium. However, it is not critical and, if need be, could be postponed to a later year.
- (3) Third Level of Priority Projects for which there is strong support from the City Council or a group of citizens. However, the project is not critical to the maintenance of the City's infrastructure.

In the City's regular biennial budget process, projects in the ADMP will be considered by City Council alongside any other capital needs that the City's staff may identify for the available funding. Inclusion in the ADMP does not imply that a project will be funded.


In addition, the City expects to receive a Washington State Department of Commerce grant in 2019-2020 for Aubrey Davis Park trail safety and accessibility improvements. The ADMP will be used to propose the use of that funding as well as for the development of future CIP budgets. The allocation of those funds will be considered by City Council in conjunction with the budget adjustment needed to expend the grant.

LOOKING AHEAD - ADOPTION OF THE PLAN

With City Council's direction, staff will revise the preliminary draft ADMP. If revisions do not result in new impacts, no additional environmental reviews should be needed. The planning team will return on November 19 with a revised draft ADMP and a resolution for adoption. Meanwhile, the planning team will be in conversation with WSDOT Northwest Region about that agency's process for approval of the ADMP.

RECOMMENDATION

No formal action required. Receive report and provide direction to staff for final plan development.



City Council

Debbie Bertlin, Mayor Salim Nice, Deputy Mayor Lisa Anderl, Councilmember Bruce Bassett, Councilmember Wendy Weiker, Councilmember David Wisenteiner, Councilmember Benson Wong, Councilmember

City Staff

Sarah Bluvas, Arts and Culture Coordinator
Jessi Bon, Interim City Manager
Lauren Chomiak, Marketing and Community Relations Coordinator
Ryan Daly, Interim Parks & Recreation Director
Richard "Alex" Harvey, Parks Team Member
Brad Johnson, Parks Generalist
Jason Kintner, Public Works Director
Diane Mortenson, Community Engagement and Program Manager
Alaine Sommargren, Interim Parks Operations Manager
Kirsten Taylor, Senior Project Manager
Merrill Thomas-Schadt, Reservations and Customer Service Supervisor
Anne Tonella-Howe, Assistant City Engineer
Casey Troy, Parks Generalist
Paul West, Capital Projects & Planning Manager

Parks & Recreation Commission

Sara Berkenwald
Don Cohen
Lyn Gualtieri
Jodi McCarthy, Vice Chair
Amy Richter
Kirk Robinson
Rory Westberg, Chair

Mercer Island Arts Council

Anumeha
Amy Barnes, Vice Chair
Erik Gordon
Matt Lome
Damian Schwiethale
Xixi Shakes
Suzanne Skone
Gaylene Vaden
Erin Vivion



Consultant Team

Hough Beck & Baird, Inc. (HBB)
BERK Consulting
Toole Design
David Evans and Associates (DEA)





TABLE OF CONTENTS

140.00	4
Item	1

INTRODUCTION	6
BACKGROUND AND CONTEXT	8
EXISTING CONDITIONS Western Lid Park: W Mercer Way to 72nd Ave SE Eastern Lid Park: 72nd Ave SE to 74th Ave SE SE 24th Street Open Space Luther Burbank Lid East Corridor	12
PUBLIC OUTREACH & PROCESS SUMMARY Pop-up Events Summary Public Forums #1: Trails Public Forum #2: Active Recreation Public Forum #3: Passive Recreation Public Forum #4: Arts and Culture Open House #1 Open House #2 Open House #3	22
FINAL MASTER PLAN Overview Vegetation Management Trail Improvements Park Improvements Arts, Culture & Placemaking	34
PROJECT IMPLEMENTATION Project Priorities Cost Estimate	50

APPENDICES

А	р	penc	IIX A	4:	Land	Iscape	· Iy	pical	Areas	IV	Iap	ı
---	---	------	-------	----	------	--------	------	-------	-------	----	-----	---

Appendix B: Landscape Assessment

Appendix C: Arborist Notes

Appendix D: Recommended Plant List Appendix E: Soil Test Results & Locations

Appendix F: Bollard Study

Appendix G: Conflict Area Study Appendix H: Facilities Assessment

Appendix I: Arts & Culture Vision Document Appendix J: Arts & Culture Opportunities Appendix K: Community Outreach Events



INTRODUCTION

Aubrey Davis Park is a 2.8-mile long park along I-90 that is primarily owned by the Washington State Department of Transportation (WSDOT) and managed by the City of Mercer Island. The Park on the Lid, the Mountains to Sound Trail, the Boat Launch, and the Greta Hackett Outdoor Sculpture Gallery are all part of Aubrey Davis Park.

The purpose of the master plan is to establish a long-term vision for the amenities, trails, and open space areas in Aubrey Davis Park. The Master Plan was developed based on feedback received from public engagement events – from online surveys and public forums to open houses and discussions on the city's Let's Talk Mercer Island website.

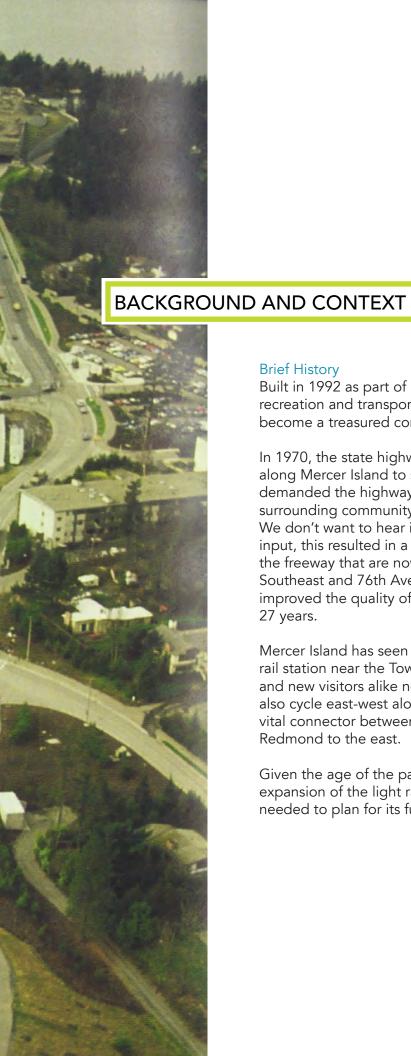
The Master Plan is divided into four main categories:

- Vegetation Management
- Trail Improvements
- Park Improvements
- Arts, Culture & Placemaking

Recommendations included for each category are conceptual only. Additional planning and design will be needed before any of the recommendations can be implemented. The final Master Plan will also serve as a platform to renegotiate the maintenance agreement with WSDOT.







Brief History

Built in 1992 as part of I-90, Aubrey Davis Park is a 90+ acre, 2.8-mile-long recreation and transportation facility on Mercer Island. Over time, it has become a treasured community asset.

In 1970, the state highway commission proposed the widening of I-90 along Mercer Island to sixteen lanes. Aubrey Davis, mayor at the time, demanded the highway design take into account the impact on the surrounding community, famously testifying, "We don't want to see it. We don't want to hear it. We don't want to smell it." Through community input, this resulted in a reduced eight-lane highway and concrete lids over the freeway that are now known as the Lid Park between 63rd Avenue Southeast and 76th Avenue Southeast. Today, it is a beloved park that has improved the quality of life for residents and visitors to Mercer Island for 27 years.

Mercer Island has seen significant growth since the early 1990's. A light rail station near the Town Center will open in 2023, bringing commuters and new visitors alike near the Park on the Lid. Commuters and residents also cycle east-west along I-90 through the Mountains to Sound Trail, a vital connector between Mercer Island, downtown Seattle, and Bellevue/ Redmond to the east.

Given the age of the park, changing park needs, increased use, and the expansion of the light rail, a conversation about the future of this park was needed to plan for its future and continued stewardship.





Item 1.

Other projects adjacent to the park that impact and overlap with Aubrey Davis Park have also served as catalysts for this master planning process. These include the King County Sewer Upg project, a new commuter parking project in the Town Center, and the integration of Sound Transit's Link light rail station.

King County's Waste Water Treatment Division (WTD) needs to replace sewer pipes that serve areas in North Mercer Island, the southwest portion of Bellevue near Enatai Beach, and the town of Beaux Arts Village. This pipeline carries wastewater from the North Mercer Island Pump Station to the Sweyolocken Pump Station in Bellevue, and the upgrade project directly impacts a portion of Mountains to Sound Trail from the Mercer Island Park and Ride all the way to the east end of the island. The trail through the project limits will be completely reconstructed to current WSDOT and King County standards as part of this project. Construction is anticipated to begin in 2020.

The Mercer Island Light Rail Station is located in the center of I-90 near the Mercer Island Park-and-Ride and the Town Center. Riders enter at either 77th Avenue Southeast or 80th Avenue Southeast. People walking or cycling also access the station from the nearby Mountains to Sound Trail. It is scheduled to begin operation in 2023.

To accommodate this growth, new commuter parking is proposed near Aubrey Davis Park in the Town Center. This will be located at the corner of SE 27th ST and 80th Ave SE and is part of a mixed use project through a public/private partnership with the developer.


The City of Mercer Island also needs to renegotiate the existing landscape maintenance agreement with WSDOT. While most of the park remains within WSDOT right-of-way, the park is maintained by City of Mercer Island maintenance staff based on agreements between the City of Mercer Island and WSDOT in 1987 and 1989. The maintenance agreement is very general, focused on basic upkeep, and does not allow for the required level of soil improvement and periodic capital reinvestment needed for a healthy, growing landscape. Over the years, the required level of maintenance has grown significantly and care under the current maintenance agreement is no longer sufficient.













Landscape

In interior park areas, the landscape character is predominantly open lawn with deciduous trees interspersed throughout the open space. Soils here are compacted, sandy, and have low organic matter and nitrogen levels. Many trees exhibit signs of dieback and shallow root systems. This is likely indicative of soil limitations across all the lidded park areas. Off the lid along the trail corridor, the landscape is mostly ornamental shrubs and groundcover with deciduous trees. Some planted areas show signs of chronic water stress. Much of the vegetation has become overgrown, reducing potential sightlines along the corridor. The north boundary of the lid contains stands predominantly of conifer trees. These exhibit crowding, stagnant growth, and attrition.

Opportunities exist for creating a more robust and resilient landscape, improving sightlines, and reducing the cost of long-term maintenance. Areas between the trail, parking, and active areas of the site can be managed to improve sight distances and visibility into the park.

Trails

The Mountains to Sound Trail (also known as the I-90 regional trail) runs along the edge of the open space within the park. Cyclists, pedestrians, playground users, and athletic field users all share same space, with little to no separation of uses. This has created significant concerns from the community regarding potential conflicts and the safety of all users in these areas of the park. The topography in this area often results in higher bicycle speeds as well, and some areas have limited sight distances due to the trail alignment and/or vegetation along the edges of the trail. The trail grade does not meet standards outlined in the Americans with Disabilities Act (ADA) between the playground and the tennis court area, or in segments of the trail as it continues down to the softball/baseball fields. There is also no ADA access from the parking lot by the soccer fields to West Mercer Way.

Recreation Programming

This is a heavily used section of the park for sports and recreation. Heaviest use is concentrated around the area near the sports fields. The soccer/lacrosse field west of West Mercer Way is used to the point of requiring frequent maintenance and occasional closure of the field to

restore the lawn during the growing season. At all fields, there is not enough parking to support the volume of users, particularly during sporting events. Dog owners often use the athletic fields to exercise their dogs offleash. This can result in dog waste on the fields and occasional holes in the grass surface, including areas of the fields that have a higher intensity of play.

While the fields themselves are accessible from adjacent parking lots, the playground, informal lawn and basketball courts are not ADA-accessible from any of the existing parking areas. The playground, one of two in the park, is also not ADA-accessible and is mainly suitable for younger children. The basketball court area is cracking, not well used, and in general feels like a less desirable place to be in.


In the upper area of the park, the tennis courts are used often, though comments received throughout the public outreach process indicate that all of the courts are seldom used at the same time. Apart from the courts, the open areas around the stacks are used by occasional walkers and off-leash dogs. While there are picnic tables and barbeque areas around the stacks, they don't appear to be used very often. The open space behind the tennis courts is not very visible from the trail and is seldom used. The tennis court surfacing is cracked and in need of repair, and this entire area is not ADA-accessible from the nearby parking due to the topography in this area.

There is opportunity to organize space and programming to improve athletic uses, activate unused areas, and increase the range of activities within the park to appeal to a variety of ages and interests. In particular, the basketball courts, area on the roof of the maintenance facility, and open space around the stacks and tennis courts are opportunities for potential improvements including accessibility, especially as these facilities need to be improved or replaced over time.

Arts and Culture

Public art in this portion of the park consists of *Playful Pup*, a sculpture near the playground along West Mercer Way, and *Darwin's Dream*, a mural to the south of where the I-90 off-ramp meets West Mercer Way.

Opportunities for arts and cultural elements could include wayfinding, interpretive elements for the history of the park or I-90 construction, and opportunities to support placemaking in the park.







Landscape

The landscape in this portion of the Lid Park is predominantly lawn and shrub/groundcover areas, with a greater number of large trees. Along the trail, this becomes a forested condition as it continues off the lid to the east. Ivy is common here and some trees along the trail are dead or dying.



As in the previous section, improving maintenance and vegetation management can enhance sightlines and visibility into open spaces, especially along the trail and at the entrances into the open space areas. The greater number of trees and shade provides opportunities to enhance passive experiences. In addition, planted tiers on the easternmost edge of the lidded park can be improved to promote longevity, reduce access, and reduce sound from I-90. The areas along the portal edges here, especially on the east side of the lid, will need significant vegetation management and replacement to maintain a healthy landscape condition into the future.

Trails

This portion of the trail contains one of the biggest conflict areas within the entire park corridor, specifically where the trail crosses from the south to the north side between the ballfield and restroom. The trail as it descends along N Mercer Way is also steep with poor visibility, and a major trail intersection occurs at the bottom of the hill and on a curve with limited sight distances. Park users all share the same space on the trail through this part of the park as well.





Opportunities to adjust the alignment and amount of separation between pedestrian and bicycle users in this part of the park would improve safety, wayfinding, traffic-calming, and access to all areas of the park. There are also opportunities to highlight the connection to the Town Center along the south side of the fields.

Recreation Programming

This section of the park contains heavily used ballfields, an open-use lawn area, a playground, and a picnic shelter. The ballfields are generally in good condition, though are sometimes used as an off-leash dog area leaving dog waste and occasional holes within the fields. Backstops don't always contain foul balls and these can affect spectators and trail users.

East of the field, the shelter in particular is well used and is the only one in the entire park corridor. Similar to the previous section, the playground is well-used, but primarily for younger kids and is not ADA-accessible. The playground, picnic shelter, and restroom are along accessible walkways from the parking area, but it is a significant walk for anyone with impaired mobility and without any rest areas (i.e. seating) in between.

Recreation opportunities here are centered on the open lawn to the east of the playground and improving functionality and maintenance of the existing uses. The open lawn area to the east can offer a variety of passive, unstructured activities, better access through the lidded area from the Town Center, or potentially new uses.

Arts and Culture

There are two art pieces in this area near the picnic shelter: *The Yearling* and *Hope*. Both are sculptural installations in close proximity to each other. Opportunities exist to integrate art into interpretive or educational elements, support placemaking, and improving wayfinding.









SE 24TH STREET OPEN SPACE

Landscape

The landscape here is an open lawn condition with trees in the open space area and adjacent to the trail. Along the I-90 frontage, the landscape is a mix of shrubs, evergreens, and some English ivy. Many of the trees here are dying or nearing the end of their lifespan, especially the evergreen trees.

There is opportunity to use planting to create space or more interactive experiences in both the open space and along the trail as it moves towards the lidded park, acting as a type of gateway into the lidded park area from the Town Center. Improved visibility between the park and the Town Center would also help this space feel more welcoming and improve wayfinding across the corridor.

Trails

The trail in this location is generally quieter and used more by pedestrians and casual cyclists. Surrounded by trees, it is a more passive experience with less intensity of recreational users overall. All users still use the same trail space creating occasional conflicts, especially if larger groups try to move through this area.

Opportunities exist to strengthen the connection between the lidded park and Town Center, as well as disperse trail activity and attract new interest in Town Center businesses and events. There are also opportunities to better connect the trail to the future light rail station areas.

Recreation Programming

The open space and trail connections are more passive, with no formal recreation facilities. This space is a great opportunity to create places for gathering or passive recreation due to its location between the lidded park and Town Center.

Arts and Culture

While there are no current art installations, this presents a highly visible area near the Town Center, adjacent to the Greta Hackett Outdoor Sculpture Gallery and future light rail station.













Landscape

The Luther Burbank Lid includes the lidded park area and the open space near Island Crest Way. Within the open space near Island Crest Way, the landscape is an open lawn surrounded by deciduous trees. A mix of shrubs, deciduous, and evergreen trees are planted in wide beds along the edges of the Luther Burbank Lid. The center of the lid itself is an open lawn surrounded by trees, with a steeply graded forest along the southern edge. The condition of the landscape is generally similar to other areas in the park.

This area presents an opportunity for new planting to create a more engaging or interactive space, integrate playful elements into the landscape, or an enhanced sense of respite from the city, especially with its close proximity to the Town Center.

Trails

The Luther Burbank Lid can currently be accessed by the Mountains to Sound Trail to the north via a ramp, and from Island Crest Way to the west. There is currently no way to formally enter the open space from SE 28th Street, with steep grades posing a challenge to creating any ADA-accessible entry, or from the Ravine Trail to the east.

Improved pedestrian connections to Town Center can increase usage of this area. A connecting trail to Luther Burbank Park is already part of the Luther Burbank Park Master Plan (2006) and has been approved by WSDOT with future construction anticipated. Exploring connections to SE 28th Street and improvements to the Ravine Trail could connect surrounding neighborhoods to the lid, Luther Burbank Park, and Town Center itself.

Recreation Programming

Despite its proximity to the Town Center, the Luther Burbank Lid is relatively unknown based on feedback received during the public outreach process. Lack of visibility, wayfinding, and a clear reason to visit are the primary reasons that were heard in surveys and Open Houses. There is also no way to formally enter from the neighborhoods to the south. Opportunities for passive recreation could be considered to enhance its presence within the overall park corridor.

Arts and Culture

This area features a sculptural installation of an eagle titled *Mercy* within the lid. Opportunities for artful connections to nature and to Luther Burbank could provide increased wayfinding and more engaging and unique experiences within the lid.



Landscape

The east corridor of Mercer Island along I-90 is a mix of forest, open lawn, and drought tolerant shrubs. Many of these are dying despite species hardiness, either due to age or to the site conditions they were planted in. Tree roots also heave the pavement in many areas along the trail, increasing maintenance and safety concerns.

There are opportunities to increase species diversity and habitat while keeping maintenance low. There are also opportunities to enhance the overall experience along this trail through vegetation management and a more adaptable plant palette.



Trails

The trail in this location is direct and heavily used by both regional commuters and local residents. In some areas, it is directly against a wall, while other areas are more open and natural on either side of the trail. Nearing the boat launch, there is no continuous pedestrian sidewalk connection to the water. Topography through this area is significant and the trail does not meet ADA accessibility standards in some areas. There are very few opportunities to sit or rest along this segment of the trail. Vegetation has begun to encroach into the trail corridor and is limiting sight distances in some areas.

Improving connections and the overall feel of the trail in this area can enhance safety and the overall user experience. As restoration occurs, managing vegetation where it encroaches on the trail can improve sightlines and maintain clear zones on either side of the trail, as well as protect the trail from future root incursions.



Recreation Programming

There are few areas for programmed activities in this area of the park. Residents have little to no places to take their kids to play. The Lake Washington shoreline to the east is well-used for its boat launch and for parking during major water-related events, but is less used by pedestrians and families due to lack of gathering spaces and sidewalk connections.

There are open spaces to the north and south of I-90 where it intersects 100th Ave SE that could provide some passive recreation opportunities and enhance wayfinding at the east end of the park.

Arts and Culture

There is a single art installation at the boat launch along the water titled *Gift of Reflection*.

As an entry point for visitors driving west to Mercer Island, this area presents opportunities for public art to create a gateway experience to the park or the adjacent neighborhood. Art or cultural references can also enhance wayfinding and the overall experience along the waterfront.







PUBLIC OUTREACH

As public input is key to the design process, the city has engaged the public throughout the course of the The following is a summary of the public outread Item 1.

1 POP-UP EVENTS

AUGUST/SEPTEMBER 2018



2 PUBLIC FORUMS

SEPTEMBER 25TH, 2018



OCTOBER 25TH, 2018



NOVEMBER 8TH, 2018



NOVEMBER 29TH, 2018



3 OPEN HOUSE #1

FEBRUARY 28TH, 2019



4 OPEN HOUSE #2

APRIL 23RD, 2019



5 OPEN HOUSE #3

SEPTEMBER 23RD, 2019











Initial public outreach began with pop-up surveys to assess preferred activities, amenities, and guiding principles for the master plan. These were conducted by the city and took place in the summer of 2018. Let's Talk Mercer Island, an online community forum, was also used to gather comments and feedback throughout the entire process.



43% PREFER PASSIVE ACTIVITIES

57% PREFER ACTIVE ACTIVITIES

276 95%
PARTICIPANTS LIVE ON THE ISLAND

Top **activities** that interest participants:

- 1. Walking or biking on the trail
- 2. Enjoying the landscape and scenery
- 3. Walking their dog
- 4. Playing sports
- 5. Enjoying public art

Top **guiding principles** for the master planning process:

- Reduce conflicts between trail users and other pedestrians
- 2. Improve environmental sustainability
- 3. Improve habitat/ecological systems
- 4. Improve existing amenities
- 5. Improve sightlines and visibility along trails and open space

Top **amenities** to be improved or added:

- 1. Trails/Loop paths
- 2. Waterfront Access
- 3. Landscape (plantings, trees, etc.)
- 4. Picnic Tables & Shelters
- 5. Open Lawn
- 6. Playgrounds
- 7. Public Art
- 8. Community Gardens
- 9. Spray Parks
- 10. Multi-Use Sport Courts

What do you like? What do you want to see? Welcome to the City of Mercer Island Aubrey Davis Park Master Plan process! This process will include the currently improved Aubrey Davis Park Master Plan process! This process will include the currently improved Aubrey Davis Park on the 1-90 Ltd, the 1-90 / Mountains to Sound Trail, the boast launch and wasterform under 1-90 at both ends of the Island, and the landscapes along the 1-90 confider throughout the island. To begin, it's important to note that master plans are about expressing a long-term vision. Features shown in master plans illustrate how they'd be coordinated and lad out over the landscape, but it's understood that the plan is mainly a guide for future implementation, with more detailed design and fundrausing to follow at a later date. For that reason, it's critical these master plans reflect the programming and character trails the community thinks the pask should include. The master planning process is just beginning and we'd like to hear your ideas how, to improve the parks, trails, and open space areas around 1-90 on Mercer Island. 1. OPTIONAL: Please give us the best way to contact.

LET'S TALK

"Let's add more places in the park that encourage people to gather for reasons beyond sports. Being sheltered from the rain while gathering is helpful, though not required."

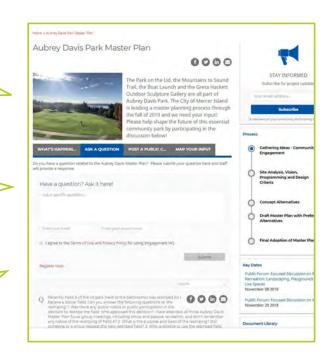
—Jonathan Shakes

The trail should be widened wherever possible. A 14-foot trail is much more user-friendly than is the current width. It can accommodate all users if it is widened."


-Mclausen

"Many trees have died between Sunset Highway sculpture park and the freeway... Will there be replacement trees to combat noise and air pollution as envisioned by Aubrey Davis?"

-dennyhenkel



Four public forums were conducted in the fall of 2018 to gather targeted community feedback on four specific topics: trails, sports and boating, landscape and open space, and arts and culture. Stakeholders were invited to comment on graphics prepared by the design team to gather general feedback and identify initial opportunity areas for proposed improvements.






September 25th, 2018

HIGH-LEVEL COMMENTS

- 14' wide trail with 2' wide shoulders preferred
- Separated 6' crushed surface trail where space allows
- Different trail experiences and types for trail users
- Include bypass route with connections
- Improve all trail intersections and conflict zones



Sports and Boating October 25th, 2018

October 25th, 2016

HIGH-LEVEL COMMENTS

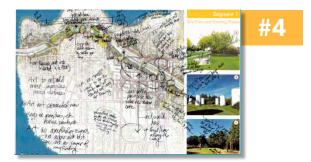
- Improve safety between active & passive users at recreation areas
- Increase parking capacity to support uses (Areas A & B)
- Area C preferred for synthetic turf & lighting improvements
- Improve signage & wayfinding to water access areas
- Create a sense of place for west water access (e.g. dog park, familyoriented activities)



Landscape and Open Space November 8th, 2018

HIGH-LEVEL COMMENTS

- Maintain the overall character of existing landscape
- Consider more native & ecologically appropriate plants
- Remove ivy and other invasives
- Manage vegetation where overgrown or blocking views
- Connect Luther Burbank mini-Lid to adjacent areas
- Connect Town Center towards east of I-90
- Balance of programmed and unprogrammed space



Arts and Culture November 29th, 2018

HIGH-LEVEL COMMENTS

- Greater variety in types of art, especially interactive art
- Greater enjoyment for all ages
- Improved connection between art installations
- Stronger integration with surrounding context
- Respect natural environment for locations of art

Open House #1 was focused on visioning and identifying uses and activities the surrounding community would like to improve at the park. 51 participants attended the in-person open house, located at the Mercer Island Community & Event Center.

Opportunity areas identified for future improvements were presented to the public to validate locations and gather more specific feedback. Open house participants were asked to place sticker dots on boards to provide location-specific input on where they would like different types of activities to take place. Participants also had the opportunity to leave comments and suggestions.

A discussion on trail improvements was focused on exploring potential trail cross sections and understanding the diversity of trail users within the community. Five trail cross sections were presented to illustrate possible typical conditions, including a shared-use trail and a more separated approach.



Improvements & Modifications



Separating bicyclists and pedestrians was the most commonly desired improvement among respondents in the Lidded Park and Town Center sections of the trail. Suggested improvements included everything from pavement markings (surface striping) to physical barriers. Some respondents did not indicate which type of separation would be best, but noted it was important.

Park Programming & Activities

Most Important Design Goal, Ranked

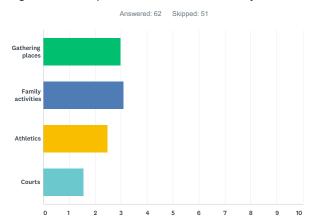
- 53% preferred to retain the natural character of the park
- 30% preferred providing for a variety of uses/activities
- 26% preferred allowing for a variety of trail experiences



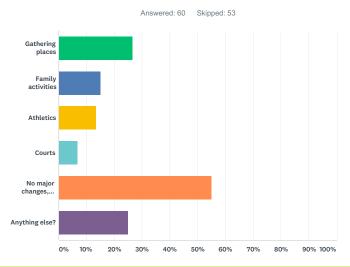
Survey Overview

The first Mercer Island Aubrey Davis Park Survey was designed to complement the first open house and capture feedback on the needed improvements and the long term vision and goals for Aubrey Davis Park. The survey was open from February 28, 2019, to March 15, 2019. See Appendix K for full survey analysis report.

Q12 Thinking about the images above, please rank the following activities in terms of importance, with 1 being the most important to include and 4 being the least important to include in Aubrey Davis Park.



Q14 What recreation programs or activities would you like to see in this part of the Park (see map above)?



Trails feedback through the Lid Park:

- The most commonly reported improvement in this section of the trail is separating bicyclists and
 pedestrians. Suggested improvements included everything from pavement markings (surface striping) to
 physical barriers. Some respondents did not indicate which type of separation would be best, but noted
 it was important.
- The second most commonly noted improvement is increasing the use of traffic calming measures to slow cyclists in this area. Several ways were indicated, including: roundabouts, narrower trails, and speed bumps.
- There was also an indication that signage could be improved on this part of the trail. Proposed
 improvements included signs that establish user norms, signs indicating "slow" areas, and signs
 indicating the trail as a cross-island trail.

At Open House #2, two design alternatives were presented for park improvements. 57 participants signed in to the in-person open house, located at the Mercer Island Community & Event Center.

Both alternatives were developed to address aging infrastructure, lack of ADA accessibility and declining landscape. Designs were based on feedback received from previous public engagement events, including online surveys, public forums and Open House #1.

The trail improvements presented were focused on traffic calming and wayfinding and explored trail bypass options with two proposed alternatives: one along the north side of the park and the other along the south side connecting into Town Center.



Common Themes

The most common theme within the responses was to do nothing, and that outside of some safety improvements or better signage, the park functions well as it currently exists.

Limiting the amount of new pavement and hardscaping was a common response, as was keeping cost in mind.





Survey Overview

The second Mercer Island Aubrey Davis Park Survey was designed to complement the second open house and, similar to the open house, solicit feedback on the preliminary design options presented for Aubrey Davis Park. The survey was open from April 23, 2019, to June 7, 2019. It is important to note that this is not a statistically valid survey.

The survey was presented as a graphic narrative, using the ESRI StoryMap platform with integrated design concepts and survey questions throughout the narrative. It was intended to be a more immersive survey, closer to the experience of attending an open house versus taking an online survey. The general structure showed the respondent a set of design concepts for a particular area of the park, then asked for feedback on those specific design concepts for that area. It was designed to take 15-20 minutes to complete, although that time varied due to the high amount of open-ended questions. See Appendix K for full survey analysis report.

There were eight sections of survey:

- 1. Corridor Improvements
- 2. North and South Trail Options
- 3. East End Option
- 4. Luther Burbank Lid Option
- 5. Park on the Lid West Mercer Way to 72nd Avenue SE
- 6. Park on the Lid 72nd Avenue SE to 74th Avenue SE
- 7. Park on the Lid SE 24th Street Open Space

While the survey was implemented to avoid people taking the survey multiple times based on the web settings used, it is possible that an internet-savvy user could have taken the survey multiple times in order to emphasize their opinion on the planning process.

The Corridor Improvements and North and South Trail Options sections had the highest response rate, with the middle and end sections having a lower response rate overall. Additionally, the open-ended questions had far lower participation than questions in which the user gave a number rating or selected from a multiple-choice list.

Overall, the most common theme within the responses was to do nothing, and that outside of some safety improvements or better signage, the park functions well as it currently exists. Another theme was limiting the amount of new pavement and hardscaping.

The contingent of respondents speaking against any investment into the design options shown, and master planning process in general, was quite vocal and descriptive in the ways they felt this process was not a good use of money. Conversely, other users supported the long-term makeover of the park, and favorably viewed the design options shown

The overall opinions expressed in the survey are highly varied, and in instances where specific design options were provided, favorability was often split such that no clear option was preferred, except in the instances where "do nothing" or "neither" was an option.

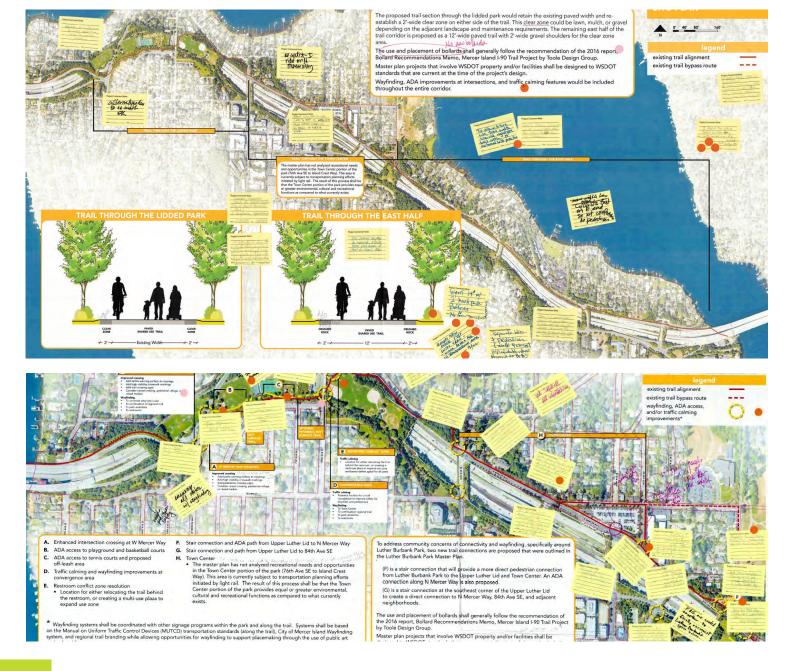
Sample open-ended responses

- Keep the playground where it is but make it more interesting and active. Places to hide and climb. Less pre-fab boring play structures.
- Saving money by keeping the tennis courts in their current spot, and adding an activity zone is a good balance. Adding many picnic tables in this area will not get as much use for the money.
- The tennis courts are very accessible now, but other activities should be added to the area.
- This area is fine as it is. There is plenty of parking and the picnic tables and open grass areas do not need to be changed.
- FISCALLY IRRESPONSIBLE. COURTS ARE PERFECT. PLEASE STOP ADDING PAVEMENT TO OUR PARKS.
- Increased accessibility to facilities will encourage more off island users.

51 participants attended the third in-person open house, located at the Mercer Island Community & Event Center. The third open house was focused on presenting conceptual recommendations in four main categories:

- Vegetation Management
- Trail Improvements
- Amenity Improvements
- Arts & Placemaking

Each of these categories had several smaller improvements proposed through the western portion of the park through Town Center and from Luther Burbank Lid to the east end of the park. While the proposed improvements shown were conceptual, input was sought on prioritization and on specific questions regarding vegetation management, the trail conflict area by existing restroom, and soft surface trails. Each open house participant received a comment card with three questions and three dots to indicate which proposed improvements they preferred.



Survey Overview

The third survey was designed to complement the third open house and capture feedback on the proposed improvements presented for Aubrey Davis Park. The survey was open from September 23-30, 2019. See Appendix K for full survey analysis report.

On the three questions asked:

- The Trail Behind the Restroom option was preferred for the ballfield conflict zone by the existing restroom building;
- Soft Surface Trail option 2 with the pedestrian path along existing trail was preferred;
- The Low Maintenance Meadow option was preferred as the approach for water conservation.

Comment Cards

Responses Received: 41

Question 1: Ballfield Conflict Zone preferred approach

- Option 1 (Multimodal Plaza): 6 votes
- Option 2 (Trail behind restroom): 26 votes
- Neither: 5 votes

Question 2: Soft Surface Trail Alignment

- Option 1 (Pedestrian path to tennis courts): 17 votes
- Option 2 (Pedestrian Path along trail): 25 votes
- Neither: 6 votes

Question 3: Water Conservation preferred approach

- Option 1 (Brown out open areas): 13 votes
- Option 2 (Lower Maintenance Meadows): 21 votes
- Option 3 (Keep existing lawn): 10 votes

Sample Comments:

- Multi-modal plaza "with bike-calming"
- "Separate areas to help with congestion," and "safer to separate users. Walk vs. ride." for trail behind restroom
- "ADA soft surface" for path to tennis courts
- "Switchbacks encourage shortcuts" re: pedestrian path to tennis courts
- Meadow "but not near Island Crest Way"
- Meadow is "attractive with native vegetation and no on-going water needed"
- "Mix [of meadow and lawn] keep areas green"
- Lawn "at Island Crest Way"





Overview

The purpose of the master plan is to establish a long-term vision for the amenities, trails, and open space areas in Aubrey Davis Park. The Master Plan was developed based on feedback received from previous public engagement events – from online surveys and public forums to open houses and discussions on the city's Let's Talk Mercer Island website. The Master Plan is divided into four main categories, listed below.

Recommendations included for each category are conceptual only. Additional planning, design, and public involvement will be needed before any of the recommendations can be implemented. The final Master Plan, once adopted, will also serve as a platform to renegotiate the maintenance agreement with WSDOT.

The recommendations are divided into the following four categories:

- Trail Improvements
- Park Improvements
- Vegetation Management
- Arts & Placemaking

Master plan projects that involve WSDOT property and/or facilities will be designed to WSDOT standards that are current at the time of the project's design. New or renovated facilities will also be designed using current best practices for Crime Prevention Through Environmental Design (CPTED).

The area through the Town Center was not part of this Master Plan for trail improvements or park amenity improvements since this area is currently subject to transportation planning efforts initiated by light rail. The result of this separate process will be that the Town Center portion of the park provides equal or greater environmental, cultural, and recreational functions as compared to what currently exists.

Vegetation Management

The Master Plan identifies the different types of vegetation that exist along the corridor and recommends improvements to maintain the park's natural character into the future. Given the diverse environment across the corridor, there are three general vegetation management strategies recommended for improving landscape and open space areas across the park. The areas proposed where these techniques will be applied are shown in the plan on the following page.

Vegetation improvements conceptually described in this plan will need to be further developed and adapted to the specific conditions found in the different landscape areas shown. The performance of vegetation improvements will also be evaluated periodically and modified as needed to achieve the objectives of the plan. This approach recognizes that landscapes evolve over time and management techniques may need to be adapted due to changing conditions or new innovations available in the future.

The management strategies proposed include:

- The intensive soil amendment and replanting strategy is proposed for higher visibility areas where existing ivy has taken over much of the landscape and significant vegetation dieback is visible.
- The strategy to infill planting areas with new vegetation in existing soils is proposed for lower visibility areas where the existing vegetation is mostly intact. New vegetation would be selected based on the existing soil profile, microclimate, and lower water use.
- Non-active recreation lawns would be modified to include a reduced maintenance and water use strategy. There are three options proposed for these areas described below. None of these strategies would be applied to the actively used open lawn areas (formal or informal) within the Lid Park.

Pavement installed within the dripline of new or existing trees will be carefully evaluated for root barriers and/or suspended pavement systems to increase the compatibility and longevity of the landscape elements. Locations for radial trenching within tree driplines will also be further explored to increase the long-term health of existing trees.

Vegetation Management

Water currently accounts for almost one third of the park's total operating expenditures. In addition to the management strategies identified above, three alternatives were proposed for reducing water usage and cost throughout the park over time. This would only occur in lawn areas that aren't typically used for formal or informal play (frisbee, ballgames, picnicking, etc.). Lawn areas along the trail corridor, adjacent to roadways, or in between vegetated planting areas are examples of where you might apply one of these techniques.

Option 1: Brown out open lawn areas (non-athletic) in summer

Option 2: Install lower maintenance meadows

Option 3: Keep watering existing lawn areas



Option 1: Brown out open lawn areas (non-athletic) in summer

- Low cost, low water usage
- Low maintenance
- · Low habitat value



Option 2: Install lower maintenance meadows

- Medium cost, some initial water usage
- Moderate maintenance
- •High habitat value



Option 3 (Current practice): Keep watering existing lawn areas

- High cost, high water usage
- Higher maintenance, higher performance
- •Low habitat value

Landscape character of new plantings should reflect the existing natural context. The character types preferred at the open house were ornamental plantings, followed by sensory planting and planting with a northwest feel. In all scenarios, participants expressed the need for appropriate maintenance and budgetary considerations to be considered.

NORTHWEST FEEL







ORNAMENTAL





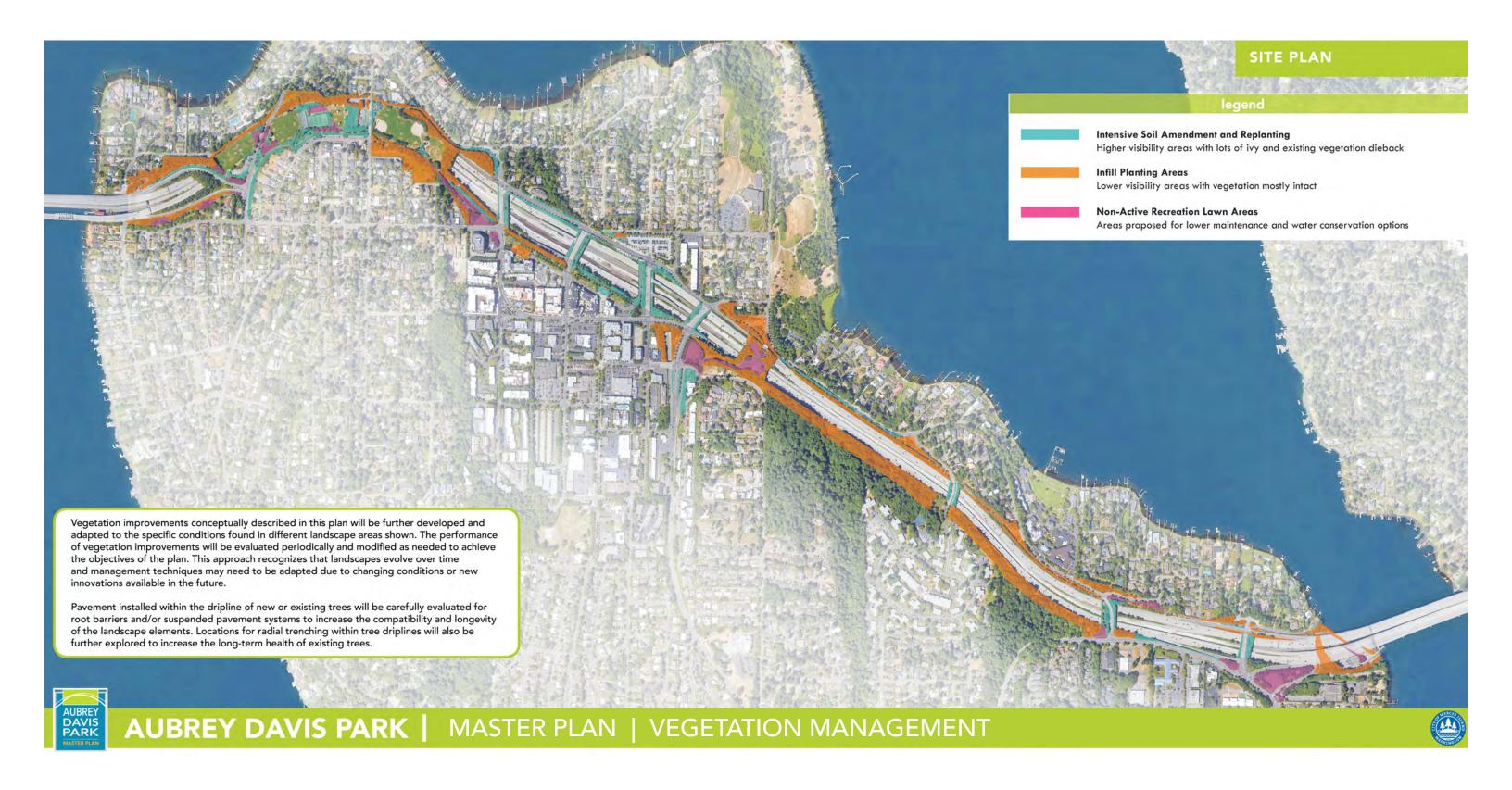


SENSORY









Itom 1

Trail Improvements

The trail through Aubrey Davis Park is part of the Mountains to Sound Trail and serves as an important multi-modal facility for a wide variety of users. Master Plan recommendations for the trail are primarily limited to re-establishing sight-lines and clear zones along the existing trail, renovation of the trail to the east of the Town Center in conjunction with the King County Sewer Upgrade project, improving safety for all trail users, and integrating wayfinding into the corridor. New trails are only proposed where existing amenities do not have ADA access.

Along the East Corridor, from Island Crest Way to the East Channel bridge abutment, the trail is being impacted by the King County Sewer Upgrade project and will be reconstructed through most of this area. Public opinion is split on trail width of the Mountain to Sound trail. Many comments in this Open House expressed support for a 14 foot trail width in keeping with new AASHTO standards. This balances input received at previous open houses for keeping the trail at its current width. The trail east of Island Crest Way would be widened by 1 foot to a 12 foot width as proposed in the King County Sewer project to incorporate WSDOT's recommended width. Although the intent is to maintain a 12' + 2' standard trail width in this area, there are many sections of the trail where this can't be built due to limited right-of-way width.

The trail through the Lid Park is currently 12 feet wide as confirmed by Parks survey and would remain this width going forward. In both cross sections, the plan calls for 2' clear zones or shoulders to be constructed or reestablished. These shoulders will be allowed to grow grass, moss or groundcovers to create a transitional edge on the sides of the trail that is walkable and free of overhanging vegetation. Beyond the King County Sewer project, no additional reconstruction of the trail is anticipated in the foreseeable future. It is unlikely that these specifications will be applicable to a specific project.

As this trail is a WSDOT facility, if it is ever rebuilt, it will need to adhere to WSDOT standards at the time it is designed. WSDOT retains final approval authority over any trail reconstruction.

Placeholder - Trail section through the East Corridor to be included in the revised Master Plan Placeholder - Trail section through the Lid Park to be included in the revised Master Plan One of the biggest conflict zones between park and trail users occurs is the area immediately adjacent to Feroglia Fields in the eastern Lid Park, near the existing restroom. Two design solutions were explored and presented in Open Houses #2 and #3: one creating a multi-modal plaza for traffic calming, and one relocating the regional trail around the back side of the restroom to allow a pedestrian-only trail between the restroom and the field.

In both the online survey and comments received from Open House #3, the option of a new trail to channel cyclists behind the restroom was the overwhelming favorite, with 41 votes over the multi-modal plaza (14 votes). However, the new trail behind the restroom would displace the Parks maintenance facility there, and the feasibility, cost and operational impact of relocating that facility have not been evaluated. As loss of this facility may greatly impact operational efficiency, further analysis of both options will be explored in the early design phase of the project.





Option 1: Multi-modal plaza

- Addition of plaza for traffic calming a 'mixing zone' that slows down all users and creates a greater sense of place
- •Separate pedestrian path as you enter and leave the 'mixing zone'
- · Bicycle and pedestrian circle at corner for traffic calming and to reduce direct conflicts





Option 2: Trail behind restroom

- Routes trail on east side of structural columns for bridge and through existing city maintenance area
- Relocates city maintenance near WSDOT maintenance area to the west or to another location entirely
- Keeps existing parking in place
- · Bicycle and pedestrian circle at corner for traffic calming and to reduce direct conflicts

There are also two places within the Lid Park where ADA access isn't provided between park amenities. One of these locations is from the basketball courts up to the tennis courts, and another a segment of the trail between 71st Avenue SE and the underpass of 72nd Avenue SE.

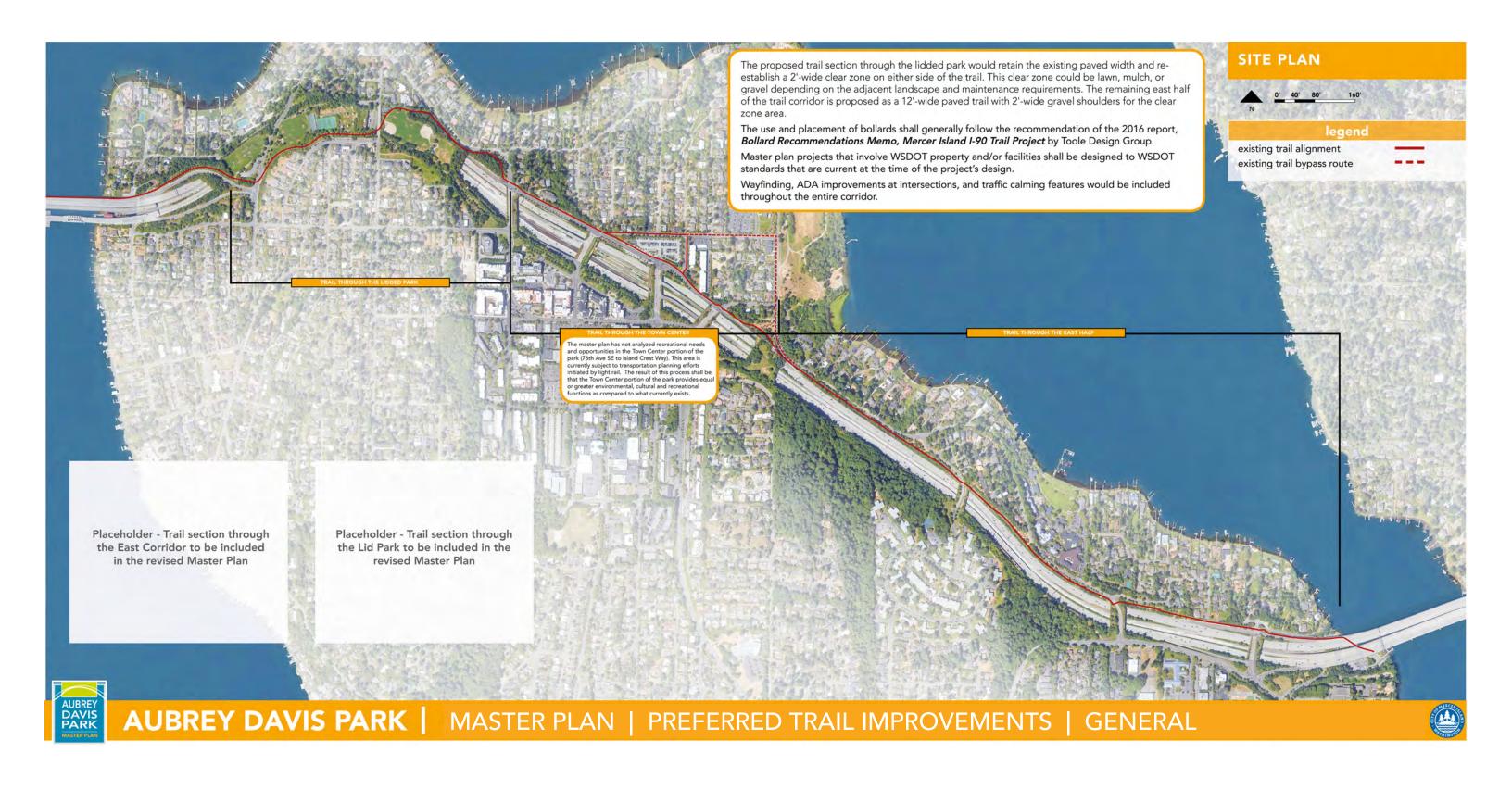
Two soft-surface, pedestrian-only trails that will be ADA accessible were proposed at Open House #3 (shown in yellow in the images below). These trails would provide an alternate walking route in high-speed sections of the trail, and would increase separation of walkers and cyclists. Public comments indicated a stronger preference for the pedestrian path along the trail, with 39 votes (46%). The pedestrian path to the tennis courts was also supported, with 29 votes (35%). 16 participants chose neither as their preference (19%). Given the responses, both options will be explored further in the early design phase for costs and feasibility.

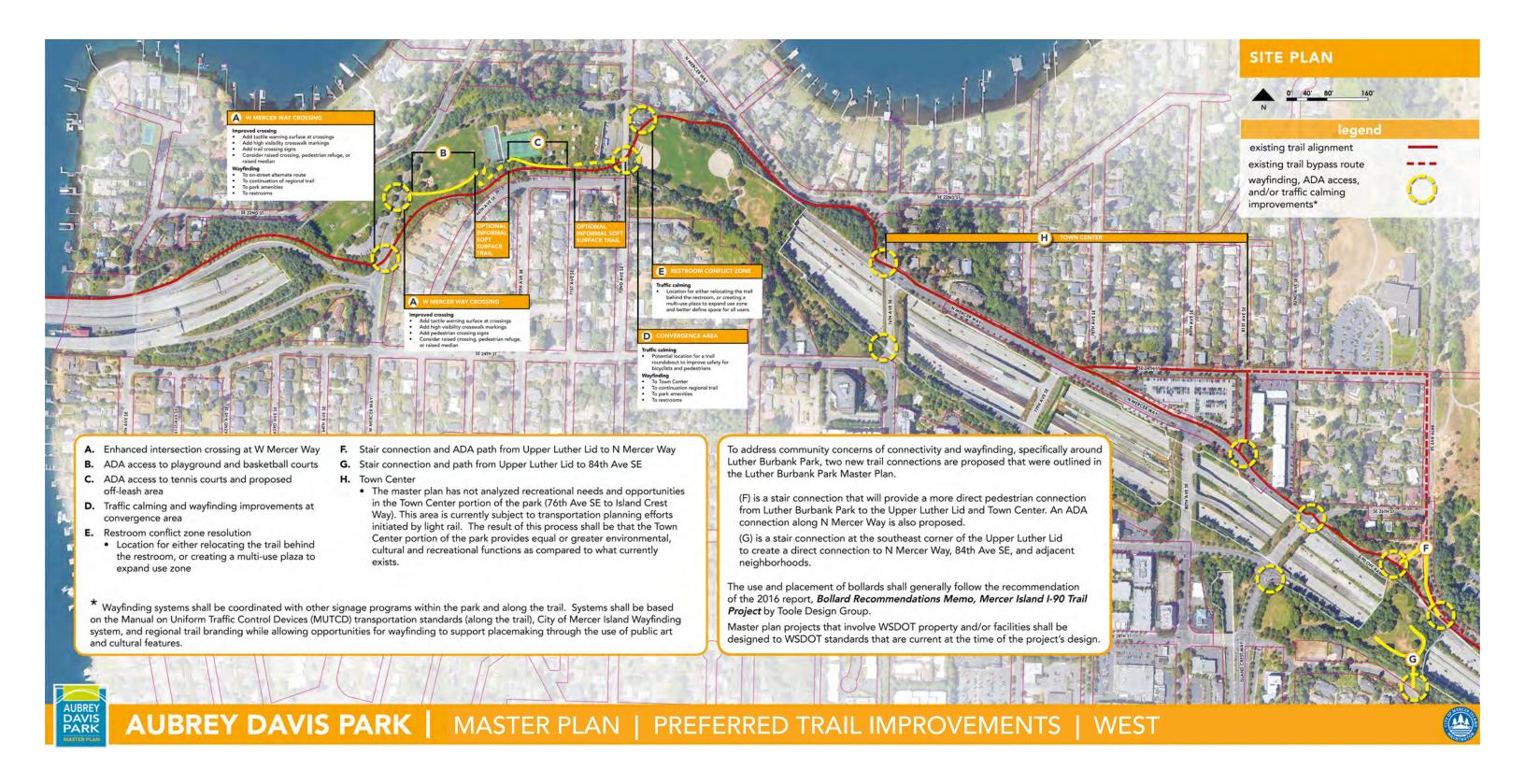


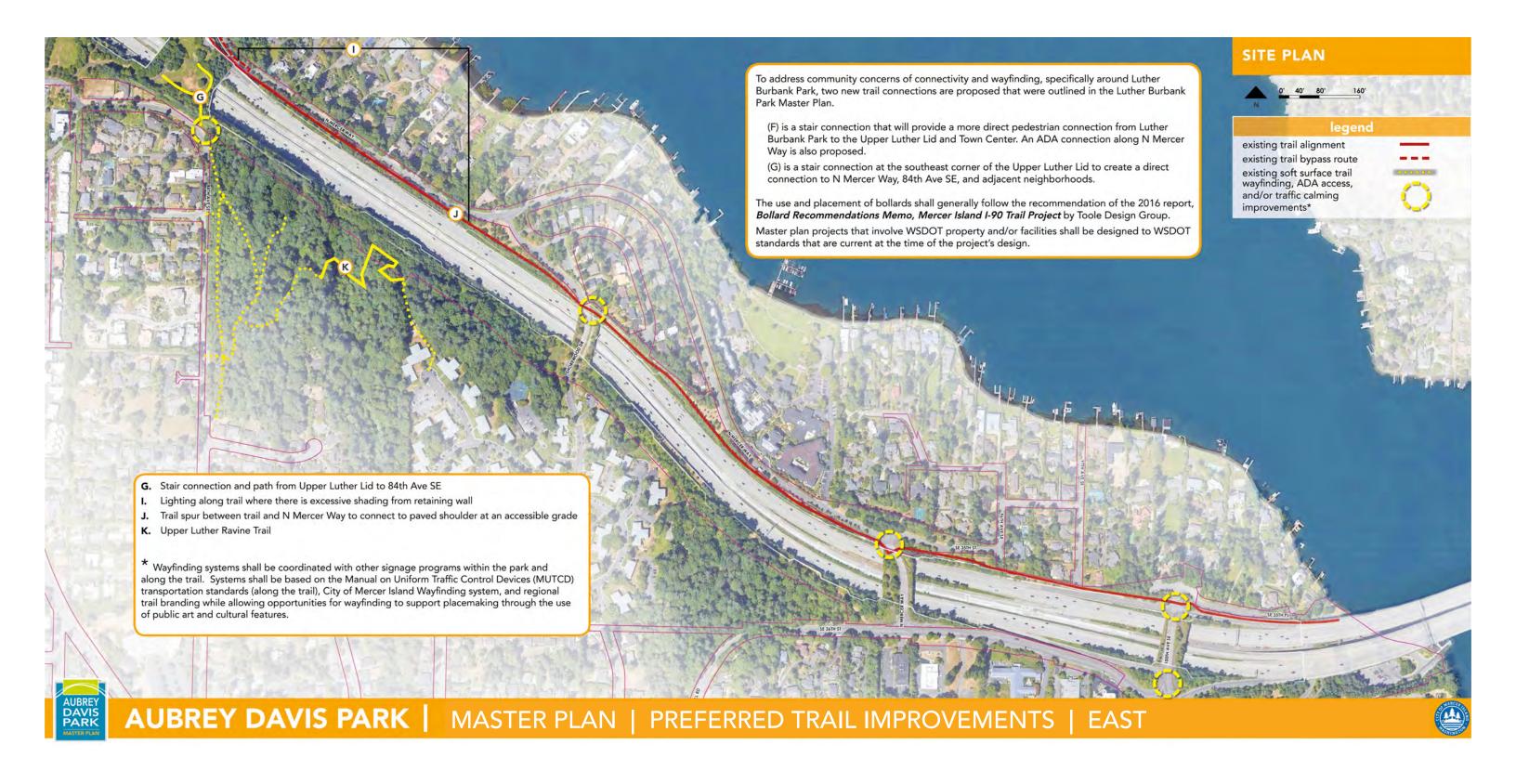
Pedestrian path to the tennis courts



Pedestrian path along the trail







Park Improvements

Amenities for the park are primarily focused on user safety and ADA access to existing park elements. An off-leash area and a second restroom are the only new uses proposed. The only other improvement to existing uses is proposed at the east end of the corridor to improve shoreline access to Lake Washington.





New Restroom

Two locations were considered for a new restroom between the soccer fields and the playground along West Mercer Way. The location by the playground is preferred with easier access to utility connections and more open space to help locate the restroom in relation to the existing lid structure below grade. Comments from Open House #3 supported this, with at least 4 participants indicating a desire for a restroom in this area. Additional analysis will be needed to determine feasibility and cost associated with any restroom in either location. The graphic to the left shows the approximate area proposed for the new restroom.

Dog Off-Leash Area

An off-leash area is proposed in the existing open space around the stacks, east of the tennis courts. Currently this area is an informal lawn and picnic area. Integrating an off-leash area or other new programming use would help activate the space, bringing in people to help make this area feel safer with "eyes on the park" and other crime prevention through environmental design (CPTED) principles.

There were several comments critical of an off-leash area here. Some dog owners have previously expressed a desire to have a fenced area for their dogs. As off-leash dogs run at "The Stacks" regularly, this activity in the vicinity of the trail presents a conflict that needs to be addressed. Fencing along the trail would help restrict dogs from wandering onto the trail. As such, a dog off-leash area with fencing will be further explored with extensive public input in the early design phase.

Shoreline Access Area

An improved shoreline access area on the east end is proposed near the boat launch. This will include shoreline restoration, water access, and potential seating improvements. All existing shoreline uses will remain. There has not been much community feedback for this area, with most comments related to improving pedestrian connections.





Arts, Culture, & Placemaking

The Mercer Island Arts Council has identified a new vision for using arts and culture to deepen community connections to the park and further enhance it as a place that community members want to spend their time. This process included its own public outreach process through the summer of 2019. Through site visits, community input, and board working sessions, the Arts Council drafted a vision and core tenets to guide how art could create and maintain a sense of place in Aubrey Davis Park.

Vision:

Create and strengthen community connections through arts and culture.

Core Tenets:

- Provide welcoming and inclusive spaces to express and experience creativity.
- Experience nature and art through all seasons.
- Cultivate an art-inspired environment.
- Celebrate our Island past, present, and future.

The graphic on page 50 provides examples of how the vision can be put into practice. Further discussions will be had with the community to define more in-depth locations and art opportunities as part of future phases. Refer to Appendices I and J for additional suggestions related to arts, culture, and placemaking.







Prioritization

At Open House #3, input from the public process was used to identify priorities for future improvement projects. These included specific questions regarding vegetation management, the ballfield conflict zone, and soft surface trails. Each open house participant received a comment card with three questions and three dots to indicate which proposed improvements they preferred. Based on this input and input from the online survey, three preferences were identified:

- The Low Maintenance Meadow option was preferred as the approach for water conservation.
- The Trail Behind the Restroom option was preferred for the ballfield conflict zone by the existing restroom building; however both options will be explored for costs and feasibility.
- Soft Surface Trail option 2 with the pedestrian path along existing trail was preferred.

Additional priorities were identified by the City based on prioritization criteria used in the City's Capital Improvement Program (CIP). The criteria are:

- 1. Highest Priority Projects that are critical to be done right away in order to maintain existing infrastructure. Postponing this project would require a higher level of effort and would be at an overall greater cost to the City in future years.
- 2. Second Level of Priority If funding is available, it is recommended that this project be done in the coming biennium. However, it is not critical and if need be, could be postponed to a later year.
- 3. Political Level of Priority Projects for which there is strong support for by the City Council or a group of citizens. However, the project is not critical to the maintenance of the City's infrastructure.

These priorities are listed below:

(1) Highest Priority

Vegetation Management

Trail Improvements

- West Mercer Way Crossing
- Intersection and Crossing Improvements
- Ballfield Conflict Zone

(2) Second Level of Priority

Trail Improvements

- ADA Access Improvements to Playground and Basketball Courts
- ADA Access Improvements to Tennis Courts
- Lighting Along Trail
- Connection to Trail

Park Improvements

- Field Drainage Improvements
- ADA Parking (2 spots) & Drop-Off (West Mercer Way)
- ADA Access to Playground (West Mercer Way)
- ADA Access to Playground (Lid Park East End)
- ADA Parking (2 spots) & Drop-Off (74th Ave)

(3) Political Level of Priority

Trail Improvements

- Lower Luther Lid Connection to North Mercer Way
- Upper Luther Lid Access to 84th Ave SE
- Soft Surface Trail Optional (Crushed Rock, 6' wide)

Park Improvements

- New Restroom Building
- Dog Off-Leash Area
- Improved Shoreline Access

Estimate of Probable Cost of Construction

HBB Landscape Architecture

Date: October 7, 2019

Project Name: Aubrey Davis Park
Project Number: 2018-26
Project Phase: Master Plan
Prepared By: G. Kim / M. Oviir

Checked By: J. Vong

	Mobilization & Overhead (10%)	Contingency (30%)	Sales Tax (10%)	Construction Total	Soft Costs (25%)	Total Project Cost
Park Improvements	\$312,700	\$938,100	\$312,700	\$4,690,500	\$1,172,625	\$5,863,125.00
Trail Improvements	\$380,100	\$1,140,300	\$380,100	\$5,701,500	\$1,425,375	\$7,126,875.00
Vegetation Management - Low Priority	\$2,112,825	\$6,338,475	\$2,112,825	\$31,692,376	\$7,923,094	\$39,615,470.25
Vegetation Management - High Priority	\$584,103	\$1,752,310	\$584,103	\$8,761,552	\$2,190,388	\$10,951,939.50



October 7, 2019

Date:

Estimate of

Probable Cost of Construction

HBB Landscape Architecture

Project Name: Aubrey Davis Park

Project Number: 2018-26
Project Phase: Master Plan
Prepared By: G. Kim / M. Oviir

Checked By: J. Vong

CHECKE	J. Volig		Pa	rk An	\$5,863,125.00			
Park	Impro	vements						
Item	-	Description	Qty	Unit	ι	Init Cost		Item Total
Α	2	Field Drainage Improvements					\$	526,000
		Site preparation & Excavation	1	LS	\$	45,000	\$	45,000
		Drainage, Grading and Fill	1	LS	\$	65,000	\$	65,000
		Turf Restoration	52,000	SF	\$	5.00	\$	260,000
		Irrigation Restoration	52,000	SF	\$	3.00	\$	156,000
В	3	New Restroom Building						\$760,000
		Demolition & Site preparation	1	LS	\$	20,000	\$	20,000
		Grading and Fill Restroom Building	1	LS EA	\$ \$	30,000	\$	30,000
		Utility Service Connections	1	LS	\$	400,000 300,000	\$ \$	400,000 300,000
		Concrete Paving / Plaza	500	SF	Š	20	\$	10,000
		Structural Studies & Analysis					,	Not Included
С	2	ADAParking (2 spots) & Drop-Off (West Mercer Way)					\$	600,000
		Demolition & site preparation	1	LS	\$	75,000	\$	75,000
		Grading and Fill (including low walls)	1	LS	\$	150,000	\$	150,000
		Paving & Striping	1,500	SF	\$	250	\$	375,000
D		Programming For Hard Surface Courts						Not Included
Ε	3	Dog Off Leash Area	1	AC	\$	350,000	\$	350,000
		Includes fencing and gates, surfacing, furnishings, pick-up	station, receptacles			•	•	•
F	2	ADA Access to Playground (West Mercer Way)	, ,				\$	38,000
		Demolition & Site preparation	1	LS	\$	10,000	\$	10,000
		ADA seating	2	EA	\$	2,500	\$	5,000
		Grading and Fill (including new playground curb edge)	1	LS	\$	15,000	\$	15,000
		Paved Path	100	LF	Ś	80	\$	8,000
F	2	ADA Access to Playground (Lid Park East End)			т		\$	38,000
	_	Demolition & Site preparation	1	LS	\$	10,000	\$	10,000
		Grading and Fill (including new playground curb edge)	1	LS	\$	15,000	\$	15,000
		ADA seating	2	EA	\$	2,500	\$	5,000
		Paved Path	100	LF	\$	80	\$	8,000
G	2	ADAParking (2 spots) & Drop-Off (74th Ave)	100		Y	00	\$	115,000
J	_	Demolition & Site preparation	1	LS	\$	10,000	\$	10,000
		Grading and Fill	1	LS	\$	15,000	\$	15,000
		Paving & Striping	1500	SF	\$	60	\$	90,000
Н		Future Commuter Parking	1300	JI	ٻ	00	۲	Not Included
ï		Town Center Improvements						Not Included
i		Existing Marine Patrol Facility						Not Included
K	3	Improved Shoreline Access	1	LS	\$	700,000	\$	700,000
	J	mproved oner emile / leadess	-		Y	,	Ψ.	
			Contractor Mobiliza			Subtotal		\$3,127,000.00
				\$312,700.00 \$938,100.00				
			Contingency (30%)					
			Sales Tax (10%) Construction Total					\$312,700.00
								\$4,690,500.00
		Soft Costs (25%)						\$1,172,625.00
					Tota	l Project Cost		\$5,863,125.00

Date:

October 7, 2019

Estimate of Probable Cost of Construction

HBB Landscape Architecture

Project Name: Aubrey Davis Park

Project Number: 2018-26
Project Phase: Master Plan
Prepared By: G. Kim / M. Oviir

Checked By: J. Vong

			Trail Ir	nprov	eme	ents Total:	\$7,126,875.00
Trail	Imp	rovements					
	_	y Description	Qty	Unit	ι	Jnit Cost	Item Total
Α	1	West Mercer Way Crossing	•				\$ 50,000
		Improvements to Existing Crossing					Not Included
		New Pedestrian Crossing	1	LS	\$	50,000	\$ 50,000
		ADA Access Improvements - Paved path (Concrete, 6' wide)					\$ 56,000
В	2	To Playground and Basketball Courts	400	LF	\$	80	\$ 32,000
С	2	To Tennis Courts	300	LF	\$	80	\$ 24,000
D	1	Intersection and Crossing Improvements	15	EA	\$	75,000	\$ 1,125,000
Ε	1	Restroom Conflict Zone					
		Option 1: Trail Behind Restroom					\$ 500,000
		Demolition & site preparation	1	LS	\$	50,000	\$ 50,000
		Grading and Fill (including potential wall)	1	LS	\$	250,000	\$ 250,000
		Paved Trail	800	LF	\$	250	\$ 200,000
		Maintenance Area Relocation					Not Included
		Option 2: Mixing Zone					\$ 375,000
		Demolition & site preparation	1	LS	\$	25,000	\$ 25,000
		Grading and Fill	1	LS	\$	50,000	\$ 50,000
		Concrete Paving / Plaza	5,000	SF	\$	60	\$ 300,000
F	3	Lower Luther Lid - Connection to North Mercer Way (I-90 Lid Connect	tor)				\$ 452,500
		Demolition & site preparation	1	LS	\$	20,000	\$ 20,000
		Grading and Fill (including low walls)	1	LS	\$	120,000	\$ 120,000
		Concrete Stairs, Railings and Paving	1,250	SF	\$	250	\$ 312,500
G	3	Upper Luther Lid - Access to 84th Ave SE					\$ 648,500
		Demolition & site preparation	1	LS	\$	50,000	\$ 50,000
		Grading and Fill (including walls)	1	LS	\$	250,000	\$ 250,000
		Paved Path	450	LF	\$	80	\$ 36,000
		Stair Connection	1,250	SF	\$	250	\$ 312,500
Н		Town Center Improvements					Not Included
1	2	Lighting Along Trail					\$ 184,000
		Existing service connection					Not Included
		Pedestian Light (60-feet on center)	23	EA	\$	8,000	\$ 184,000
J	2	Connection to Trail	1	LS	\$	20,000	\$ 20,000
K		Upper Luther Ravine Trail					Not Included
Option	3	Soft Surface Trail - Optional (Crushed Rock, 6' wide)					\$ 390,000
		Demolition & site preparation	1	LS	\$	80,000	\$ 80,000
		Grading and Fill (including potential for walls)	1	LS	\$	250,000	\$ 250,000
		From Baseketball Courts to Tennis Courts	500	LF	\$	60	\$ 30,000
		From Parking to Tennis Courts	500	LF	\$	60	\$ 30,000
		Contrac	ctor Mobiliza			Subtotal erhead (10%)	\$3,801,000.00 \$380,100.00
				C		ngency (30%) Iles Tax (10%)	 \$1,140,300.00 \$380,100.00
				C	onst	truction Total	\$5,701,500.00
						ft Costs (25%)	\$1,425,375.00
					Tota	Il Project Cost	\$7,126,875.00

October 7, 2019

Date:

Estimate of Probable Cost of Construction

HBB Landscape Architecture

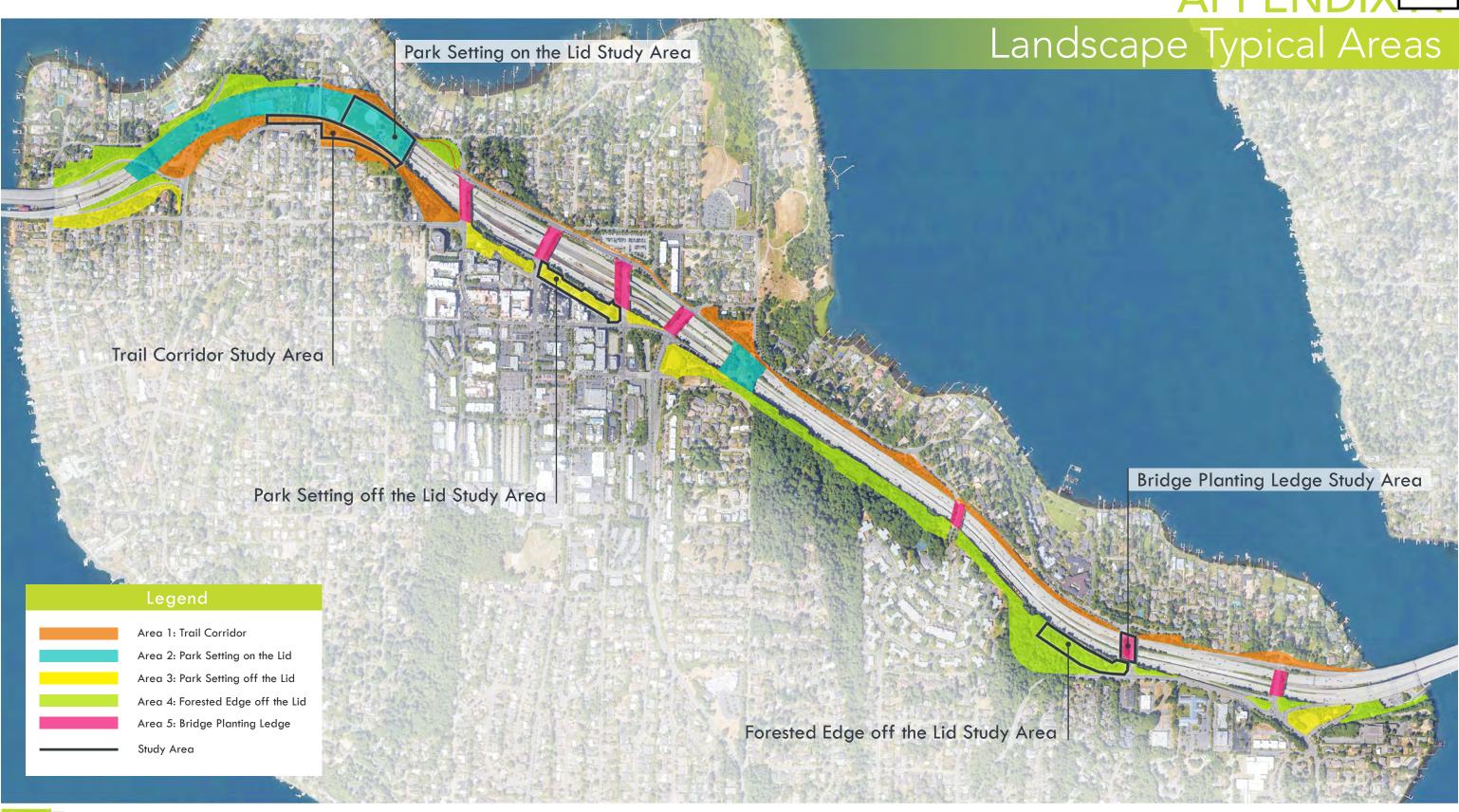
Project Name: Aubrey Davis Park

Project Number: 2018-26
Project Phase: Master Plan
Prepared By: G. Kim / M. Oviir

Checked By: J. Vong

		Landscape	Manag	gement Total:	\$50,567,366.63
Vegetati	on Management				
Item Priori	ty Description	Qty	Unit	Unit Cost	Item Total
1.00	Intensive Soil Amendment and Planting				
	Remove and Replace Existing Soils	13	AC	\$911,711.00	\$11,852,243.00
1	Higher Priority (20% of area)	3	AC	\$911,712.00	\$2,735,136.00
2	Lower Priority (80% of area)	10	AC	\$911,713.00	\$9,117,130.00
2.00	Infill Planting	39	AC	\$380,158.80	\$14,826,193.20
1	Higher Priority (20% of area)	8	AC	\$380,158.80	\$3,041,270.40
2	Lower Priority (80% of area)	31	AC	\$380,158.80	\$11,784,922.80
3.00	Non-Active Recreation Lawn Areas				
	Lawn to Eco-Lawn	9	AC	\$32,314.00	\$290,826.00
1	Higher Priority (20% of area)	2	AC	\$32,314.00	\$64,628.00
2	Lower Priority (80% of area)	7	AC	\$32,314.00	\$226,198.00
				Subtotal	\$26,969,262.20
		Contractor Mobiliza	ition &	Overhead (10%)	\$2,696,926.22
			Co	ontingency (30%)	\$8,090,778.66
				Sales Tax (10%)	\$2,696,926.22
			Co	onstruction Total	\$40,453,893.30
				Soft Costs (25%)	\$10,113,473.33
			Т	otal Project Cost	\$50,567,366.63

	Item 1.
APPENDIX A LANDSCAPE TYPICAL AREAS MAP	







	Item 1.
APPENDIX B	
APPENDIX B	
APPENDIX B LANDSCAPE ASSESSMENT	

Landscape Assessment

The purpose of the Vegetation Assessment is to document the existing conditions of planting and irrigation within the park, analyze plant health, identify visibility and/or safety concerns due to vegetation, and document current landscape maintenance practices. The Vegetation Assessment is divided into five typologies (**Appendix A**). A representative sample of each of the five typical areas were reviewed in detail. It is assumed that recommendations for each typical area would be applicable to other similar areas across the entire Aubrey Davis Park corridor. In some cases, smaller study areas were identified within each typical area. The smaller study areas were evaluated in greater detail with the assessment results and recommendations described below.

The Vegetation Assessment includes recommendations for improving on-site soil and plant health, plant selection, increasing park safety and visibility, and to improve park maintenance, including water use reduction. Recommendations are based upon site observations, interviews with City of Mercer Island maintenance staff, soil test results, and review of WSDOT as-built documents.

See **Appendix A** for Landscape Typical Areas Map
See **Appendix C** Arborist Report (notes, observations and recommendations)
See **Appendix E** for Soil Sample Results and map with sample locations

General Overview

Below are some general observations for Aubrey Davis Park as a whole.

Soils

Soil samples were collected in eight locations within Aubrey Davis Park, corresponding to the six landscape typologies studied as part of the vegetation management plan. These typologies include a park setting on the lid, park setting off the lid, bridge planting edge, forested edge off the lid, and along the trail corridor (east end).

Enclosed in Appendix C are:

- An annotated aerial for locations of each sample;
- The individual soil test reports received.

Existing on-site soils display a very low organic content with an average 90% sand, 8% silt and 2% clay soil profile. This is not unexpected considering the original soil specification for the park was a two-way soil mix consisting of 70% to 80% sand and 20% to 30% ground bark. The ground bark organic matter in the original soil mix has decomposed over time leaving a very high sand content. The soil sample results reveal the remaining sand is poorly graded with up to 80% of sand particles in the medium to fine range. When sand soils do not have a mixture of particle sizes, the soil is more likely to compact without the particle voids needed to hold oxygen and water within the soil. The low organic content and poorly graded sandy soils are causing poor plant growth, overall plant stress, and plant with increased maintenance needed to keep plants in a healthy growing condition. The increased maintenance is directly tied to low fertility and microbial levels, low oxygen and water holding capacity, increased soil compaction, and low organic content that exists within the on-site soils.



1



Sandy soils within lawn areas. Healthy soil profile includes clods and veins which is not visible in the existing soil.

Notable observations of soil test results include:

- 1) **Soil Classification:** Existing soils are very sandy with extremely low organic content and low nutrient levels. While low organic content sandy soils may perform well in recreational lawn conditions, higher organic content and nutrient levels are best for tree, shrub and groundcover planting areas. Sandy soils increase maintenance costs by requiring ongoing water and chemical fertilizer applications for healthy plant growth.
- 2) **Organic Matter:** The optimal organic matter content for soils in lawn areas is 5% to 8% by dry weight and 10% to 15% in tree, shrub, and groundcover planting areas. The soil sample tests results reveal that organic content is very low at a 1.5% average. Addition of compost (33% by volume) and organic mulch topdressing will help increase organic content levels within the existing soils and increase water and nutrient holding capability.
- 3) **pH:** The optimal pH range for most plants is between 5.5 and 7.5. The tested pH at an average of 6.0 is acceptable for ornamental plant growth likely due to ongoing fertilizer use.
- 4) **Nitrogen:** Nitrogen levels are low in all but one of the soil test locations. The grass lawn soil test location displayed a higher nitrogen level likely due to ongoing lawn fertilization. Nitrogen is soluble in water and leaches out of sandy soil quickly when it rains or is irrigated. Addition of compost (33% by volume) to existing soils will increase mineralized nitrogen, active carbon and microorganisms available for plant growth, thereby significantly reducing the need for chemical fertilization.

Character and Health

Generally, the existing plant palette within the park consists of hardy, drought tolerant shrubs and groundcovers suitable for the specified soil mix (sandy, low organic content) that was used at the time of installation. However, some species have performed better than others over time. Many shrubs and groundcovers display an overgrown character adjacent to pedestrian pathways and trail with shrubs reaching their maximum mature sizes. Bare ground is visible in areas where plants have died back and around mature shrubs that have likely shaded out groundcovers. English Ivy is the predominant groundcover found throughout the park. Its aggressive nature has taken over a large percentage of the planting areas reducing species diversity. Dead trees and shrubs are found throughout the park.







Dead or dying Burning Bush shrubs with Ivy groundcover.

Tree roots visible and bare ground in a planted area.

Throughout the park trees and shrubs display shallow root systems with large roots visible on the ground surface. Plant stress can occur when shallow roots are exposed to extreme soil temperatures and dry surface soil conditions. This phenomenon was not species specific and was observed throughout the park on the lid. Shallow roots often occur when planting and subgrade soils do not provide adequate air, water, moisture and nutrients for deep rooting and plant growth. Shallow roots can also occur when irrigation watering cycles are short and moisture only penetrates the top few inches of soil before running off. Another common reason for shallow roots is water saturated poor draining soils blocking root access to oxygen within the ground.

Current Maintenance Practices

Interviews with City of Mercer Island maintenance staff provided some insight to better understand current vegetation maintenance practices, challenges, and capabilities within Aubrey Davis Park. The park is maintained by City of Mercer Island maintenance staff based on maintenance agreement between the City of Mercer Island and WSDOT. The maintenance agreement is very general, focused on basic upkeep and does not allow for required level of soil improvement and on-going maintenance needed for a healthy, growing landscape. City of Mercer Island has limited capacity for extensive maintenance needed based on the existing conditions today. As a result, prioritization of maintenance efforts is required with higher maintenance in Aubrey Davis Park focused on areas with larger number of users or on areas that are more prominent or visible. Higher maintenance areas generally include the park on the lid and overpasses with the rest of the area along the trail and forested edges receiving lower maintenance which is often response oriented. Over the years the required level of maintenance has grown significantly and no one was able to foresee this at the time of park design and establishment of the maintenance agreement.

All landscape areas within the park receive regular irrigation and the automatic spray irrigation system is fully functional. The irrigation system is in place as was originally installed during park construction, however City staff has done regular maintenance which mostly includes fixing broken pipes and replacing spray heads. Minor adjustments in some irrigation zones have occurred over time, some zones (mostly forest areas) have been turned off over the years.

Regular landscape maintenance, as said earlier, is largely based on the current landscape maintenance agreement with WSDOT which only covers basic upkeep (mowing and fertilizing lawn areas, weed removal, irrigation, limited pruning and mulching). Basic upkeep however does not adequately cover the park's maintenance needs. Improving the poorquality sandy soils to provide sufficient nutrient levels for heathy plant growth, replacement of dead plants and trees to



keep planting areas full and healthy, upgrade irrigation system with rotary nozzles or drip emitters and English Ivy removal are examples of additional maintenance practices that the park is in need of but currently not receiving.

Poor drainage due to the poorly graded sandy soils is evident throughout the park with sport fields getting saturated very quickly when it rains. Maintenance staff noted planting areas within N Mercer Way, 77th Ave SE and 80th Ave SE overpasses drain very poorly. Also, certain species don't do well in poor draining soils throughout the park boundaries: Rugosa Rose, Burning Bush, and Otto Luyken Laurel to name a few. Also Maple, Pine and Cedar trees are declining or dying likely due in part to the poor draining soils.

City maintenance staff performs regular mowing and fertilizing of lawn areas, tree pruning is done every year mostly to prune low hanging branches and dead wood removal for safety. Maintenance within shrub and groundcover areas is limited to an as-needed basis to keep large shrubs off the trail. Mulch is being re-applied every other year in limited planting areas. Trail maintenance is limited to pruning for safety of trail users. The asphalt trail is challenging to maintain as many tree and shrub roots have encroached under paving causing pavement to heave upward and resulting in a possible tripping hazard to pedestrians.

Safety and Security

According to city staff, the City of Mercer Island has received multiple comments from park users and local citizens about park maintenance. Most fall under the following categories:

- 1) Shrubs/vegetation overgrown
- 2) Lack of lighting in the park
- 3) Vegetation encroaching into neighboring properties
- 4) Dead trees or plants present in the park

The park is generally safe and no police reports have been filed other than some specific accidents on the trail resulting from conflicts between different trail and/or park users. People sleeping or creating camps in the park, according to City staff, is more of a perception rather than reality. However, there have been numerous comments during the master planning process about areas of the park that feel more isolated, hidden or generally just not comfortable spaces to be in, as well as a number of comments reiterating the conflicts and safety concerns along the trail itself.

The National Institute of Crime Prevention (NICP) has developed Crime Prevention Through Environmental Design (CPTED) principles that should be considered as different areas of the park may be improved over time. These principles are also a good basis for evaluating the existing park features to address safety and security concerns of park users. Below are some general guidelines for CPTED principles that could apply to Aubrey Davis Park:

- 1) Natural Surveillance. Encouraging natural surveillance by opening views and providing visual connection between different parts of the park, including strategic orientation and placement of site furnishings and other physical site elements can greatly reduce undesired activities. Views into the park from the perimeter as well as from adjacent residences into the park help increase natural surveillance. Also important is to provide a 30-foot clear line of site along travel paths. This is a general guiding principle to allow enough time for decision-making in case of potential threat in areas of higher concerns.
- 2) Territorial Reinforcement. Clearly established boundaries help define ownership. Low fencing, such as a split rail fence, that can easily fit within the overall character of the park, along the perimeter or use of natural elements to create separation and clearly defined space is recommended for territorial reinforcement. This helps define ownership, defines a space and creates a feeling of safety within the park boundary.



Item 1.

- 3) Natural Access Control. Provide multiple, clearly defined access points and ensure entrances are easy to locate from inside and outside the park with clear signage and visible focal points. Creating celebrated entryways that are easily identifiable from a distance helps identify escape route in case of a potential threat.
- 4) Maintenance. Regular maintenance goes a long way in creating a sense of ownership. Unmaintained areas attract more undesired activities. Picking up trash, regular mowing, replacing dead and dying plants, and maintenance of facilities and park equipment on a regular basis contributes to an overall perception and feeling of safety.

Some strategies to consider:

- Lighting. Lighting can greatly contribute to safety and sense of security within the park. Areas more prone to undesirable activities as well as any walkways open to the public at night should be illuminated to at least 0.6 foot candles along the length of the path and 30-feet on both sides of the walkway.
- *Public Art*. Public art can light up the space and when strategically placed, drawing visitors into the park. Public art can also be used for defining entrances, creating gateways and creating major landmarks within the park.
- Landscape planting. Applying a simple 6-foot/2-foot rule with trees limbed up to 6-foot height and shrub/groundcover planting kept to about 2-foot height allows better visibility between different parts of the park. This eliminates potential hiding places and, while it should not necessarily be applied everywhere in the park, it should be considered at access points, where park users have concerns about park safety and visibility (real or perceived) and for defining views into different areas of the park.
- Signage and technology. Use clear signage throughout the park. Signage combined with today's technology and interactive signage allow adjusting messages that may help users know the quickest route out of the park in case of emergency, where entrances and exits are, indicate how far they are to a known landmark, and to direct park users in the right direction.



Park Setting On the Lid

Planting areas within the Park Setting On the Lid are located on top of the concrete structure over I-90. Soil depths vary between an 8-inch depth in lawn and low groundcover areas to a 6-foot depth in tree planting areas with a subsurface drainage system installed below all planting areas. A majority of the planting in this area is grass lawn with trees, shrubs and groundcovers planted around the perimeter edges. Special accent planting of shrubs and groundcovers occur in select locations, generally around recreation features, like the playgrounds or picnic shelter, with only limited trees planted across the lid itself to provide shade for park users.

Character and Health

Grass lawn is the predominate vegetation type on the park areas of the lids. Trees, shrubs and groundcovers are generally planted around the perimeter edges of the open space areas at or near the lid edges. Existing plant palette used within the Park On the Lid area is a small list of hardy, drought tolerant shrubs and groundcovers suitable for the specified soil mix (sandy, low organic content) at the time of installation. However, some species certainly have performed better than others over time. Based on observations during site visits, Douglas Fir trees and Strawberry Tree shrubs are doing very well but Rugosa Rose and Burning Bush are struggling. Stretches of Rugosa Rose along the trail by the tennis courts and Burning Bush shrubs have died or are showing signs of declining health. Interestingly though, all of the species named here typically perform well in sandy, low organic soils, but for some reason that is not the case at Aubrey Davis Park. Likely a combination of multiple factors has affected certain species decline in typically suitable growing conditions. It could be that it's soil compaction that has occurred over the years combined with nutrient deficiency in the soil, plus heat stress from long dry summers combined with insufficient or broken irrigation that's causing decline of these species. A contributing factor could also be trimming of the shrubs and the time of year trimming occurred to keep vegetation from overgrowing pedestrian pathways and trail. Bare ground is visible in areas where plants have died back and around mature shrubs that have likely shaded out other groundcovers.





Shrubs and groundcovers overgrowing paving edges.

Dead trees in the park.

The grass lawn fields are heavily used by sports leagues and generally display a healthy grass turf condition. However, some areas of turf do show poor growth from excessive foot traffic and compacted soils. Grass lawn outside of the sports fields is mostly lining the trail or pathway edges with individual or smaller groupings of deciduous trees within the grass area. Grass outside of sports fields is more uneven with yellow patches and areas of bare ground under trees.



Trees within the lawn areas are generally doing better than those located within planting areas with shrubs and groundcovers. It could be that the lawn fertilization and increased watering cycle causes these differences.



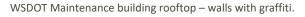


Grass lawn with sport fields.

Bare ground in planting areas.

More of a unique area within the Park Setting On the Lid is the rooftop of the WSDOT maintenance building by the stacks for the tunnel below. There is no official access to public into this area, yet the step down onto the rooftop is low enough that it is easy to access. The rooftop looks unmaintained with trash laying around and the walls around the edges are covered with graffiti. Shrubs and smaller sumac trees are present on the rooftop with a more dense shrub mass along the back wall and more open areas along the other three edges. Within that large dense shrub mass about half of the shrubs are dead or dying.







WSDOT Maintenance building rooftop – shrub mass along back wall.

Current Maintenance Practices

The Park Setting on the Lid landscape areas receive higher level of landscape maintenance due to the larger number of park users and organized, active uses in this area. Lawn within sport fields is aerated twice a year and mowed, watered, and fertilized regularly as needed to maintain high-quality turf. Lawn areas outside sport fields are smaller in size and



don't get the same level of maintenance – maintenance in these areas is limited to regular mowing and watering. Shrubs are selectively pruned on a yearly basis to keep vegetation off of paving edges and to create formal hedges. This pruning is limited to simply keep overgrown vegetation off the trail and pathways, not to address clearing sightlines. Trees are pruned on an as-needed basis to remove dead wood and remove lower hanging branches to maintain clear sightlines.





Overgrown vegetation blocking views within the park.

Overgrown shrubs that block views of trailhead and park.

Safety and Security

Many shrub beds have large mature shrubs that are overgrowing paving edges and blocking views into the park. This is a safety concern as trail users don't have clear sightlines to see what to expect, or what might be coming at them, from further down the trail. Clearing site lines is important to allow enough time for decision making and appropriate reaction as situations require. Conifer trees have low hanging branches limiting visibility within the park.

The rooftop of the WSDOT maintenance building displays obvious signs of unwanted behavior and does not feel safe nor is inviting for park users but is still easily accessible. With the need for regular maintenance and sense of ownership this particular area in its current state, it is likely to continue to attract undesired activities. Dense vegetation mass is blocking views into the far corners of the rooftop and provides many places to hide and sleep. There is very little surveillance from regular park users in this area which again encourages activities that are less desirable within the park.

There are over a dozen entrances to the Park on the Lid but there are no visual cues defining these entrances except at 3-4 of these entry points. The majority of the smaller park access points are heavily vegetated and views further into the park are blocked by overgrown shrubs. Large shrubs lining pathways create narrow channel-like conditions, are blocking views into surrounding areas, and provide potential hiding places.

The park has very little pedestrian scale lighting to extend usable hours and contribute to an overall sense of safety and security. Pedestrian lighting may be considered in areas of the park where nighttime use occurs and safety and security area are a concern.



Park Setting Off the Lid

The Park Setting Off the Lid planting areas are perimeter plantings located between the I-90 lid plantings and adjacent perimeter roadways. The Park Setting Off the Lid areas include Gretta Hackett sculpture gallery in the Town Center and other more open, park-like areas within the ADP Corridor. These areas have a park-like feel and consist of a mixture of informal trees, shrubs, groundcovers and lawn areas along adjacent street edges.

Character and Health

Grass lawn is the predominate vegetation type with trees, shrubs and groundcovers strategically planted to screen parking and I-90 freeway walls. Perimeter trees and shrubs function as a buffer to prevent public access to the freeway edges and portals. The grass lawn is generally located along paths or adjacent to roadways, but isn't large enough for any specific activities (organized or informal).





Trails with lawn, trees, shrubs and groundcovers.

Park at Greta Hackett Outdoor Sculpture Gallery.

Lawn areas display a healthy green turf with some yellow patches visible. Shrubs and groundcovers are overgrown with shrubs reaching their maximum mature size. Areas of bare ground are visible where groundcovers are not completely covering ground surfaces or shrubs have died off. Some walls along the I-90 freeway edges have extensive planting to screen views, while other areas use Boston Ivy planting to help soften the visual appearance of concrete walls.

Trees within Park Setting Off the Lid areas are in a reasonable health and greater species diversity is evident compared to the Park Setting On the Lid areas. Pear trees are large for their species and no signs of branch failure was observed. Cedar trees, however, are in decline. Shallow tree and shrub root systems are visible on the ground surface similar to the Park On the Lid areas causing plant stress with exposure to extreme soil temperatures and dry surface soil conditions.

Current Maintenance Practices

The Park Setting Off the Lid landscape areas generally receive a higher level of landscape maintenance due to the high number of users and visibility from adjacent sidewalks and roadways. Lawn is watered, fertilized and mowed regularly to maintain a high-quality turf aesthetic. Aeration is not performed in lawn areas outside the sport fields within the Park On the Lid areas. Shrubs are pruned on a yearly basis to keep vegetation off of paving edges or to create formal hedges, but are not specifically pruned for sight distances. Tree pruning is performed on as-needed basis to clear dead and low



hanging branches.





Gateway sign at the Sculpture Gallery.

Street edge with poor visibility into the park.

Safety and Security

Park Setting Off the Lid areas generally maintain clear views into the landscape areas from sidewalks and adjacent roadways. While planting along the street edges is mostly lawn with trees allowing clear sightlines, larger shrubs block views deeper into the more distant areas of the landscape and potentially provide places to hide. To maximize natural surveillance from adjacent areas and within the park, shrub and groundcover plantings should be kept to a maximum height of 2 feet within sight lines unless taller plants are needed for perimeter screening purposes. High concentration of art within the Park Setting Off the Lid area helps create identity and ownership. Use of art in public spaces helps to activate the space with wayfinding and, along with more programmed use, is a great tool for reducing tagging and other types of undesired activities. Similar to Park Setting On the Lid, the areas within Park Setting Off the Lid would benefit from pedestrian scale lighting to extend usable hours and contribute to the overall sense of safety and security.



Bridge Planting Edge

The Bridge Planting Edge contains planting areas located on the I-90 bridge decks at 76th Ave. SE, 77th Ave. SE, 80th Ave. SE, Island Crest Way, Shorewood Drive, North Mercer Way and East Mercer Way. The Bridge Edge plantings consist of various sizes of shrub and groundcover plantings with a mix of deciduous and evergreen trees in raised planter boxes.

Character and Health

Shrubs and groundcovers display an overgrown character with many of the shrubs reaching their maximum mature size and some areas of bare ground visible where groundcovers are not completely covering ground surfaces. Trees are planted in individual concrete planter boxes with a variety of tree species: Austrian Pine, Green Ash, Cedar, Douglas Fir, and Flowering Pear. Some of the species are too large for the size of the planter box and available soil volume. Trees show major health issues on all of the overpasses with a number of trees dead or in decline. Soil volume in the planter boxes has decreased to as little as half of its original volume. Signs of drought stress are present and many trees have outgrown the boxes and developed a lean. Dominant groundcover throughout the Bridge Planting Edge areas is the noxious weed English Ivy, leaving very little to no room for other species. Shrubs and groundcovers have died due to aggressive Ivy growth or are showing signs of declining health.





Trails bordered with lawn, trees, shrubs and groundcovers.

Overgrown shrubs with sparsely vegetated groundcover.

Current Maintenance Practices

The Bridge Edge landscape areas receive a higher level of landscape maintenance due to the high visibility from adjacent sidewalks, trail and roadway. Over the years the planter boxes on the bridge overpasses have received very little fertilizer – according to the maintenance staff perhaps about 4 times over the last 15 years fertilizer has been added to the concrete planter boxes. Maintenance staff noted that poor drainage is evident within the planting areas on overpasses at W Mercer Way, 77th Ave and 80th Ave. Shrubs are pruned on a yearly basis to keep vegetation off of paving edges but not specifically for sight lines. Tree pruning is performed on an as-needed basis.







Overgrown trees in landscape planters.

Staggered planter boxes along the trail edges at bridge crossing block views from adjacent roadway.

Safety and Security

Vegetation is densely planted along the perimeter of the bridge deck edges and railings to minimize public access. This helps reduce the opportunity for objects to be thrown onto the roadway below. Tall shrubs and raised planters between the roadway edge and pedestrian path block line of sight and discourage natural surveillance by passing vehicular traffic. In case of a pedestrian or bicyclist needing help, passing cars would not be able to see them. Keeping shrub and groundcover planting low between the roadway and pedestrian pathway helps minimize places to hide and allows for a longer decision making and reaction time in case of a potential threat.



Forested Edge Off the Lid

The Forested Edge Off the Lid planting areas consist of mostly conifer forest planting areas located between the I-90 lid retaining walls and adjacent perimeter roadways. Planting in these areas consist of mature mixture of trees, shrubs, and groundcovers forming a dense forest environment. These forest areas are not as heavily used due to the dense vegetation and unfavorable terrain conditions, unless a segment of the trail or well used path connection cuts through the area.

Character and Health

Native trees (Douglas Fir, Western Red Cedar, Big Leaf Maple, Western Hemlock) provide a natural forested landscape character and buffer along the edges of I-90. A large percentage of the forest understory is covered with the English Ivy. Over time, English Ivy crowds out desirable shrubs and groundcovers leaving a weakened forest condition without plant diversity. Densely planted forest has very little mid canopy growth due to tight on-center planting of forest trees. Little light is able to penetrate through the existing tree canopy, making it difficult for the undergrowth to establish and contribute to natural renewal and long-term forested condition. Slopes in these areas are often steep and some areas are difficult to pass through due to dead branches. In addition to paved pedestrian path connections and trails cutting through the forested areas, there are also some smaller soft surface trails used by nature lovers and dog walkers. Forested areas off the lid get fewer users compared to the park on the lid.





Trails bordered with lawn, trees, shrubs and groundcovers.

Dead branches in a densely planted forest.

Current maintenance Practices

The Forested Edge Off the Lid landscape receives a lower level of landscape maintenance due to its natural character and lower number of users. Trees are pruned on an as-needed bases and much of the maintenance is response based to keep vegetation off adjacent trails and roadways. No other regular maintenance efforts go into these areas.







Steep slope with trees and dense ivy groundcover.

Native restoration plantings.

Safety and Security

Densely forested areas have some dead and dying trees which can become a hazard for uses on nearby trails. Conifer trees have low hanging and dead branches extending all the way to the ground, making some areas inaccessible and limiting visibility. Large shrubs are overgrowing pathway edges and block views for desired line of sight which making these forested areas less inviting. Narrow pathways with overgrown vegetation are perceived as less safe while having dense vegetation pulled back from pathway edges helps to open up line of site and allow time for decision-making and reaction in case of potential threat.







Conifers with Ivy groundcover.



Trail Corridor

The Trail Corridor planting areas are located adjacent to the Mountains to Sound Trail (I-90 Trail) and framed by bordering roadways. The Trail Corridor plantings consist of a mix of tree, shrub, and groundcover plantings with some stretches of lawn along the trail's edge.

Character & Health

The trail landscape consists of mostly native trees, shrubs, and groundcovers with higher use of ornamental plants within the Town Center segment. Some stretches through the Park On the Lid and trail connections to the Town Center and are lined with lawn. Signs of struggling plant health are present: trees and shrubs show signs of stress likely due to poor quality sandy soils, drought conditions and lack of irrigation. Tree roots are visible on the surface of the ground, bare ground is exposed in planting areas with no mulch topdressing. Stretches of Rugosa Rose within the Park on the Lid by the tennis courts have died along trail's edge, pavement is heaved by roots of adjacent trees and shrubs posing a potential hazard for trail users.





Trail at the east end of the Park On the Lid.

Trail lined with overgrown shrubs on both sides.

Current Maintenance Practices

Different areas of the trail corridor landscape receive different levels of landscape maintenance. Trail segments through the Town Center and within the Park on the Lid that are lined with stretches of lawn receive higher level of regular maintenance. Outside of these boundaries receives a lower level of maintenance due to the less prominent location and more native plant palette. Trees and shrubs are pruned as needed annually to keep vegetation off of adjacent trail and roadways. Encroaching tree roots cause heaving of asphalt paving throughout the park limits creating a maintenance challenge for city staff. Higher level of maintenance is needed for the asphalt trail to keep overgrown vegetation off and accommodate the need for necessary paving repairs.

Safety and Security

According to City staff, multiple accidents have occurred between trail users due to limited visibility along trail. Large shrubs are overhanging trail paving edges and blocking necessary sight lines along the trail as well as limit views into adjacent areas of the park.







Trail with native and ornamental plantings.

Trail with limited visibility.

Trimming back encroaching vegetation along trail edges allows for necessary views up and down the trail to visually spot other trail users and allow time for proper decision making.

General Recommendations

Shrub and Groundcover Planting Areas

Within all areas of the park, landscape plantings display a stressed unhealthy growth habit. This condition is mostly caused by the low organic content, poorly graded sandy soils that exist on site. The landscape plantings also display a general lack of diversity that does not support the City's long-term goals for sustainability and wildlife habitat. To help increase plant diversity, reduce maintenance and alleviate the poor soil conditions, the following options area recommended for better vegetation management and restoration efforts throughout the park:

1. Infill Planting

This option proposes to infill plants within existing tree and shrub beds with species better suited to grow in soils currently found within the limits of the park. Infill plants would be selectively planted within existing vegetation with the goal of solid vegetation coverage of all planting areas resulting in no visible bare ground. This is a long-term approach and improvements in the overall character and health would be noticeable over longer period of time. At time of planting, compost should be added to subgrade soils at a ratio of 33% by volume to support healthy plant growth. Regular compost mulch topdressing is also recommended until plants completely grow and cover all bare ground. This option is recommended for areas that are not as visible to the public, outside of the programmed park areas, and generally consists of only partial vegetation decline. If the landscape is still mostly intact, free of English Ivy and able to serve its original function (as a buffer, forested edge, etc.) then this is a good, low-cost option to consider.



Infill plant where plants area showing signs of stress and decline. Consider wood rail fence barrier to deter foot traffic until plants become established.



Trees, shrubs and groundcovers all display signs of declining growth. Remove all vegetation and improve soil with scoop and dump method.

2. Scoop and Dump Soil Restoration

Scoop and dump soil preparation is a method of introducing compost into subgrade soils to improve soil structure, organic content, air and water holding capacity, nutrients and microbial activity. Scoop and dump soil preparation is accomplished by placing a compost layer (33% by volume) over existing soil and scooping with a backhoe to a specified depth. The scooped material within the backhoe bucket is raised to a 3 to 4-foot height and dumped back into the same hole that was excavated. Compost and existing soil should have veins and clods within the soil profile, therefore thorough mixing of compost and existing soil is not recommended. If the planting area is covered with




English Ivy, this method will uproot the Ivy plants allowing for easier vegetation and root removal. Dumped soil is then lightly compacted and hand raked to a finish grade prior to planting. During the process of scooping and dumping, the irrigation system may be damaged and require extensive repairs. Irrigation system should be protected where possible prior to excavating subgrade soils.

This option is recommended for planting areas that need to be heavily replanted due to Ivy removal, reduced sight distances, overgrown vegetation, blocked view corridors, and where significant die back or stunted growth has already occurred.

3. Radial Trenching Soil Restoration

This approach proposes trenching within drip lines of existing trees to improve soil under the tree canopy while also avoiding damage to existing tree roots. Working within critical root zones of existing trees requires care and close collaboration with a certified arborist to minimize impact and avoid damage to roots. Trenches are generally constructed radially from the tree, and are about 12" wide and 24" deep. The process of adding compost to subgrade soils is similar to the scoop and dump method described above but the work is limited to the narrow 12-inch wide trench. An air spade pneumatic soil excavator tool is recommended in lieu of a backhoe in areas where tree roots may be easily damaged.





Apply radial trenching soil restoration method within tree drip lines and maintain mulch rings at base of trees.

Remove overgrown vegetation along pathways and trail edges.

Remove Overgrown Vegetation

Removal of overgrown vegetation encroaching onto trail and pathways and replacing with smaller more compact forms better suited to edge the pathways and trail reduces amount of required trimming and dead wood removal needed long-term. Overgrown plants also block views into the park and can create unsafe environment by providing hiding places and attract undesirable activities.

Ivy Removal Areas

English ivy is considered a noxious weed because it overtakes the entire planting area creating a monoculture and crowds out other nearby desirable plants. English Ivy also decreases wildlife habitat by reducing diversity. Options to remove English Ivy:



1. Hand Method

- Where scoop and dump is applied to a landscape area, remove the English Ivy along with other vegetation. Ivy
 is a very hardy plant and even a small amount of buried root material can survive and start a new plant.
- Where scoop and dump soil preparation is not possible under drip lines of existing trees, manual removal methods are recommended in lieu of chemical herbicides. English Ivy's waxy foliage repels herbicides, which run off to damage nearby plants and pollute water systems. The best method for removal is to begin by cutting all vines that have scrambled up trees and shrubs. Remove Ivy from ground by pulling strands and prying roots with a small hand-mattock. Physically remove all vegetation and roots to the greatest extent possible.
- Apply 3-inch depth of arborist wood chip mulch in ornamental planting areas and in forested areas, increase the
 depth of mulch topdressing to 6-inches to help repress regrowth of the English Ivy prior to planting any new
 plants.
- Monitor planting areas for a one-year period with continued English Ivy removal. During the one-year period continue to remove English Ivy vines where visible.
- After one year plant new shrubs and groundcovers that will tolerant sandy, low organic content subgrade soils.
 Select a variety of plants that provide a layered landscape of tall, medium, and low growing plants that completely cover the ground surface and crowd out invasive weeds. See recommended Plant List Appendix ___.
- Continue to monitor and remove English Ivy until completely removed from planting area.





Hand remove ivy inside tree dripline and use scoop and dump method outside of driplines.

Active Recreation Lawn Areas

Ongoing maintenance should include fertilization and water audits to reduce water use. Soil laboratory test results provide recommended fertilizer applications. See Appendix ____. In addition to regular maintenance, the following is recommended:

- Aerate and de-thatch lawn to increase water and nutrient infiltration every season.
- Apply an organic, slow release fertilizer per soil laboratory recommendations and retest soils annually to determine additional nutrients.
- Perform yearly irrigation audits to reduce water use.




• Strip and resurface, including any drainage improvements needed, with new subsoil and natural turf approximately every XX years

Non-Recreation Lawn Areas

Removal of mowed grass and selection of drought tolerant eco-lawn or groundcover planting is preferred. Allowing the lawn to 'brown out' is another option available. To remove the mowed grass, replacement can occur as follows:

- Eco-lawn Option
 - Lawn areas not used for active recreation could be turned into a meadow-like eco-lawns that do not require automatic irrigation, fertilizer or regular mowing. Eco-lawn seed mixes provide a mixture of low growing grass and perennial flowering plant species. These lawn areas may be mowed only once or twice a year to an approximate 6-inch height.
- 2. Drought Tolerant Groundcovers
 - Replace high water use lawn with low water use groundcovers and shrubs. Select groundcovers that grow low and tolerate occasional foot traffic from nearby active recreation lawn areas, or larger shrubs to help limit disturbance through planting areas and direct circulation towards the desired locations.







Trench along paving edge to stop tree roots from heaving adjacent paving. Install 18" depth root barrier to prevent future root problems. Improve soil with targeted trenching and scoop and dump methods prior to replanting.

Improve Irrigation System

A few strategies are described below to improve the irrigation system and reduce landscape maintenance.

The Irrigation system in place is old and could be replaced with more efficient new system using less water and minimizing overspray and runoff. The existing spray and rotor heads apply water more quickly than the compacted, poorly graded sandy soils can absorb, thereby wasting water due to runoff. Changing spray heads to drip or rotary nozzles would reduce water runoff and improve plant health with slower and deeper water application. Lawn areas not used for active recreation could be turned into meadow-like eco-lawn fields that don't require irrigation or changed to drought tolerant groundcover planting areas. This would reduce areas where irrigation is needed and thus reduces irrigation maintenance and water use.



Heaving Sidewalk Paving

Many of the sidewalks and trails display heaving pavement due to shallow tree roots. Shallow tree roots are caused by the poorly graded sandy soils existing on site. To prevent this condition from becoming worse, tree roots should be cut with a soil trencher at pavement edge and root barrier installed to 18-inch depth to prevent future root/pavement conflicts.





Soften the look of blank walls with green screen vine planting. Also, application of art works effectively to deter tagging.

Heaving paving is a potential hazard for trail users.

Blank Walls

To soften the aesthetics of blank walls and reduce the potential for graffiti and tagging, vine plantings may be considered at base of blank walls. Vines may be either self-clinging or supported with green screen lattice systems attached to wall.

Mulching Around Trees

Mulching around trees helps hold moisture, provide necessary nutrients and improves long term health of the trees. A 6-foot to 8-foot diameter, 6-inch deep ring of arborist mulch will help protect tree trunks and roots from mower damage and increase moisture and nutrient holding capabilities within the soil.



Site Specific Recommendations

Park Setting On The Lid

- Where existing shrubs have overgrown their planting bed and/or are blocking views into the park, selectively
 remove and replace shrubs with lower growing shrub varieties. Alternatively, some shrubs, such as the Strawberry
 Tree can have lower branches selectively removed to open views below the vegetation canopy to create a small tree
 form.
- Where existing shrub beds display declining health or bare ground, replace entire shrub bed with compost amended soils and new shrubs and groundcovers. Plants should be selected to completely fill in planting areas but not overgrow maximum height and spread requirements. Consider expanding plant selection to provide visual interest and emphasize high visibility areas of the park.
- Removing English Ivy groundcover from all planting areas and replace with alternative groundcovers.
- Consider Eco-lawn or drought tolerant groundcover in lieu of mowed lawn.
- Consider upgrading irrigation system to low water use rotary nozzles or drip emitters.
- Improve WSDOT maintenance building roof planting to reduce potential of undesirable activities.



Remove all overgrown vegetation and Ivy groundcover. Improve soil with radial trenching and scoop and dump methods prior to replanting.



Remove trees that display poor growth with damaged trunks and/or shallow root systems.

Park Setting Off the Lid

- Where existing shrubs have overgrown their planting bed and/or are blocking views into the park, remove and replace shrubs with lower growing shrub varieties.
- Where existing shrub beds display declining health or bare ground, replace entire shrub bed with compost amended soil preparation and new shrubs and groundcovers. Plants should be selected to completely fill in planting areas but not overgrow maximum height and spread requirements. Consider expanding plant selection to increase plant diversity and emphasize high visibility areas of the park.
- Removing English Ivy groundcover from all planting areas and replace with alternative groundcovers.
- Consider upgrading irrigation system to low water use rotary nozzles or drip emitters.



- Consider replacing mowed lawn with a lower maintenance and more environmentally friendly eco-turf or ornamental groundcovers in areas where active or informal play does not occur.
- Consider vine panels and green screens to help screen and soften the look of blank walls.

Bridge Planting Edge

- Maintain vegetation barriers to prevent public access to the bridge deck railings and freeway overlooks.
- Keep vegetation low between roadway and pedestrian path/trail. Taller shrubs may be considered along back edges
 of bridge planting areas. Where existing shrubs have overgrown their planting bed and/or are blocking views
 remove all vegetation and replace with lower growing shrub and groundcover varieties.
- Remove English Ivy groundcover from all planting areas and replace with alternative groundcovers.
- Where existing shrubs beds display declining health and/or bare ground within groundcover beds, remove all vegetation and replace with compost amended soil preparation and new shrubs and groundcovers.
- Consider low growing ornamental perennials and groundcovers to provide greater color, texture and visual interest for the high visibility intersections and roadway edges.
- Consider painting existing concrete planter boxes to compliment surrounding plantings.
- Consider enhanced architectural planters in lieu of the existing square concrete planter boxes.
- Consider upgrading irrigation system to low water use rotary nozzles or drip emitters.





Remove all existing vegetation and improve soil with scoop and dump method.

Forested Edge Off the Lid

- Where existing shrubs have overgrown their planting bed and/or are blocking views into the park, remove and replace shrubs with lower growing shrub varieties.
- Remove English Ivy groundcover from all planting areas and replace with alternative groundcovers.
- In native conifer forest, selectively thin/ remove trees to encourage understory plant growth. Remove English Ivy and replace with compost amended soil preparation and native shrubs and groundcovers to enhance the native forest environment.
- Consider native plants and habitat enhancements within the forest understory planting areas to encourage wildlife and pollinators.



Trail Corridor

- Where existing shrubs have overgrown their planting bed and/or are blocking views into the park, remove and replace shrubs with lower growing shrub varieties.
- Remove English Ivy groundcover from all planting areas and replace with alternative groundcovers.
- Consider native plants and habitat enhancements within understory planting areas to encourage wildlife and pollinators.
- Provide minimum 2-foot wide shoulders along trail edges clear of all lateral obstructions, including shrubs and groundcovers.
- Cut tree roots and install root barrier along edges of paving.
- Keep shrubs and groundcovers low up to 2-feet maximum height to provide clear sight lines along the trail corridor at curves and roadway crossings.



l l	Item 1.
APPENDIX C	
ARBORIST NOTES	
ANDONISTINOTES	

Arboricultural Consulting

ARBORIST NOTES

DATE: December 30, 2018

SUBJECT: Mercer Island I 90 Lid Landscape

Vegetation Condition and Recommendations

Redline Map Notes

FOR: HBB Landscape Architecture

Attn: Merit Oviir

215 Westlake Avenue North Seattle, Washington 98109-5217

FROM: Urban Forestry Services, Inc.

Anna Marie Heckman

ISA Board Certified Master Arborist® #PN-6153B,

ISA Tree Risk Assessment Qualified

Map 1 Notes



1. Forest Edge Off Lid -

Existing: Douglas fir, *Pseudotsuga menziesii* and Western red cedar *Thuja plicata* are 10-15 ft apart. English ivy, *Hedera helix* and Blackberry understory Rubus armeniacus.

Recommendation: Crown raise trees in forest. Slowly thin forest over a 5-year span to retain trees at 30' spacing. Remove dying cedar trees. Remove invasive species. Add wood chip mulch for soil protection and restoration.



Forest Setting on Edge of Lid - Soil sample was taken for texture analysis.

Existing: Soils are gravely sand with large round rocks. Original specifications called for compost mix into subgrade on site.

Recommendation: Replenish soil nutrients in forest with tub grind or arborist wood chips to assist with drought tolerance and weed suppression.



2. Trail Corridor – Landscape trees

Existing: Green ash, *Fraxinus pensylvanica*, Amur maple, *Acer ginnala*, planted linearly 20 feet apart and less than 10 ft from the wall. English ivy and landscape shrub understory.

15119 McLean Road Mount Vernon, WA 98273

> Office: 360.428.5810 Fax: 360.428.1822 Cell: 360.770.9921

Recommendation: Trees should be replaced when landscape areas are renovated. Investment in tree pruning for structure is not worthy for these specimens. Soils should be rejuvenated for deeper root growth when landscape is replaced.

Park Setting on Lid - Soil sampled from landscape area for nutrient analysis.

Existing: Soils were compacted, sandy and had extensive fibrous root mat through the top inch. Soil organic matter and nitrogen levels are low.

Recommendation: Add steer manure and biochar to landscape soils to improve microbial soil conditions.





Photo 1. Trees along the trail corridor within a landscape edge are drought stressed. Some trees require removal. Many require structural pruning and soil enhancement.



3. Park Setting on Lid - Trees in lawn area

Existing: Green ash, and Norway maple, *Acer platanoides*, spaced 20 ft apart. Trees have very small soil protection rings and shallow root systems. Shallow roots are being damaged by mowing operations. In general trees in the lawn areas are in better health than those in the landscape areas. Watering cycles, plant competition, and soil vegetation cover may explain some of these differences.

Recommendation: Structural and crown raise trees. Increase soil protection ring size to incorporate groups of trees and reduce mowing in circles. Reduce soil compaction with an air spade and add arborists wood chips to tree rings.





Photo 2. Trees in lawn areas adjacent to the bike path are larger and healthier than those in the landscape. Soil compaction and shallow roots are evident. Trees should be crown raised and structurally pruned.





Photo 3. Trees growing along the edge of the base of lid walls are tall enough to block valuable views from the park. Removing trees or crown raising will impact the screening for neighbors adjacent to the wall. Thin trees and replant to create multiple size canopies along the wall and window prune remaining tall trees for the view over the top of the wall.



4. Park Setting on Lid — Trees in Landscape and Trees in Lawn

Existing: Norway maple, red maple, Amur maple. Trees have very small internode growth some dieback in the crown. Root exposure is being impacted by mowing operations in lawn and are not covered in mulch in landscape.

Recommendation: Structural prune. Increase tree ring size to squares in lawns along road or create a planting strip to reduce mowing in circles. Reduce soil compaction with an air spade and add arborist wood chips.

\oplus

Park Setting on Lid – Soil sample from lawn taken for nutrient analysis.

Existing: Soil was higher in nitrogen and in organic levels than other soil samples on the lid. Levels are still below desired rates.

Recommendation: Lawn recommendations to improve tree root growth are to water deeper around trees and increase tree ring size in areas where lawns are not growing well. Add arborist wood chip or other wood chip mulch to tree rings to improve soil compaction.



Park Setting on Lid - Soil sampled from landscape area for structural analysis

Existing: Soil was taken under ivy cover. Texture is sandy and was unusually dry given the recent wet weather.

Recommendation: Soil structure may not be readily improved other than by adding compost or biochar to decrease density. If sand size is not diverse, compaction is highly possible.





Photo 4. Extreme drought conditions are apparent in some irrigated landscape areas indicating a need for increased funding for irrigation maintenance and adjustments through the season.



Photo 5. Trees surrounding play areas have some dieback and require structural pruning and crown cleaning.





Photo 6. The health of many trees throughout the trail corridor is poor. Landscape soil improvements to improve water retention and reduce temperature fluctuation may improve health. Extensive pruning to thin, improve structure and raise crowns can be conducted to improve visibility in trail junctions.



5. Trail Corridor on lid – Trees in Landscape and Trees in Lawn

Existing: Norway maple, red maple, *Acer rubrum*, Amur maple, Katsura, *Cercidiphyllum japonicum*, and flowering dogwood *Cornus florida*.

Trees have very small canopy internode growth. Some areas have greater drought signs with full areas of shrub and tree die back. Dieback seems to be more site specific than species specific along the trail corridors. Many dogwood trees in the sun are dead. Nearly all the Amur maples are overgrown with extensive crown dieback on the interior.

Soil within the tree root zones are bare and compacted. Roots are highly visible on the surface. Some trees have roots growing into and buckling the pavement of the bike trail.

Recommendation: Remove dead trees and renovate soils in large landscape areas prior to replacing. Where roots are lifting the bike trail, grind roots off (sever) at edge of trail and install root barrier when trail is repaved. Many trees are planted closer than 3 feet from trail. Install future plantings further from trail when possible to allow more root growing space. Improve soil conditions for greater root space for trees in landscape by adding surface compost and arborist wood chips.

Conduct an irrigation coverage audit in mid-summer when plants are full grown to provide information relevant for seasonal adjustments in watering due to plant growth. Irrigation zone spray/soak cycles may require assessment to water deeply without surface runoff in compacted soil areas.







Photo point 7. This is a low maintenance natural area to the east of the vents. This landscape roof top garden is weedy and in very poor condition. The whole area can be removed and replaced.



6. Forest Setting on Edge of Lid

Existing: Douglas fir and Western red cedar plantation. 8-16 ft apart. English ivy understory. Trees are crown raised for under canopy visibility. Cedar trees are dying, and Douglas fir show poor canopy growth. Trees on the inner portion of the forest area are tall and thin with low crown ratios. Diameters range from 8-10 inches. Edge trees are larger in diameter (12-15 inches) and have healthier unevenly distributed crowns. A tree core from a suppressed Douglas fir shows consistent very slow tree ring growth indicating long term poor site conditions.

Recommendation: Remove ivy and add hog fuel or arborist wood chips. Slowly thin forest over a 5-year span to retain trees at 30' spacing. Remove dying cedar trees. Remove bark beetle infested Douglas fir trees before they fully die. Replant forest areas as openings expand to maintain a rotation of multi-story conifer forest to provide sound and visual barriers between neighborhoods, parks, freeways, and walls.





Photo 8. This is a forest area on edge of the lid. Trees in this area have been crown cleaned to allow visibility under the canopy. Trees in the center of the planting have low crown ratios and many are suffering from bark beetle damage.

Map 3 Notes



7. Trail corridor on lid – Trees in Lawn and landscape and forest edge.

Existing: Red oak, *Quercus rubra*, Norway maple, western red cedar, arborvitae. Soils are very compacted, in high use area and lawn is not growing well under tree canopies. Tree roots are shallow and impacting trail.

Recommendation: Trees in lawns adjacent to trail may be converted to planter strips to decrease mowing maintenance and protect highly trampled soils. Continual addition of arborist wood chip mulch will prevent further damage. Trees planted between the retaining wall and trail should be small to medium columnar trees to cover the wall and not require pruning for clearance. Crown raise trees along bike trail along forest edges.





Photo 9. Trees in a lawn adjacent to the trail corridor are on the edge of a steep hill side. The soil compaction and poor grass cover make this area difficult to maintain as a lawn.



8. Park maintenance area off lid.

Existing: Blackberry covers much of this non maintained natural area. This area has potential to add to the cities tree canopy goals and provide greater use for maintenance operations. Currently it is a source of weeds to neighbors and the adjacent park. Recommendation: Remove blackberry from this area and convert to grass. This landscape could be used as a staging area for wood chips or ivy piles and a holding nursery for replacement plants and volunteer resources for the lid.





Photo 10. Where English ivy has been removed, shallow roots are exposed in planted conifer forest area. Invasive removal and the addition of wood chip mulch or hog fuel in these areas will significantly improve forest health conditions.



9. Park Setting on Lid - Low Maintenance Natural Area.

Existing: Black cottonwood, *Populous balsamifera*; Western red cedar, Douglas fir, Norway maple, Big leaf maple *Acer macrophylum*; Deodoadar cedar, *Cedrus deodora*; Pacific Madrone, *Arbutus menziesii*; strawberry tree, *Arbutus unedo*; pear, *Pyrus calleryana*. Many species such as the black cottonwood and the random madrone look to be naturally established and some trees look to be random additions into these areas after landscape renovations were complete.

Cedar trees are dead and Black cottonwood are a high risk to have along the freeway. Summer branch drop, and poor structure lend them to breaking in low storm conditions. Trees in this landscape do not look groomed or maintained.

Recommendation: Remove cedars and black cottonwood trees. Replace with another species. Soils may benefit from compost and wood chip enhancements. Trees and shrubs should be pruned for visibility throughout but retain the noise and large-scale visual blocking of the freeway. Pruning techniques should maintain the natural area look





Photo 11. Park setting on lid. This natural area along edge of freeway should have cottonwood trees and dead trees removed. vegetation should be pruned and thinned to open for greater visibility.





Photo 12. Trail Corridor with oak trees in a lawn area to the left and trees growing above the wall to the right.

No photos or site observations were recorded for Map 4

Map 5 Notes



10. **Park setting off lid** – Trees in landscape, in containers and in lawn.

Existing: Flowering pear, *Pyrus calleryana*, sweet gum, *Liquidambar styraciflua*, Austrian pine, *Pinus nigra*, columnar beech, *Fagus sylvatica var*. Norway maple, red oak, red maple, Douglas fir, western red cedar, giant sequoia, *Sequoiadendron giganticum*. Trees in this area are in reasonable health and have greater species diversity than what is found on the lid. The pears in the landscape bed have grown large for their species and have not shown signs of branch failure. Soil compaction and shallow root issues do not seem dramatically different to those on the lid. Cedars in this area are in decline.

Recommendation: All trees in this area require structural pruning. Tree wells in the lawns can be increased and arborist wood chip mulch can be used to enhance soil. Current wood chip mulch applications should be pulled away from trunks to follow current best management practices for tree health. Trees along the freeway wall can be pruned for mall scale visibility into the landscaping while retaining sound and large scale visibility barrier. Dead and dying cedars should be removed from the site.



Soil sample Park setting off lid - Sample was taken from a lawn area for nutrient analysis. Existing: Soil texture was a similar high sand content consistency to samples taken on the lid. Nutrient analysis was also like those on the lid where nitrogen and organic carbon were slightly higher than samples taken outside the lawn areas.

Recommendation: As with the other soil samples, increasing organic content and nitrogen in the soil is necessary prior to managing other nutrient issues.





Photo point 13. Pears in the landscape area are large for their species. Landscape beds and lawn areas have similar issues to those found on the lid. High use, soil compaction and low soil organics impact planting areas. Cedar trees along forest plantation are dead.

No photos or site observations were recorded on Map 6

Map 7 Notes







Photo point 14. These examples of trees on and adjacent to a Bridge Planting Edge show major health issues. Dead trees should be removed.



11. Forest Setting off Lid.

Existing: Big leaf maple, western red cedar, Douglas fir, western hemlock This site is just outside the area impacted by freeway construction. This forest area has greater species diversity. The trees are older, larger and spaced further apart. A tree core shows tight ring growth similar to that found on the Forested lid edge. Cedar and hemlock trees are suffering in this area. Soils are varied with significant organic layer accumulation where ivy was removed.

Recommendation: Remove English ivy and blackberry. Plant mid story canopy and forest edge species along forest edge near freeway to help retain interior forest health. Monitor trees for continued decline and remove if they become a high risk.





Photo 15. Forest site off lid. This mature forest adjacent to the freeway is older than those on the freeway lid and along the wall edges. Similar health and invasive species issues impact this area.

Map 8 Notes



12. Forest Setting off lid.

Existing: Black cottonwood, Red alder, Pacific Madrone, *Arbutus menziesii*, Deodar cedar, *Cedrus deodara*, western red cedar, Douglas fir. This area is adjacent to Site 11, but located within the construction impact area for the freeway. Forest is more open with greater number of edge species and deciduous trees. Soils are compacted near road access area. Many trees were not planted. This forest area is in poor condition with many dead and dying trees.

Recommendation: Invasive species removal and conifer planting is recommended in areas of healthy soil. Some impacted areas along the road edge should have mechanical soil decompaction and be renovated into a landscape edge.



13. Bridge Planting Edge.

Existing: Austrian pine, Green ash, cedar, Douglas fir, flowering pear. On the overpasses, Pines and ash trees are planted in cement boxes. Soil in many boxes has decreased to half the original volume. Some trees show signs of drought stress potentially caused by irrigation issues, soil temperature extremes, or by low soil volume. Some trees have outgrown the boxes and are leaning. In many areas the tree boxes are set in unusual patterns that make maintenance difficult.

Recommendation: Remove all dead and dying trees. place boxes in easy maintenance pattern (for mowing or ground cover weeding). Connect soils in planter boxes to those surrounding. Refill boxes with soil that will last longer (less compost). Tree replacements should consider a less broad and more even distribution canopy tree for greater stability.



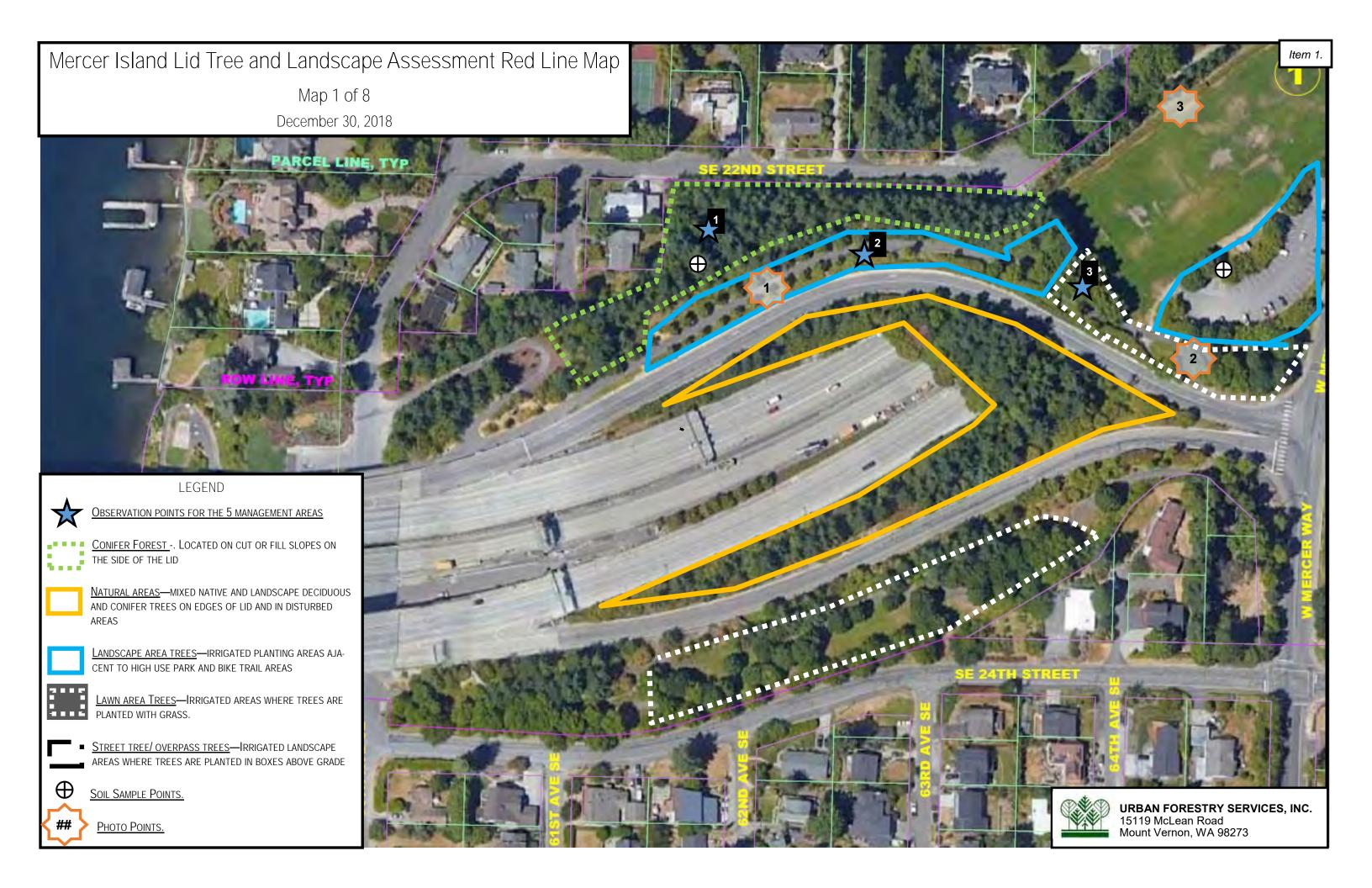


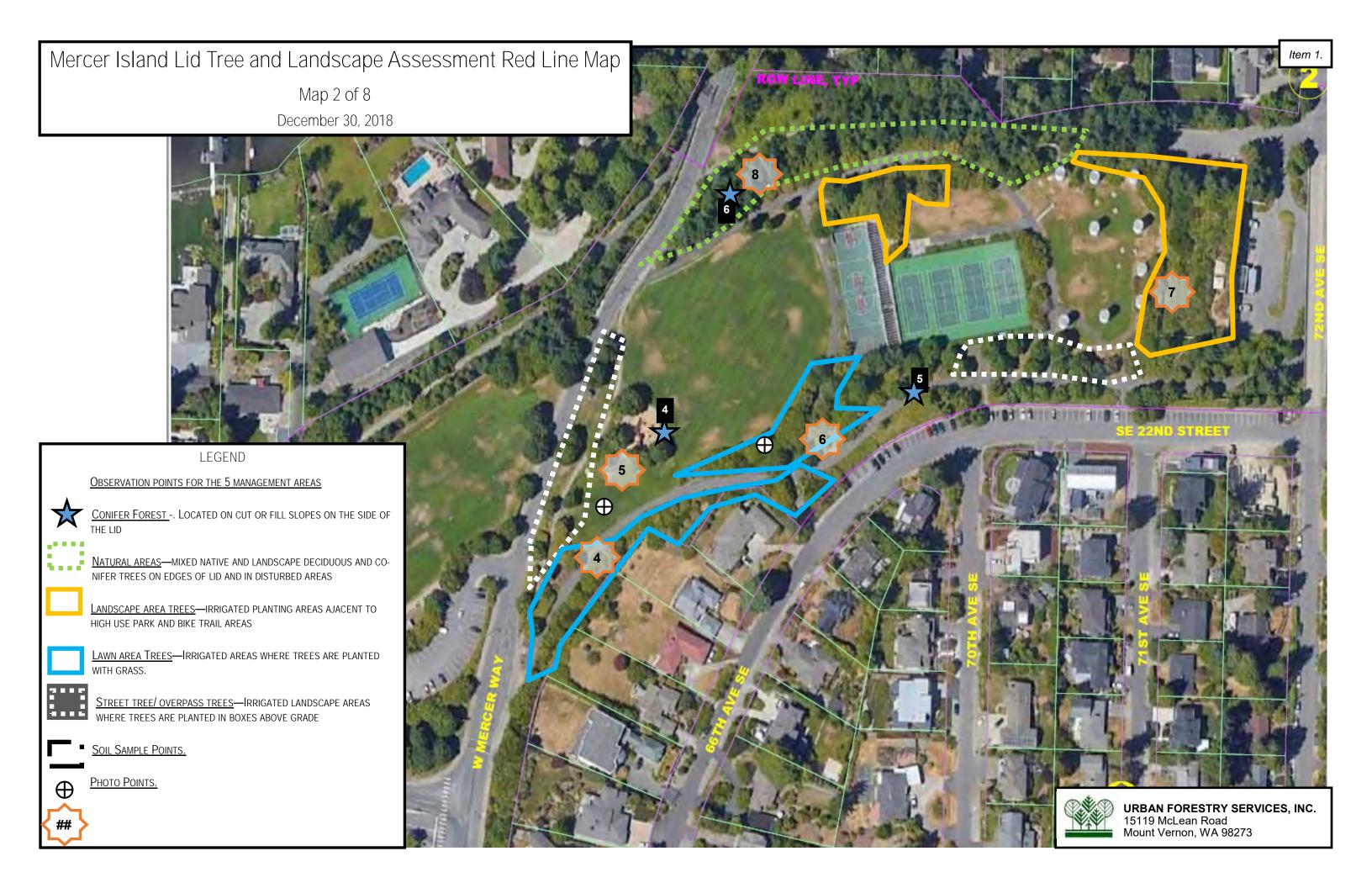
Photo 16. English ivy along bridge deck. Tree planter to the left has ample space for maintenance.





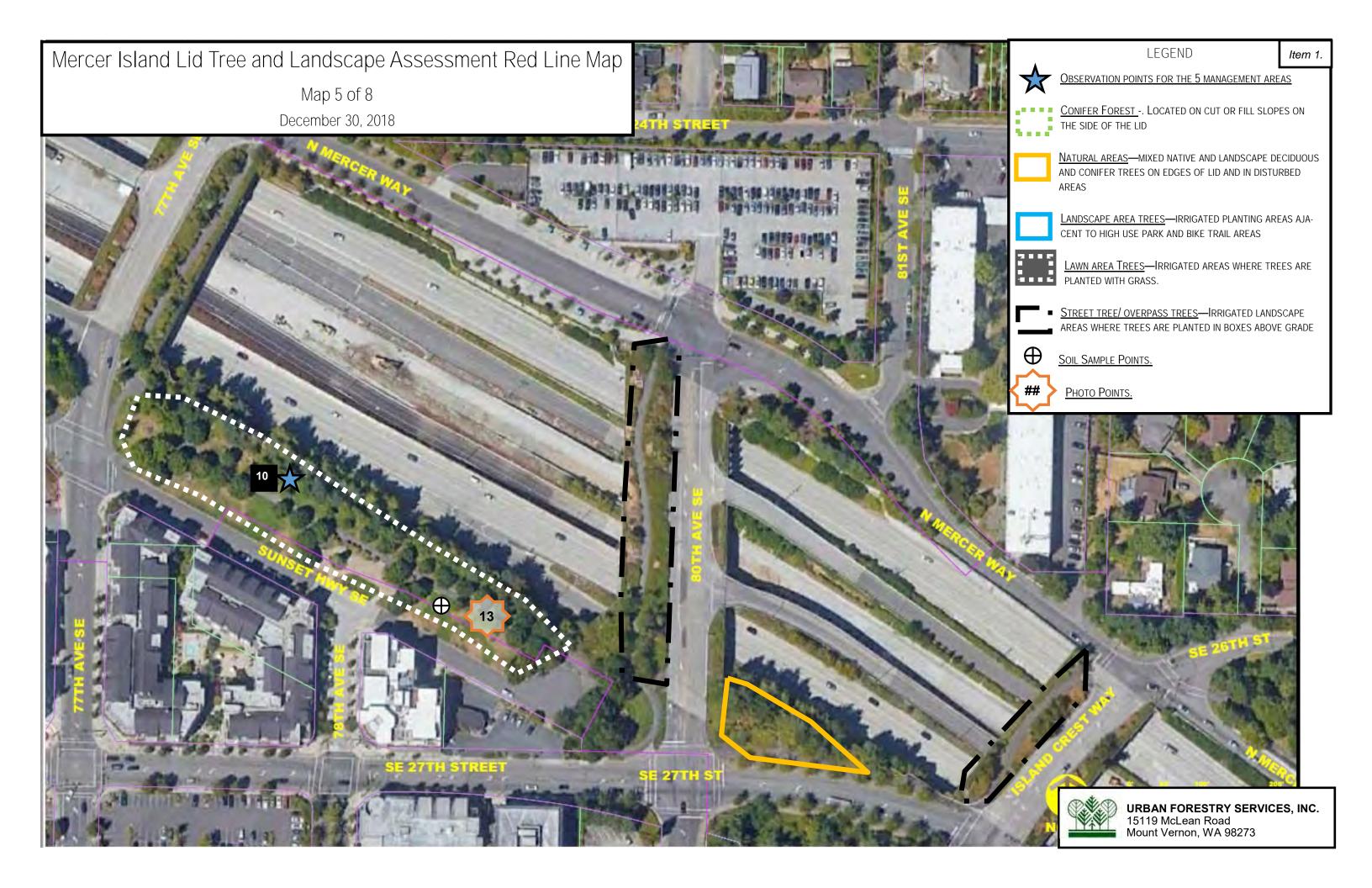
Photo 17. Trees in planter boxed require pruning. Some with uncorrected leans will require replacement.

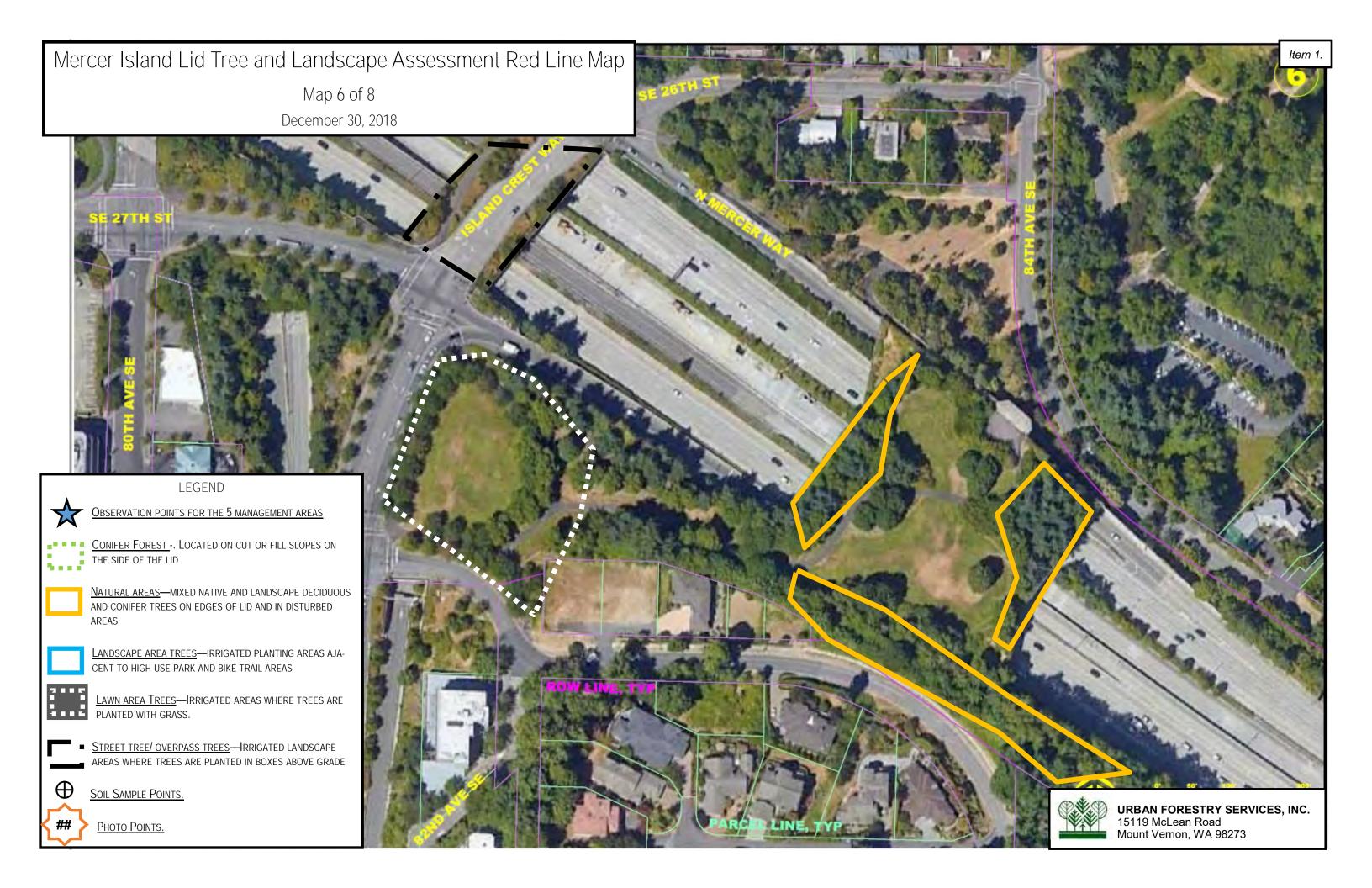


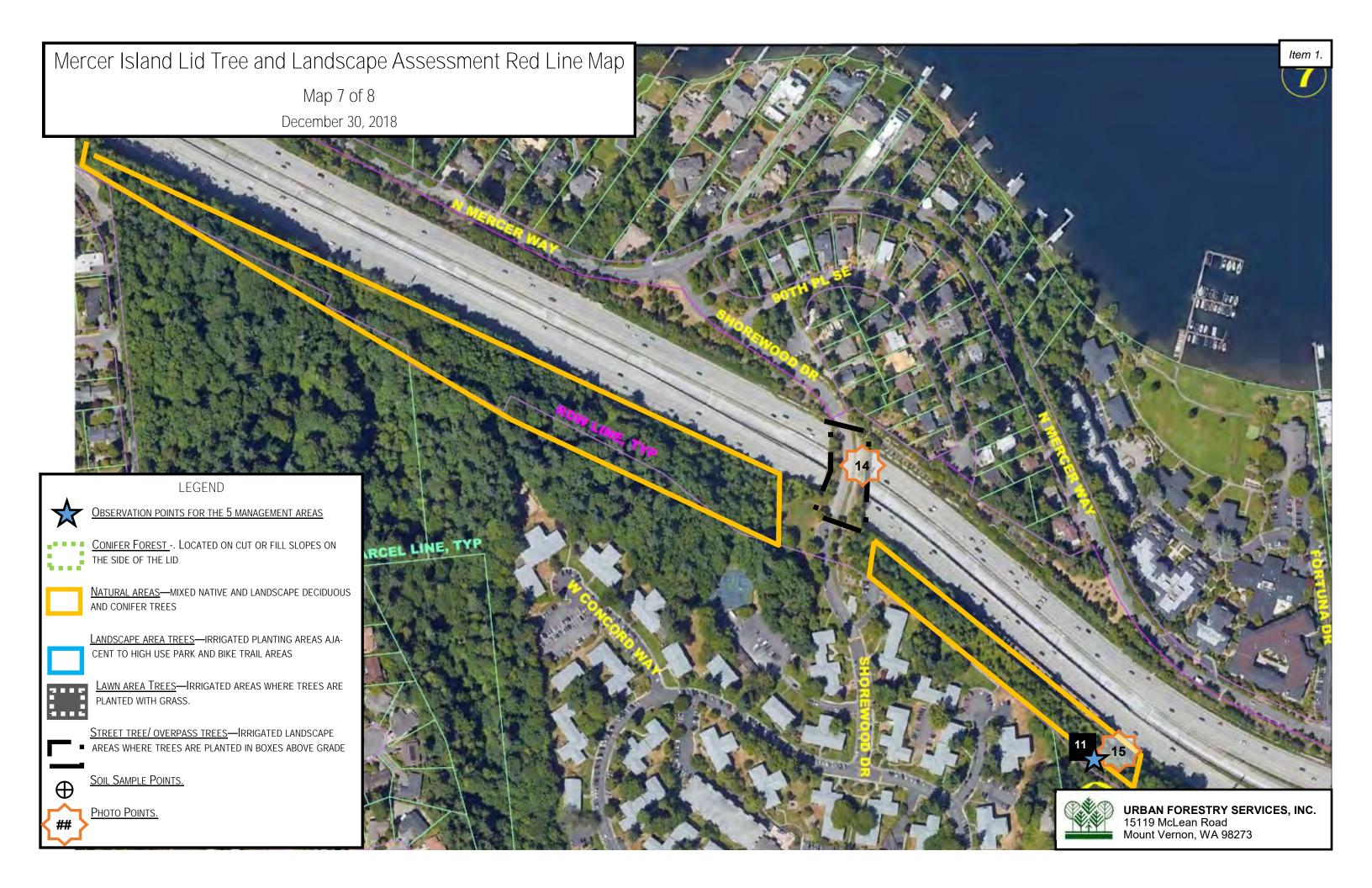














	Item 1.
APPENDIX D RECOMMENDED PLANT LIST	

Aubrey Davis Park Master Plan

Appendix D: Recommended Plant List

October 8, 2019

Туре	Species	Common name
Trees	Acer circinatum	Vine maple
	Acer griseum	Paper bark Maple
	Alnus rubra	Red alder
	Amelanchier alnifolia	Saskatoon serviceberry
	Arbutus unedo	Strawberry tree
	Cercis spp.	Redbud
	Clerodendrum trichotomum	Harlequin gloryblower
	Cornus mas	Cornelian cherry
	Cotinus coggygria	Smoketree
	Cotinus obovatus	American smoketree
	Ginkgo biloba	Maidenhair tree
	Gleditsia triacanthos	Honey locust
	Gymnocladus dioicus	Kentucky coffee tree
	Juniperus spp.	Juniper
	Koelreuteria paniculate	Golden rain tree
	Laerstroemia x fauriei	Crepe myrtle
	Laurus nobilis	Sweet bay
	Metasequoia glyptostroboides	Dawn redwood
	Parrotia persica	Persian ironwood
	Picea engelmanii	Engelmann spruce
	Pinus contorta	Shore pine
	Pinus strobus	White pine
	Pseudotsuga menziesii	Douglas fir
	Sorbus spp.	Mountain ash
	Styphnolobium japonicum	Japanese pagoda tree
	Quercus spp.	Oak tree
Shrubs	Arbutus unedo	Strawberry tree
	Abelia spp.	Abelia
	Berberis spp.	Barberry
	Buxus spp.	Boxwood
	Calluna vulgaris	Heather
	Caryopteris spp.	Blue mist shrub
	Ceanothus	California lilac
	Choisya ternata	Mexican orange
	Cistus spp.	Rockrose



1

Cotoneaster Cotoneaster spp. Elaeagnus spp. Silverberry Redclaws Escallonia spp. Euonymus japonicus Japanese spindletree Hardy fuschia Fuchsia magellanica Garrya elliptica Silk tassel bush Gaultheria shallon Salal Hebe spp. Hebe Holodiscus discolor Oceanspray Hydrangea quercifolia Oakleaf hydrangea Juniperus spp. Juniper Japanese kerria Kerria japonica Mahonia spp. Oregon grape Oemleria cerasiformis Indian plum Philadelphus spp. Mock orange Cheesewood Pittosporum spp. Potentilla spp. Cinquefoil Rhododendron Rhododendron spp. Sumac Rhus spp. Ribes sanguineum Red flowering currant Spiraea spp. Meadowsweet Symphoricarpos spp. Snowberry Vaccinium ovatum Evergreen huckleberry Viburnum tinus Laurustinus American cranberrybush Viburnum opulus var. americanum

Perennials

Achillea millefolium Yarrow Armeria maritima Sea pink Artemisia spp. Wormwood Aster spp. Aster Bergenia spp. Pigsqueak **Echinops** Globe thistle Euphorbia spp. Spurge Gaura spp. Beeblossom Cranesbill Geranium spp. Helianthemum spp. Sunrose Hemerocallis spp. Daylily Lavandula spp. Lavender Perovskia atriplicifolia Russian sage Rudbeckia Coneflower Salvia spp. Sage Wall germander Teucrium chamaedrys Kniphofia spp. Red hot poker



		nom n
Groundcover	Arctostaphylos uva-ursi Ceratostigma plumbaginoides Cornus alba Cornus sericea Corylus cornuta Iberis spp. Pachysandra terminalis Polygomum affine Sedum spp. Senecio spp. Zauschneria spp.	Kinnikinnick Blue leadwood White dogwood Red osier dogwood Beaked hazelnut Candytuft Japanese spurge Persicaria affinis Stonecrop Ragwort California fuschia
Grasses	Helictotrichon sempervirens Luzula spp. Miscanthus spp. Nassella tenuissima Phormium spp.	Blue oat grass Luzula Silvergrass Mexican feather grass New Zealand flax
Vines	Clematis montana Wisteria spp.	Anemone clematis Wisteria




	Item 1.
APPENDIX E	
SOIL TEST RESULTS & LOCATIONS	

























Item 1.

SOILTEST FARM CONSULTANTS - 11

2925 DRIGGS DR

Laboratory #:

Date Received: 9/24/2018

Grower: JIM HOWARD

Sampled By:

Moses Lake, WA 98837

S18-18583

Field: 1

Customer Account #:

Soil Test Results

Customer Sample ID:

Boron	DTPA	mg/kg	0.18	Est Sat Paste E.C. m.mhos/cm	0.10
Potassium	NH4OAc	mg/kg	69	E.C. 1:1 m.mhos/cm	0.04
Phosphorus	DIdy	ilig/kg	00	рп 1.1	5.0

Effervescence

Lbs/Acre

CaCl2 pH 4.7

3 Ammonium - N mg/kg 1.1 2.0 39 Organic Matter W.B. % ENR:

Depth inches		ite-N lbs/acre	Sulfate-S mg/kg	Moisture Inches
0 - 12	2.5	8	5	
Totals	2.5	8	5	
Sum of Te	sted N:	50 lbs	/acre N	

ma/ka Ρ В Zinc DTPA mg/kg 1.3 **DTPA** Manganese mg/kg 2.3 Copper **DTPA** mg/kg 0.9 Iron DTPA mg/kg 84 Calcium NH4OAc meg/100g 3.1 Magnesium NH4OAc meg/100g 1.4 NH4OAc meq/100g 0.06 Sodium Lime Req Tons/Acre 0.0 Buffer pH **SMP** 6.8 Cation Exchange CEC meq/100g 5.8 **Total Bases** NH4OAc meg/100g 4.7 **Base Saturation** NH4OAc 81.2 **ESP ESP** % 1.0

Other Tests:

Texture: 89.0 % Sand, 2.0 % Clay, 9.0 % Silt

Cation % of CEC: Ca = 53.9 Mg = 23.3 K = 3Na = 1

USDA TEXTURE - SAND

Interpretation Guide

Fertilizer recommendations for

of NATIVE PLANTING after

			Low	Medium	High	_
Nituosos	F0	lle e /e eue		1 1		40 lbs/s are of Nitrossa
Nitrogen	50	lbs/acre				40 lbs/acre of Nitrogen
Phosphorus	66	mg/kg				0 lbs/acre of P2O5
Potassium	69	mg/kg				55 lbs/acre of K2O
Sulfur	5	mg/kg				20 lbs/acre of Sulfur
Boron	0.18	mg/kg				1 lbs/acre of Boron
Zinc	1.3	mg/kg				0 lbs/acre of Zinc
Manganese	2.3	mg/kg				0 lbs/acre of Mn

We make every effort to provide an accurate analysis of your sample. For reasonable cause we will repeat tests, but because of factors beyond our control in sampling procedures and the inherent variability of soil, our liability is limited to the price of the tests. Recommendations are to be used as general guides and should be modified for specific field conditions and situations. Note: "u" indicates that the element was analyzed for but not detected





Soil Test Results



Item 1.

SOILTEST FARM CONSULTANTS - 11

DTPA

DTPA

SMP

NH4OAc

ESP

2925 DRIGGS DR

Date Received: 9/24/2018

2

6.0

Grower: JIM HOWARD Sampled By:

Moses Lake, WA 98837

Field:

1.7

142

4.1

1.1

0.0

6.9

8.4

5.5

65.0

0.8

0.07

Laboratory #: S18-18584

Customer Account #:

Customer Sample ID:

Phosphorus	Bray	mg/kg	11	рн 1:1
Potassium	NH4OAc	mg/kg	61	E.C. 1:1
Boron	DTPA	mg/kg	0.33	Est Sat Paste E.
Zinc	DTPA	mg/kg	2.1	Effervescence
Manganese	DTPA	mg/kg	1.5	

mg/kg

mg/kg

Tons/Acre

meq/100g

%

NH4OAc meg/100g

NH4OAc meg/100g

NH4OAc meq/100g

NH4OAc meg/100g

E.C. 1:1 m.mhos/cm 0.11 Est Sat Paste E.C. m.mhos/cm 0.29

Lbs/Acre

CaCl2 pH 5.3

Ammonium - N mg/kg 1.9 6 Organic Matter W.B. % 2.6 ENR: 51

Depth inches		te-N lbs/acre	Sulfate-S mg/kg	Moisture Inches	
0 - 12	8.0	26	11		
Totals	8.0	26	11	-	
Sum of Tested N: 83 lbs/acre N					

Other Tests:

ESP

Total Bases

Base Saturation

Copper

Calcium

Sodium Lime Rea

Buffer pH

Magnesium

Iron

Texture: 88.0 % Sand, 2.0 % Clay, 10.0 % Silt

Cation % of CEC: Ca = 49 Mg = 13.3 Na = 0.8 K = 1.9

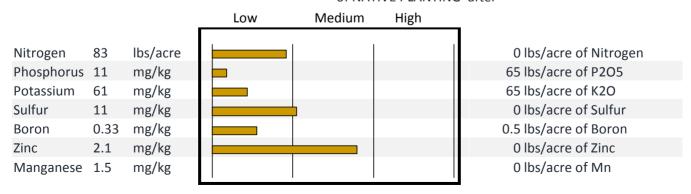
USDA TEXTURE - SAND

Cation Exchange CEC

Interpretation Guide

Fertilizer recommendations for

of NATIVE PLANTING after



We make every effort to provide an accurate analysis of your sample. For reasonable cause we will repeat tests, but because of factors beyond our control in sampling procedures and the inherent variability of soil, our liability is limited to the price of the tests. Recommendations are to be used as general guides and should be modified for specific field conditions and situations. Note: "u" indicates that the element was analyzed for but not detected







CaCl2 pH 4.9

Item 1.

SOILTEST FARM CONSULTANTS - 11

2925 DRIGGS DR

Date Received: 9/24/2018

Grower: JIM HOWARD

Sampled By:

Moses Lake, WA 98837

Laboratory #: \$18-18585

Field: 3

Customer Account #:

m.mhos/cm

Soil Test Results Customer Sample ID:

pH 1:1

E.C. 1:1

			2011
Phosphorus	Bray	mg/kg	47
Potassium	NH4OAc	mg/kg	150
Boron	DTPA	mg/kg	0.17
Zinc	DTPA	mg/kg	1.7
Manganese	DTPA	mg/kg	3.3
Copper	DTPA	mg/kg	1.0
Iron	DTPA	mg/kg	80
Calcium	NH4OAc	meq/100g	2.7
Magnesium	NH4OAc	meq/100g	0.9
Sodium	NH4OAc	meq/100g	0.05
Lime Req		Tons/Acre	0.0
Buffer pH	SMP		6.8
Cation Exchange	CEC	meq/100g	5.5
Total Bases	NH4OAc	meq/100g	4.0
Base Saturation	NH4OAc	%	73.3
ESP	ESP	%	0.9

Est Sat Paste E.C. m.n	nnos/cm	0.26		
Effervescence			Lbs	/Acre
Ammonium - N	mg/kg	1.0		3
Organic Matter W.B.	%	1.3	ENR:	26

5.3

0.10

Depth	Nitrate-N		Sulfate-S	Moisture	
inches	mg/kg lbs/acre		mg/kg	Inches	
0 - 12	8.4 27		6		
Totals	8.4	27	6		
Sum of Te	ested N:	56 lbs	/acre N		

Other Tests:

Texture: 88.0 % Sand, 2.0 % Clay, 10.0 % Silt

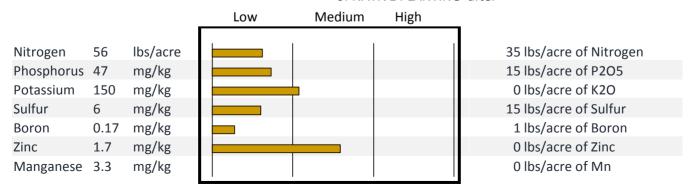
Cation % of CEC: Ca = 49.2 Mg = 16.2 Na = 0.9 K = 7

USDA TEXTURE - SAND

Interpretation Guide

Fertilizer recommendations for

of NATIVE PLANTING after



We make every effort to provide an accurate analysis of your sample. For reasonable cause we will repeat tests, but because of factors beyond our control in sampling procedures and the inherent variability of soil, our liability is limited to the price of the tests. Recommendations are to be used as general guides and should be modified for specific field conditions and situations. Note: "u" indicates that the element was analyzed for but not detected







CaCl2 pH 5.3

Item 1.

SOILTEST FARM CONSULTANTS - 11

2925 DRIGGS DR

Date Received: 9/24/2018

Grower: JIM HOWARD

Sampled By:

Est Sat Paste E.C. m.mhos/cm

Moses Lake, WA 98837

Field: 4

Laboratory #: S18-18586

Customer Account #: **Customer Sample ID:**

m.mhos/cm

			Soi	l Tes	t Results
Phosphorus	Bray	mg/kg	19		pH 1:1
Potassium	NH4OAc	mg/kg	45		E.C. 1:1
Boron	DTPA	mg/kg	0.08		Est Sat P
Zinc	DTPA	mg/kg	0.3		Efferveso
Manganese	DTPA	mg/kg	1.2		
Copper	DTPA	mg/kg	0.4		Ammoni
Iron	DTPA	mg/kg	31		Organic I
Calcium	NH4OAc	meq/100g	3.3		Depth
Magnesium	NH4OAc	meq/100g	1.4		inches
Sodium	NH4OAc	meq/100g	0.06		0 - 12
Lime Req		Tons/Acre	0.0		Totals
Buffer pH	SMP		7.2		Sum of 1
Cation Exchange	CEC	meq/100g	4.8		
Total Bases	NH4OAc	meq/100g	4.8		
Base Saturation	NH4OAc	%	100.7		
ESP	ESP	%	1.2		

Effervescence			<u>Lbs</u>	/Acre
Ammonium - N	mg/kg	0.7		2
Organic Matter W.B.	%	0.8	ENR:	16

6.3

0.13

0.34

Depth inches		ite-N lbs/acre	Sulfate-S mg/kg	Moisture Inches				
0 - 12	4.1 13		4					
Totals	4.1	13	4					
Sum of Tested N: 31 lbs/acre N								

Other Tests:

Texture: 93.0 % Sand, 1.0 % Clay, 6.0 % Silt

Cation % of CEC: Ca = 68.6 Mg = 28.5 K = 2.4Na = 1.2

USDA TEXTURE - SAND

Interpretation Guide

Fertilizer recommendations for

List Cost: \$78.00

of NATIVE PLANTING after

			Low	Medium	High	
Nitrogen	31	lbs/acre				55 lbs/acre of Nitrogen
Phosphorus Potassium	45	mg/kg mg/kg				60 lbs/acre of P2O5 75 lbs/acre of K2O
Sulfur	4 0.08	mg/kg mg/kg				20 lbs/acre of Sulfur 1 lbs/acre of Boron
Boron Zinc	0.08	mg/kg				4.5 lbs/acre of Zinc
Manganese	1.2	mg/kg				0 lbs/acre of Mn

We make every effort to provide an accurate analysis of your sample. For reasonable cause we will repeat tests, but because of factors beyond our control in sampling procedures and the inherent variability of soil, our liability is limited to the price of the tests. Recommendations are to be used as general guides and should be modified for specific field conditions and situations. Note: "u" indicates that the element was analyzed for but not detected







CaCl2 pH 4.8

ENR:

32

Item 1.

SOILTEST FARM CONSULTANTS - 11

2925 DRIGGS DR

Date Received: 9/24/2018

Grower: JIM HOWARD

Sampled By:

Moses Lake, WA 98837

Laboratory #: \$18-18587

Field: 5

Customer Account #:

m.mhos/cm

Soil Test Results Customer Sample ID:

Organic Matter W.B.

pH 1:1

E.C. 1:1

			Soil
Phosphorus	Bray	mg/kg	9
Potassium	NH4OAc	mg/kg	37
Boron	DTPA	mg/kg	0.21
Zinc	DTPA	mg/kg	2.1
Manganese	DTPA	mg/kg	2.1
Copper	DTPA	mg/kg	0.4
Iron	DTPA	mg/kg	101
Calcium	NH4OAc	meq/100g	1.1
Magnesium	NH4OAc	meq/100g	0.4
Sodium	NH4OAc	meq/100g	0.06
Lime Req		Tons/Acre	0.0
Buffer pH	SMP		7.1
Cation Exchange	CEC	meq/100g	4.2
Total Bases	NH4OAc	meq/100g	1.7
Base Saturation	NH4OAc	%	40.6
ESP	ESP	%	1.4
Other Tests			

Est Sat Paste E.C. m.m	nhos/cm	0.16	
Effervescence			Lbs/Acre
Ammonium - N	mg/kg	0.9	3

5.4

1.6

0.06

Depth inches	Nitrate-N mg/kg lbs/acre			Moisture Inches				
0 - 12	2.7 9		5					
Totals	2.7	9	5					
Sum of Tested N: 44 lbs/acre N								

Other Tests:

Texture: 93.0 % Sand, 2.0 % Clay, 5.0 % Silt

Cation % of CEC: Ca = 26.4 Mg = 10.5 Na = 1.4 K = 2.2

USDA TEXTURE - SAND

Interpretation Guide

Fertilizer recommendations for

of TURF after

			Lo	w	Medium	High	
Nitrogen	44	lbs/acre					80 lbs/acre of Nitrogen
Phosphorus	9	mg/kg		_			100 lbs/acre of P2O5
Potassium	37	mg/kg					115 lbs/acre of K2O
Sulfur	5	mg/kg					25 lbs/acre of Sulfur
Boron	0.21	mg/kg					1 lbs/acre of Boron
Zinc	2.1	mg/kg					0 lbs/acre of Zinc
Manganese	2.1	mg/kg					0 lbs/acre of Mn

We make every effort to provide an accurate analysis of your sample. For reasonable cause we will repeat tests, but because of factors beyond our control in sampling procedures and the inherent variability of soil, our liability is limited to the price of the tests. Recommendations are to be used as general guides and should be modified for specific field conditions and situations. Note: "u" indicates that the element was analyzed for but not detected







Item 1.

SOILTEST FARM CONSULTANTS - 11

2925 DRIGGS DR

Date Received: 9/24/2018

Grower: JIM HOWARD

Sampled By:

Moses Lake, WA 98837

Field:

Laboratory #: S18-18588 Customer Account #:

Soil Test Results

Customer Sample ID: CaCl2 pH 5.1

6

pH 1:1 6.0 E.C. 1:1 m.mhos/cm 0.04 Est Sat Paste E.C. m.mhos/cm 0.10

Effervescence

Lbs/Acre

5 Ammonium - N mg/kg 1.6 32 Organic Matter W.B. % 1.6 ENR:

Depth inches		te-N lbs/acre	Sulfate-S mg/kg	Moisture Inches			
0 - 12	1.2	4	5				
Totals	1.2	4	5				
Sum of Tested N: 41 lbs/acre N							

Phosphorus Bray mg/kg 12 Potassium NH4OAc mg/kg 73 Boron DTPA mg/kg 0.11 mg/kg Zinc DTPA 1.0 Manganese **DTPA** mg/kg 1.5 Copper **DTPA** mg/kg 0.6 Iron DTPA mg/kg 52 2.9 Calcium NH4OAc meg/100g Magnesium NH4OAc meg/100g 1.6 NH4OAc meq/100g 0.07 Sodium Lime Rea Tons/Acre 0.0 Buffer pH **SMP** 7.1 Cation Exchange CEC 5.7 meq/100g **Total Bases** NH4OAc meg/100g 4.7 **Base Saturation** NH4OAc 83.4 **ESP ESP** % 1.2

Other Tests:

Texture: 90.0 % Sand, 2.0 % Clay, 8.0 % Silt

Cation % of CEC: Ca = 50.5 Mg = 28.4 K = 3.3Na = 1.2

USDA TEXTURE - SAND

Interpretation Guide

Fertilizer recommendations for

of NATIVE PLANTING after

			Low	Medium	High	
Nitrogon	11	lbs/acre		1 1		50 lbs/acre of Nitrogen
Nitrogen Phosphorus	41 12	mg/kg				65 lbs/acre of P2O5
Potassium	73	mg/kg				55 lbs/acre of K2O
Sulfur	5	mg/kg				20 lbs/acre of Sulfur
Boron	0.11	mg/kg				1 lbs/acre of Boron
Zinc	1.0	mg/kg				0 lbs/acre of Zinc
Manganese	1.5	mg/kg				0 lbs/acre of Mn

We make every effort to provide an accurate analysis of your sample. For reasonable cause we will repeat tests, but because of factors beyond our control in sampling procedures and the inherent variability of soil, our liability is limited to the price of the tests. Recommendations are to be used as general guides and should be modified for specific field conditions and situations. Note: "u" indicates that the element was analyzed for but not detected

Anna Heckman Urban Forestry Services 15119 McLean Rd. Mt. Vernon, WA 98273

Lab.#9543

10-Jan-19

SUBJECT: SOIL SAMPLE FOR SIEVE ANALYSIS

SAMPLE IDENTIFICATION: Heckman #1 (Pit Run) - submitted 1/04/19

Results of Mechanical Analysis: Particle distribution report.

Sieve Series Analysis: 100% of material passed a 1 inch mesh; this material was then classified by particle size analysis as follows: Note: This organic composition of this material was less than 1% on a dry wt. basis.

MESH:	SIEVE SIZE	% PASSING	% Retained	CLASSIFICATION
	1/2 INCH	69.86	30.14	Rock
	1/4 INCH	47.85	22.01	Gravel
#18	1.00 mm	23.71	24.14	Very coarse sand/fine gravel
#35	500 microns	12.31	11.40	Coarse sand
#60	250 microns	6.31	6.00	Medium sand
#140	100 microns	2.47	3.84	Fine sand
#270	50 microns	1.30	1.17	Silt
#500	25 microns		1.30	clays

Recovery on testing: 99.95% With all calculations being on a dry weight basis.

This particle distribution report was determined using U.S. Standard Sieve Series.

William F. Black, Agronomist

Anna Heckman Urban Forestry Services 15119 McLean Rd. Mt. Vernon, WA 98273

Lab.#9543

10-Jan-19

SUBJECT: SOIL SAMPLE FOR SIEVE ANALYSIS

SAMPLE IDENTIFICATION: Heckman # 2A/2B - submitted 1/04/19

Results of Mechanical Analysis: Particle distribution report.

Sieve Series Analysis: 100% of material passed a 1/2 inch mesh; this material was then classified by particle size analysis as follows: Note: This material was mostly sandy silt with less than 2% organic matter on a dry wt. basis.

MESH:	SIEVE SIZE	% PASSING	% Retained	CLASSIFICATION
	1/4 INCH	97.61	2.39	Gravel
#18	1.00 mm	95.20	2.41	Very coarse sand/fine gravel
#35	500 microns	82.33	12.87	Coarse sand
#60	250 microns	33.73	48.60	Medium sand
#140	100 microns	4.76	28.97	Fine sand
#270	50 microns	1.25	3.51	Silt
#500	25 microns		1.25	clays

Recovery on testing: 99.92% With all calculations being on a dry weight basis.

This particle distribution report was determined using U.S. Standard Sieve Series.

William F. Black, Agronomist

	Item 1.
APPENDIX F	
BOLLARD STUDY	





BOLLARD RECOMMENDATIONS MEMO

Mercer Island I-90 Trail Project

October 31, 2016

PURPOSE

The purpose of this memo is to document a study of the existing bollards currently located within the Mercer Island portion of the I-90 Trail, and provide recommendations for alterations to those bollards as needed. The study presented herein represents an applied analysis based on the bollard guidance concepts provided in the "Decision Guidelines for Bollards" technical memo.

Introduction

The I-90 Trail is a regional trail that was originally built by the Washington State Department of Transportation (WSDOT) with the support of multiple partners, including the City of Mercer Island. As it crosses the island, the trail generally parallels I-90, with portions of the trail following City streets, and some areas of the trail passing through several parks on the island. The trail is typically built as a smooth paved sidepath¹, with a width to accommodate different users and reduce user conflicts, though there are segments that exist on sidewalks as well.

At most street crossings and other access points to the trail, square wooden bollards were placed across the trail in order to control motorized vehicle access. These bollards are typically placed in groups of three, with one bollard on either edge of the paved trail and one in the middle, arranged perpendicularly across the trail, though some variations on this pattern do exist. Some of the original bollards have had reflective materials attached and/or have been painted white to increase visibility of the bollards.

_

¹ The terms "sidepath", "shared use path", and "sidewalk" are used in this memo to designate different forms that the I-90 Trail takes as it crosses Mercer Island. The term "sidewalk" is used in its commonly-recognizable form, identifying paved walkways immediately adjacent a roadway, while the term "sidepath" refers to a paved pathway whose alignment parallels a roadway but is physically separated from the roadway, either by barrier, lateral offset, or both. The term "shared use path" denotes any pathway that is formally designated for both wheeled and foot traffic, which can take the form of either a sidepath, a sidewalk, or a pathway that is independent of any roadway alignment. The term "trail" typically is used only for its generic meaning in this memo and does not indicate a specific physical form.

Since the time when the original I-90 Trail was constructed, the standard of practice and guidance related to bollard usage on trails has evolved. While bollards were typically installed as a matter of course during that time period, with little to no evaluative analysis involved, current practice is to limit the use of bollards to those locations where they serve an identifiable purpose.

The project team evaluated current published national and state bollard guidance, along with additional pertinent rules and best practice considerations, and developed guidance to govern the application and placement of bollards on the I-90 Trail across Mercer Island. That guidance was provided in a technical memo titled "Decision Guidelines for Bollards", attached as Appendix A.

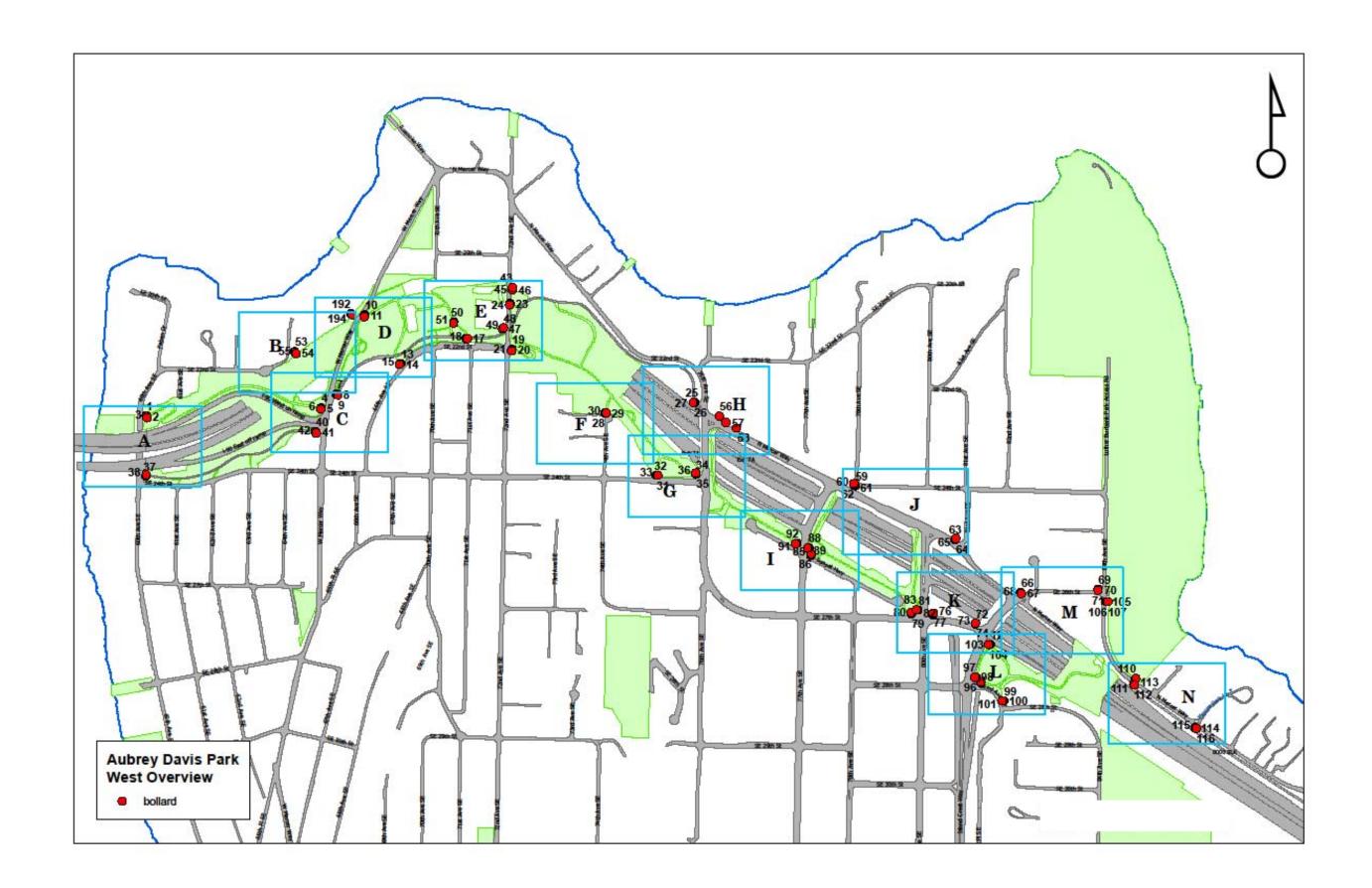
As discussed in the technical memo, the fundamental decision regarding the use of bollards is whether a bollard should or should not be placed at any given location. Based on current guidance and best practices, bollards should only be considered for use at locations where there is a demonstrable need for bollards to be employed. A demonstrable need would include a documented history of unauthorized intrusion at a given access point, or an identifiable characteristic of a particular location that could cause a driver to misinterpret a trail access point as a motor vehicle roadway.

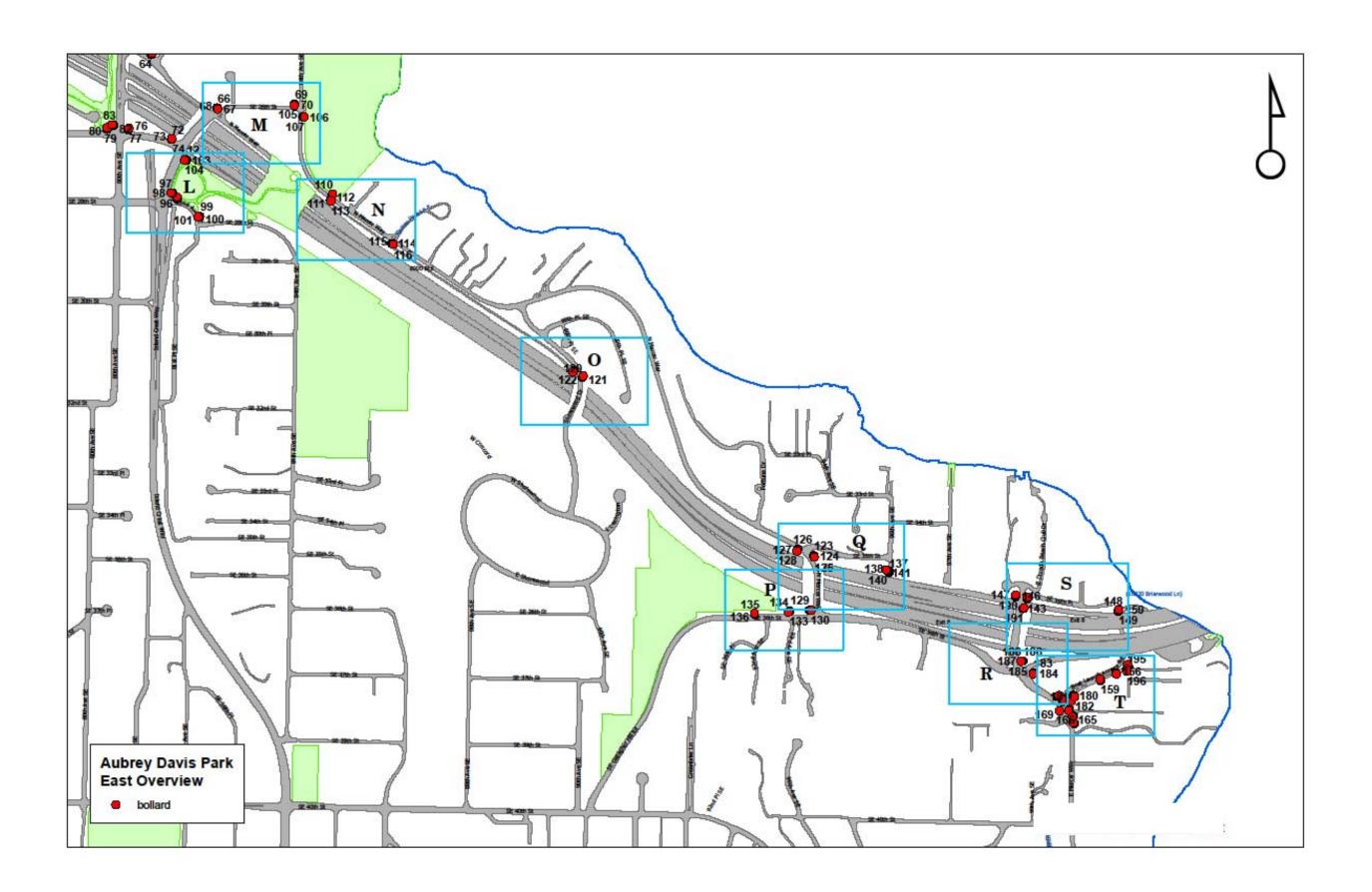
This memo presents an analysis of all bollards currently located along the I-90 corridor across Mercer Island. The analysis includes the results of a field review of each bollard and bollard group, as well as recommendations for treatment of each bollard based on applying the guidance from the "Decision Guidelines for Bollards" technical memo.

REVIEW OF EXISTING BOLLARDS

The project team performed a review of all bollards along the I-90 corridor across Mercer Island. The Mercer Island Parks Department has created a bollard inventory and atlas for all bollards located along the various trails and pathways that follow I-90 across Mercer Island. The City's atlas is attached as Appendix B; an additional bollard group numbering system has also been added to the City's atlas to assist in identifying the bollards.

Mercer Island's bollard atlas was used as a basis for tracking the bollard review and subsequent recommendations in order to maintain consistency with the City's current bollard tracking system. The bollard inventory map from the City's atlas is shown on the next two pages (also shown in Appendix B).





BOLLARD USE: PRESENCE VERSUS ABSENCE

As mentioned above and in the "Decision Guidelines for Bollards" tech memo, the primary consideration regarding the application of bollards is whether or not bollards should be employed at any given location. Because bollards by definition represent an obstruction in the pathway, they are not recommended for routine use. Bollards should only be used where there is a demonstrated need to address motor vehicle intrusion.

At many bollard locations across Mercer Island, the presence of bollards does not completely eliminate the possibility that a determined driver could drive onto the trail. At several locations there are opportunities for motor vehicles to easily access the trail either at the location of the bollards themselves or within a few hundred feet of a trail crossing. There is no documented history of repeated intentional vehicular intrusion at any location along the I-90 trail on Mercer Island, so none of the existing bollards meets that warrant to indicate use. As a result of these factors, the evaluation of the existing bollards focused primarily on the potential for accidental vehicular intrusion at each location.

Such evaluation consisted of reviewing the surrounding physical characteristics of each bollard location to reasonably determine the probability that a motor vehicle driver might mistake the trail for a roadway, and whether other features at the location would provide sufficient preventative measures to deter a driver from accidentally driving onto the trail.

For bollard locations where the probability of misinterpreting the trail as a roadway was identified as being low, the recommendation is to remove the bollards in order to eliminate the obstructions to trail users. If these locations also already include physical features that clearly deter drivers from accidentally driving onto the trail, then no further action is recommended. These existing features include such things as the presence of a sidewalk between the end of the trail and the roadway, curbing that clearly demarcates the trail separation from the roadway, or other similar features. If these locations do not include such features, then the recommendation includes suggestions to include design features other than bollards.

EXISTING BOLLARD FEATURES

The team evaluated all 196 bollards identified by the City along the I-90 corridor, which are arranged in 66 bollard groups. The team evaluated each bollard by reviewing photographs and mapping information provided by the City of Mercer Island, and location imagery available via Google Street View. Bollards that required more detailed observation were reviewed by on-site field review.

All of the existing bollards except one are of the square-section wood post type, typically measuring 8 inches square (8 inches by 8 inches) and approximately 32 inches tall. The majority of bollards were placed in groups, with the vast majority of groups consisting of 3 bollards. There are also several groups of bollards that have either 2 or 4 bollards. The typical bollard spacing is generally around 5 feet, measured between the near inside faces of adjacent posts, though this spacing varies. In some locations bollards that previously existed have been removed prior to this study (e.g. previous bollards have been removed in the pathway adjacent both bollard 57 and bollard 58).

In many instances the center bollard in bollard groups is removable in order to provide maintenance vehicle access when needed. The removable bollards are frequently set into a receiving square sleeve inset into the pavement, and are held in place by a simple padlock hasp. In other locations removable bollards are held in place by other methods. In most cases there are no locks used, so many removable

bollards are not locked in place. In most locations there are also no caps to cover the open receiving holes when these bollards are removed.

In most locations the center bollards, both removable and permanent, are set into a cast concrete footing approximately 2 feet in diameter if round (see photo), or approximately 2 feet square. The size and shape of these footings varies. Most bollards that are not in the center of a pathway are simply embedded into the soil or asphalt pavement, though some are also embedded in concrete footings. Those that appear to be embedded into the soil or pavement may also have concrete footings below ground.

In most locations there are no pavement markings accompanying the bollard installations. In some locations along the primary trail route there are white pavement stripes that lead into the center bollard of a bollard group. These stripes are single white stripes that lead into and terminate at the bollard.

In some locations along the primary trail route some bollards have had reflective materials added to them, and some bollards have been partially painted white.

Representative Removable **Bollard on Mercer Island**



Removable bollard (#60) in the center position of a group of bollards.

RECOMMENDATIONS FOR EXISTING BOLLARDS

As discussed above, bollards should only be used where there is a demonstrated need to address motor vehicle intrusion. Furthermore, as discussed in the "Decision Guidelines for Bollards" tech memo, bollards should never be used as a means to divert or slow path traffic. When it is not entirely clear whether to install a bollard at a location in question, it is better to err on the side of caution and not install a bollard.

Additionally, alternate methods of restricting motor vehicle access should be considered prior to any bollard use. Conventional alternate methods in lieu of bollards could include signage, landscaped medians, or targeted enforcement; however, other methods can be equally or more effective, which

might include special mountable curbing that can be easily crossed over by bicycle but provides a demarcation of a street/trail point of intersection, alternate pavement types (varying colors or textures), pavement markings, etc. to identify the beginning of a pathway.

In reviewing the existing bollards, the team found that at many locations the bollards' primary function is not strictly intrusion prevention, but is instead a treatment that indicates locations where the trail meets a roadway. The bollards may provide a visual cue to trail users to anticipate the roadway crossing. In some cases it appears that the bollards serve no specific purpose other than to perhaps maintain a consistent application of the bollard treatment to indicate the location or routing of the trail. This latter treatment appears in locations where the trail is part of the street sidewalk network, and in at least one location where the trail follows a maintenance access road for a short distance. At a number of locations bollards are placed at trail-to-trail intersections, well away from any motor vehicle access points.

For locations where the bollards' function is primarily to either demarcate the presence of a street or trail-to-trail intersection, or to assist trail users in identifying the trail routing, current state of the practice would suggest that the use of bollards is not a good method of performing either of those functions.

After completing the bollard review, the team found that at all locations where bollards are used within the paved trail corridor, there is either a very low possibility of accidental intrusion by cars, or there is an opportunity to use alternative methods of preventing intrusion other than by the use of bollards. The team found no locations within the paved trail corridor where bollards would be considered a necessity. There was one location where the bollards are not on the paved trail corridor and appear to have been placed to control access into an unpaved WSDOT maintenance access road (bollards 132 through 134).

The table on the following pages provides specific recommendations for each bollard and bollard group. As shown in the recommendation table, the team recommends removal of all bollards except for bollards 132, 133, and 134. In some locations the function of the removed bollards would potentially be replaced by alternate treatments such as pavement markings, additional signage, additional curbing, etc. However, in most cases the bollards can be removed with no further revisions needed other than to repair the pavement where the bollards were located.

For the few locations where alternate treatments are suggested, the team intended to address the two separate functions mentioned above, which were previously served by the bollards. The first function is to ensure that the connection point of a pathway would not accidentally be misinterpreted as a roadway connection by drivers passing along the connecting roadway. The second function is to ensure that users of the pathway (primarily cyclists) who are approaching the point of intersection are given warning that there is an intersection ahead. In each location where an alternative treatment was recommended, the intent was to address either one or the other of these two potential issues. All of the alternate treatments are intended to address both issues, but in general the "Alternate 2" treatment presents a stronger visual cue for addressing the first issue, while "Alternate 3" presents sufficient markings for addressing the second issue.

Representational figures of the potential alternate treatments are provided in Appendix C. Note that these figures are intended for discussion purposes only. Each location where an alternate treatment might be applied would require an individual design at a future time.

Γ					Т	T	7																	\Box					Τ	T	7		T		T	T			Ι	Γ	Γ	Γ					[Ιt	en	1 1	- /.
	NOTES	Add optional lane edge stripe ("No Motor Vehicles" sign already present)	Add optional lane edge stripe ("No Motor Vehicles" sign already present)	Add optional lane edge stripe ("No Motor Vehicles" sign already present)	At crosswalk	At crosswalk	At crosswalk	Trail entry behind sidewalk	No optional components necessary. Trail connects to back of sidewalk.	No optional components necessary. Trail connects to back of sidewalk.	No optional components necessary. Trail connects to back of sidewalk.	Trail entry behind sidewalk	Trail entry behind sidewalk	Trail entry behind sidewalk	Add optional lane edge stripe & "No Motor Vehicles" sign	Add optional lane edge stripe & "No Motor Vehicles" sign	Add optional lane edge stripe & "No Motor Vehicles" sign	Access from parking lot, "No Motor Vehicles" sign already present	Access from parking lot, "No Motor Vehides" sign already present	Access from parking lot, "No Motor Vehicles" sign already present	At crosswalk	At crosswalk	At crosswalk	Add optional lane edge stripe (dead end street)	Add optional lane edge stripe (dead end street)	Add optional lane edge stripe (dead end street)	No optional components necessary. Trail connects to back of sidewalk.	No optional components necessary. Trail connects to back of sidewalk.	No optional components necessary. Trail connects to back of sidewalk.	At crosswalk	At crosswalk	At Closswalk	Add optional lane edge stripe & "No Motor Vehicles" sign	Add optional lane edge stripe & "No Motor Vehicles" sign	At crosswalk	At crosswalk	At crosswalk	Install at trail connection past driveway. Add optional lane edge stripe & "No Motor Vehicles" sign	Install at trail connection past driveway. Add optional lane edge stripe & "No Motor Vehicles" sign	Install at trail connection past driveway. Add optional lane edge stripe & "No Motor Vehicles" sign	Install at trail connection past driveway. Add optional lane edge stripe & "No Motor Vehicles" sign	Add optional lane edge stripe ("No Motor Vehicles" sign already present)	Add optional lane edge stripe ("No Motor Vehicles" sign already present)	Add optional lane edge stripe ("No Motor Vehicles" sign already present)	Trail-to-trail connection	Trail to trail constant					
	REVIEW TYPE	Google Earth	Google Earth	Google Earth	Pictures and data from MI	Pictures and data from MI	Pictures and data from MI	Google Earth	Google Earth	Google Earth	Google Earth	Google Earth	Google Earth	Field visit	Field visit	Field visit	Field visit	Field visit	Field visit	Pictures and data from MI	Pictures and data from MI	Pictures and data from MI	Field visit	Field visit	Field visit	Google Earth	Google Earth	Google Earth	Pictures and data from MI	Pictures and data from MI	Pictures and data from Mil	Google Farth	Google Earth	Pictures and data from MI	Pictures and data from MI	Pictures and data from MI	Field visit	Field visit	Field visit	Field visit	Field visit	Field visit	Field visit	Google Earth	Const Park						
	RECOMMENDATION	Remove/replace with Alt. 2 treatment	Remove/replace with Alt. 2 treatment	Remove/replace with Alt. 2 treatment	Remove	Remove	Remove	Remove	Remove	Remove	Remove	Remove	Remove	Remove/replace with Alt. 3 treatment	Remove/replace with Alt. 3 treatment	temove/replace with Alt. 3 treatment	Remove	Remove	Remove	Remove/replace with Alt. 2 treatment	Remove/replace with Alt. 2 treatment	Remove/replace with Alt. 2 treatment	Remove	Remove	Remove	Remove	Remove	Remove	Remove/replace with Alt. 3 treatment	Remove/replace with Alt. 3 treatment	Remove/replace with Alt. 3 treatment	Remove	Remove	Demous/malace with Alt 2 treatment	emove/replace with Alt. 3 treatment	Remove/replace with Alt. 3 treatment	Remove	Remove	Remove	Remove/replace with Alt. 2 treatment	Remove/replace with Alt. 3 treatment	Remove/replace with Alt. 3 treatment	Remove/replace with Alt. 3 treatment	Remove	0						
***	PAGE	A R	A		T	T	T	υ Š	T	S	\neg			D R	D		E	В	E E	Т	T		╛	Т		╗	╗		T	T	П	Т	T		T	П	Т	ν Α Ν	Т	Г	C		E	E R	ER	ER	E	E E	╛		
	GROUP	1001	1001	1001	1002	1002	1002	1003	1003	1003	1004	1004	1004	1005	1005	1005	1006	1006	1006	1007	1007	1007	1008	1008	1008	1009	1009	1009	1010	1010	1010	1011	1011	1011	1012	1012	1012	1013	1013	1014	1014	1014	1015	1015	1015	1015	1016	1016	1016	1017	1 707
	NO.	1	2	3	4	2	9	_	_∞	თ	10	11	12	13	14	15	16	17	18	19	20	21	22	23	24	25	56	27	28	59	9	31	32	33	34	35	30 75	38	39	9	41	42	43	44	45	46	47	48	49	22	7.

																												Т	7				Т	\neg	Т		T	T	Τ	Τ				Γ	Γ	П	1	ter	n 1	1
NOTES	Trail-to-trail connection	Add optional lane edge stripe & "No Motor Vehicles" sign	Add optional lane edge stripe & "No Motor Vehicles" sign	Add optional lane edge stripe & "No Motor Vehicles" sign	Located along back edge of sidewalk, perform no identifiable function	Located along back edge of sidewalk, perform no identifiable function	Located along back edge of sidewalk, perform no identifiable function	Place standard lane edge stripe along edge of roadway through curve	Place standard lane edge stripe along edge of roadway through curve	Place standard lane edge stripe along edge of roadway through curve	Place standard lane edge stripe along edge of roadway through curve	Bollards located within sidewalk, perform no identifiable function	Bollards located within sidewalk, perform no identifiable function	Bollards located within sidewalk, perform no identifiable function	Bollards located within sidewalk, perform no identifiable function	Bollards located within sidewalk, perform no identifiable function	Bollards located within sidewalk, perform no identifiable function	Bollards located within sidewalk, perform no identifiable function	Bollards located within sidewalk, perform no identifiable function	Bollards located within sidewalk, perform no identifiable function	Bollards located within sidewalk, perform no identifiable function	Bollards located within sidewalk, perform no identifiable function	Bollards located within sidewalk, perform no identifiable function	At crosswalk	At crosswalk	At crosswalk	At crosswalk	At crosswalk	At crosswalk	At crosswalk	At crosswalk	At crosswalk	At crosswalk	At crosswalk	At crosswalk	Al crosswall	At crossials	At crosswalk	Atcosswalk	At crosswalk	At crosswalk	At crosswalk	Bollards located behind sidewalk	Bollards located behind sidewalk	Bollards located behind sidewalk	At crosswalk				
REVIEW TYPE	Google Earth	Field visit	Field visit	Field visit	Google Earth	Google Earth	Google Earth	Field visit	Field visit	Field visit	Field visit	Pictures and data from MI	Pictures and data from MI	Pictures and data from MI	Field visit	Field visit	Field visit	Pictures and data from MI	Pictures and data from MI	Pictures and data from MI	Pictures and data from MI	Pictures and data from MI	Pictures and data from MI	Pictures and data from M	Pictures and data from MI	Pictures and data from Mil	Pictures and data from MI	Dictures and data from MI	Field wisit	Field visit	Field visit	Field visit	Field visit	Field visit	Pictures and data from MI	Pictures and data from MI	Pictures and data from MI	Pictures and data from MI												
RECOMMENDATION	Remove	Remove/replace with Alt. 2 treatment	Remove/replace with Alt. 2 treatment	Remove/replace with Alt. 2 treatment	Remove	Remove	Remove	Remove/replace with alt. treatment	Remove	Remove	Remove	Remove	Remove	Remove	Remove	Remove	Remove	Remove	Remove	Remove	Remove	Kemove	Remove	Remove	Remove	Remove	Bernove	Remove	Remove	Remove	Remove	Remove	Remove	Remove	Remove	Remove														
ATLAS	В	В	В	8		Η	Н	ſ	ſ	'n	ſ	ſ	- -	ī	Σ	Σ	M	M	Σ	Σ	К	А	×	У	А	×	¥	П	П	П	T	Υ.	-	-	-	-	-	-		-	-	-	-	-	_	_	٦	_	_	
BOLL. GROUP	1017	1018	1018	1018	1019	1019	1019	1020	1020	1020	1020	1021	1021	1021	1022	1022	1022	1023	1023	1023	1024	1024	1024	1025	1025	1025	1026	1026	1026	1027	1027	1027	1028	1028	1028	1029	1029	1020	1030	1030	1031	1031	1031	1032	1032	1032	1033	1033	1033	1034
BOLL.	52	53	54	55	56	57	58	59	9	61	62	63	64	65	99	67	68	69	70	71	72	73	74	75	92	77	78	79	08	81	82	83	84	82	98	ò	88	80 60	2 6	6	93	94	95	96	97	98	66	100	101	102

	Γ					\neg																								\neg	\neg				T	7	T			1							-[l	ter	n 1	1.
NOTES	At crosswalk	At crosswalk	At crosswalk	At crosswalk	At crosswalk	At crosswalk	At crosswalk	At crosswalk	At crosswalk	At crosswalk	At crosswalk	At crosswalk	At crosswalk	At crosswalk	Add optional "No Motor Vehicles" sign	Add optional "No Motor Vehicles" sign	Add optional "No Motor Vehicles" sign	No added optional components necessary ("No Motor Vehicles" sign already present)	No added optional components necessary ("No Motor Vehicles" sign already present)	No added optional components necessary ("No Motor Vehicles" sign already present)	At crosswalk	At crosswalk	At crosswalk	Bollards located within sidewalk	Bollards located within sidewalk	Bollards located within sidewalk	At crosswalk	At crosswalk	At crosswalk	Bollards not located within paved trail, may have other purpose	Bollards not located within paved trail, may have other purpose	Bollards not located within paved trail, may have other purpose	Bollards located within sidewalk	Bollards located within sidewalk	Trail-to-trail connection	Trail-to-trail connection	Trail connection from stub driveway	Trail connection from stub driveway	Trail connection from stub driveway	No optional components necessary	Add optional "No Motor Vehicles" sign	Add optional "No Motor Vehicles" sign	Add optional "No Motor Vehicles" sign	Place three 12" stripes (approx. 40' long) @ trail connection to street (also covers 1052 & 1066)	Place three 12" stripes (approx. 40' long) @ trail connection to street (also covers 1052 & 1066)	Place three 12" stripes (approx. 40' long) @ trail connection to street (also covers 1052 & 1066)					
REVIEW TYPE	Pictures and data from MI									Pictures and data from MI	Pictures and data from MI	Field visit	Field visit	Field visit			Field visit	Field visit	Field visit				nd data from Mi																		Field visit			Field visit	Field visit	Field visit					Google Earth
RECOMMENDATION	Remove	Remove	Remove	Remove	Remove	Remove	Remove	Remove	Remove	Remove	Remove	Remove	Remove	Remove	Remove/replace with Alt. 3 treatment	Remove/replace with Alt. 3 treatment	Remove/replace with Alt. 3 treatment	Remove	Remove	Remove	Remove	Remove	Remove	Remove	Remove	Remove	Keep	Keep	Keep	Remove	Remove	Remove	Remove	Remove	Remove	Remove	Remove/replace with Alt. 2 treatment	Remove/replace with Alt. 3 treatment	Remove/replace with Alt. 3 treatment	Remove/replace with Alt. 3 treatment	Remove/replace with alt. treatment	Remove/replace with alt. treatment	Remove/replace with alt. treatment								
ATLAS	٦	٦	Σ	Σ	Σ	z	z	П	z	Z	N	Z	Z	Z	0	0	O	0	0	0		Q	Q		Q	Q	Ъ	а.		ᅀ	교	ᄱ		Ч	T	Т	Т	T		┪	S	S	S	S	S	S		S	-	-	<u> </u>
BOLL. GROUP	1034	1034	1035	1035	1035	1036	1036	1036	1037	1037	1037	1038	1038	1038	1039	1039	1039	1040	1040	1040	1041	1041	1041	1042	1042	1042	1043	1043	1043	1044	1044	1044	1045	1045	1046	1046	1047	1047	1047	1048	1048	1048	1049	1049	1049	1050	1050	1050	1051	1051	1051
BOLL.	103	104	105	106	107	108	109	110	111	112	113	114	115	116	117	118	119	120	121	122	123	124	125	126	127	128	129	130	131	132	133	134	135	136	137	138	139	140	141	142	143	144	145	146	147	148	149	150	151	152	153

NOTES	Place three 12" stribes (approx. 40' long) @ trail connection to street (also covers 1051 & 1066)	Place three 12" stripes (approx. 40" long) @ trail connection to street (also covers 1051 & 1066)	Place three 12" stripes (approx. 40' long) @ trail connection to street (also covers 1051 & 1066)	nnection	nnection	nnection				schear	schear	schear	schear	sclear	schear									Add crosswalk (connects to 1061 below)	Add crosswalk (connects to 1061 below)	Add crosswalk (connects to 1061 below)	Add crosswalk (connects to 1060 above)	Add crosswalk (connects to 1060 above)	Add crosswalk (connects to 1060 above)							No optional components necessary	Place three 12" stribes (approx. 40' long) @ trail connection to street (also covers 1051 & 1052)					
	Place three 12"	Place three 12	Place three 12"	Trail-to-trail connection	Trail-to-trail connection	Trail-to-trail connection	At crosswalk	At crosswalk	At crosswalk	Trail crossing is clear	At crosswalk	At crosswalk	At crosswalk	At crosswalk	At crosswalk	At crosswalk	At crosswalk	At crosswalk	Add crosswalk	Add crosswalk	Add crosswalk	Add crosswalk	Add crosswalk	Add crosswalk	At crosswalk	At crosswalk	At crosswalk	At crosswalk	At crosswalk	At crosswalk	No optional co	Place three 12										
REVIEW TYPE	Google Earth	Google Farth	Google Earth	Google Earth	Google Earth	Google Earth	Pictures and data from MI	Pictures and data from MI	Pictures and data from MI	Google Earth	Google Earth	Google Earth	Pictures and data from MI	Google Earth	Pictures and data from MI	Pictures and data from MI	Pictures and data from MI	Google Earth	Google Earth	Google Earth	Field visit	Google Earth																				
RECOMMENDATION	ent				Remove		Remove	Remove	Remove	Remove	Remove	Remove	Remove		Remove		Remove		Remove	Remove			Remove	Remove/replace with alt. treatment	Remove	Remove	Remove	Remove	Remove	Remove	Remove/replace with Alt. 3 treatment	Remove/replace with Alt. 3 treatment	Remove/replace with Alt. 3 treatment	Remove/replace with Alt. 2 treatment	Remove/replace with Alt. 2 treatment	Remove/replace with Alt. 2 treatment	Remove/replace with all treatment					
ATLAS	_	Τ	Γ	⊢ ₩	⊢ ₩	μ Ε	Η	Η Ε	<u>د</u>	⊢	⊢	⊢	Τ.	μ Ε	<u>ب</u>	_ R	T	R.			R	R	R	П	R		R	R	R	R	П	R	R			Г	S	Г	O	D	D	T
BOLL.	1052	1052	1052	1053	1053	1053	1054	1054	1054	1055	1055	1055	1056	1056	1056	1057	1057	1058	1058	1058	1059	1059	1059	1060	1060	1060	1061	1061	1001	1062	1062	1062	1063	1063	1063	1064	1064	1064	1065	1065	1065	1066
BOLL.	154	155	156	157	158	159	160	161	162	163	164	165	166	167	168	169	170	171	172	173	174	175	176	177	178	179	180	181	182	183	184	185	186	187	188	189	190	191	192	193	194	195

Where bollards are removed it is important to properly repair the pavement where the bollard was located. If pavement patches are used in lieu of full pavement replacement, the patch surfacing material should be the same as the surrounding surfacing material (i.e. use cement concrete patches in cement concrete pavement, asphalt patches in asphalt pavement).

The team recognizes that there are many bollards evaluated by this memo that may lie within WSDOT right-of-way limits. As such, removal of those bollards would require close coordination with WSDOT.

A planning-level construction cost estimate is provided in Appendix D. This estimate provides for the estimated costs to remove the existing bollards, repair the pavement at those locations, and apply new treatments as recommended in the table above.

Example Bollard Removal Repair



At locations where bollards are removed, the existing bollard and any in-pavement structural support should be removed in their entirety and replaced by a full repair patch. The repair patch should be a continuous surface with the surrounding trail surface.

CONCLUSION

The I-90 Trail across Mercer Island currently uses bollards that were placed during the original construction of the trail in the early 1990s. The team reviewed all bollards to evaluate their need and purpose, in light of more recent bollard guidance and best practice. Current guidance indicates that bollards should only be used where there is a demonstrated need to address motor vehicle intrusion. Using that guidance, and based on a thorough review of all bollards located within the I-90 trail corridor on Mercer Island, the team recommends that most bollards be removed.

APPENDIX A

"Decision Guidelines for Bollards" Technical Memo





TECHNICAL MEMO

Mercer Island I-90 Trail Project

DECISION GUIDELINES FOR BOLLARDS

October 18, 2016

PURPOSE

The purpose of this memo is to provide recommended guidance governing the application and placement of bollards within the Mercer Island portion of the I-90 Trail.

INTRODUCTION

Bollards have long been used for a wide variety of purposes and functions. When placed in the public right-of-way, bollards can be used to establish traffic patterns, to delineate the separation of different types of spaces and uses, or be used as physical barriers. When used on public trails and pathways, bollards are typically used as a physical barrier to motorized vehicles, while at the same time allowing passage of foot traffic, bicycles, wheelchairs, baby strollers, etc. This type of bollard usage typically includes a removable bollard so that authorized motorized vehicles may bypass the barrier when needed.

This last type of bollard usage presents a conflict of functions that can create unwanted secondary concerns. While a bollard serves the positive function of preventing unauthorized vehicle access, it also represents an impediment to the intended users of the trail or pathway. Because of this, the positive aspects of preventing unauthorized vehicle access may not always outweigh the safety and usability concerns that might arise as a result of placing a bollard within the usable pathway cross-section. For the I-90 Trail across Mercer Island, the use of bollards along this section of trail will be evaluated against purpose, need, and national and state bollard guidance to determine where bollards should be used. This memo addresses bollards placed as a physical barrier to motor vehicles across a pathway. Bollards are not used as longitudinal separations between different types of spaces along the I-90 Trail and are therefore not addressed in this memo.

The I-90 Trail is one of the most heavily used trails in the King County regional trail system, averaging over 750,000 users per year on Mercer Island. At the time of this writing, the I-90 Trail is the only multiuse trail that crosses Lake Washington, and as such it provides bicycle and pedestrian access between Seattle, Mercer Island, and communities on the east side of the lake.

The I-90 Trail is a regional trail that was originally built with the support of multiple partners. While the portion of the I-90 Trail that crosses Mercer Island lies mostly within Washington State Department of

Item 1

Transportation (WSDOT) right-of-way, it is maintained by the City of Mercer Island through a maintenance agreement. As it crosses the island, the trail generally parallels I-90, with portions of the trail following City streets across the island. Some areas of the trail pass through several parks on the island, and there are multiple locations of street crossings of the trail. The trail is typically built as a smooth paved sidepath¹, with a width to accommodate different users and reduce user conflicts, though there are segments that exist on sidewalks as well.

At most street crossings and other access points to the trail, square wooden bollards were placed across the trail access point in order to control motorized vehicle access to the paved trail. These bollards are typically placed in groups of three, with one bollard on either edge of the paved trail and one in the middle, arranged perpendicularly across the trail. Some of the original bollards have been reflectorized² and/or painted white, to increase visibility of the bollards.

Since the time that the original I-90 Trail was constructed, the standard of practice and guidance related to bollard usage on trails has evolved. While bollards were typically installed as a matter of course during that time period, with little to no evaluative analysis involved, current practice is to limit the use of bollards to those locations where there is a demonstrated need. The following memo sections will present current national and state bollard guidance, along with additional pertinent rules and best practice considerations, to develop a set of recommendations to inform the placement of bollards on the I-90 Trail across Mercer Island.

¹ The terms "sidepath", "shared use path", and "sidewalk" are used in this memo to designate different types of physical forms that the I-90 Trail takes as it crosses Mercer Island. The term "sidewalk" is used in its commonly-recognizable form, identifying paved walkways immediately adjacent a roadway, while the term "sidepath" refers to a paved pathway whose alignment parallels a roadway but is physically separated from the roadway, either by barrier, lateral offset, or both. The term "shared use path" denotes any pathway that is designated for both wheeled and foot traffic, which can take the form of either a sidepath, a sidewalk, or a pathway that is independent of any roadway alignment. The term "trail" typically is used only for its generic meaning in this memo and does not indicate a specific physical form.

² The terms "retroreflective" and "reflective", and associated word forms, are used interchangeably in this memo, and refer to an object's optical property in which most of the light that falls on that object is reflected back in the same direction from which it came. Virtually all commercially-produced materials and markers that are marketed as being "reflective" are technically "retroreflective".

CURRENT NATIONAL AND STATE GUIDANCE

The current applicable guidance comes from the 2012 edition of the AASHTO Guide for the Development of Bicycle Facilities ("AASHTO Bike Guide") and the current version of the WSDOT Design Manual.3

According to the 2012 AASHTO Bike Guide:

- The unauthorized use of trails by motor vehicles does occur on some trails. However, this unauthorized use should not be anticipated to occur at all trail locations. The AASHTO Bike Guide states that bollards should only be used in the case of a documented history of 'unauthorized intrusion'. The routine use of bollards to limit access of motor vehicles to a shared-use path is therefore not recommended. Bollards are often ineffective at keeping out motor vehicles, and can create a permanent safety hazard for trail users.
- Bollards can present a safety problem for bicyclists.
- Bollards should not be installed on trails at locations where motor vehicles could easily bypass the bollard to access the trail on adjacent property.
- The Guide suggests considering the following three step strategy to restrict motor vehicle use prior to considering the installation of bollards:
 - Post a R5-3 (from the FHWA "Manual on Uniform Traffic Control Devices", or "MUTCD") "NO MOTOR VEHICLES" sign at trail/roadway crossings.
 - Design the path access to differentiate the path from motorized vehicle access. Landscaped medians are noted as a preferred method of restricting access (designating emergency vehicle access to secured access drives). Another strategy for emergency vehicle access is to use removable bollards.
 - o Consider targeted enforcement if motor vehicle intrusion is an issue.
- If used, bollards should be marked with a retroreflectorized material on both sides or with appropriate object markers (see section 9B.26 of the 2009 MUTCD), and should provide sufficient clear width for people riding adult tricycles, bicycles towing trailers, and tandem bicycles to pass by the bollard without having to dismount as well as to serve people traveling with disabilities. AASHTO recommends usage of a single bollard placed in the center of the path, and notes that flexible delineator posts may be recommended to reduce the possibility of injuries.
- Bollard placement should ensure adequate sight distance for a person to be able to see an approaching bollard. To improve visibility, it recommends a bollard minimum height of 40 inches and a minimum diameter of 4 inches. Taller bollards can improve visibility. When more than one post (bollard) is used, an odd number spaced at 6 ft. is desirable. Two posts are not

³ Bollard policies of other agencies in the region were reviewed and no additional guidance specific to bollard usage was available. While most agencies do have standard bollard types that are specified, there is little quidance available that describes any type of analytical bollard use approach. Other agencies in the region that were reviewed include King County, the City of Seattle, the City of Portland, the City of Bellevue, the City of Kirkland, the City of Redmond, the City of Tacoma, and the City of Vancouver, B.C.

- recommended as they direct people towards the center of the path, increasing the risk of collision.
- It also recommends bollards be set back a minimum of 30 feet from a roadway edge to allow bicyclists time to maneuver around the bollard before they must navigate the intersection crossing.
- It recommends the striping of an envelope around the obstruction (see Figure 1 from MUTCD below).

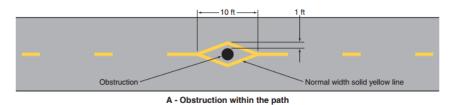


FIGURE 1: MUTCD FIGURE 9C-8

The WSDOT Design Manual provides further guidance on application and installation of bollards:⁴

- Similar to the AASHTO Guide, WSDOT does not recommend widespread use of bollards to restrict unauthorized access. WSDOT also prefers using landscaped islands to restrict motor vehicles by splitting the entryway (using low-growing, hardy plants that can still allow authorized vehicles to pass over).
- WSDOT recommends the use of reflective materials on the post, such as a band at the top and at the base. WSDOT also recommends using a contrasting striping pattern on the post.
- WSDOT recommends designing bollards to be uniform. WSDOT also suggests using removable bollards for emergency vehicle access.
- If bollards are needed, WSDOT also recommends using a single bollard placed in the center of the path to reduce confusion (and locating any needed additional bollards outside the path), and striping an envelope of space around bollards in accordance with the MUTCD guidance shown above. WSDOT states that if multiple bollards are needed, a minimum spacing of 5 feet between the edges of bollards' concrete footings should be used to provide a clear width for vehicles with coaxial wheels such as bicycle-towed trailers, wheelchairs, and adult tricycles.
- For cases where multiple bollards are used longitudinally along the path, locate multiple posts at least 20 feet apart, with the first post in line from each direction having stopping sight distance.
- "Do not use bollards to divert or slow path traffic." WSDOT assumes a 20 mph design speed for flat trail sections and a 30 mph design speed for sustained downhill sections.
- WSDOT recommends that designs make bollards clearly visible to path users, and requires an
 adequate stopping sight distance. "An ideal location for bollard placement is in a relatively
 straight area of the path where the post placement has the stopping sight distance given in
 Exhibit 1515-14A and 14B."

⁴ WSDOT Design Manual, Chapter 1515. For more detail, refer to Standard Plan M-9.60-00

BOLLARD PLACEMENT RECOMMENDATIONS

The primary considerations from national and state guidance related to bollard placement fall into three primary categories: safety, ADA accessibility, and maintenance accessibility. The information provided below organizes and summarizes bollard-specific guidance from the AASHTO Bike Guide, the MUTCD, and the WSDOT Design Manual, and also provides additional guidance that is emerging from current best practice in this field. The universal access requirements of the Americans with Disabilities Act (ADA) also influence certain bollard decisions.

SAFETY

Because bollards are often placed within the usable area of a trail, or on the outer edges of that usable area, they can present safety concerns to users of the trail, particularly for bicycles that travel at higher speeds than walkers or runners. At typical bicycle speeds, it is important to provide sufficient visual cues to alert the cyclist to the presence of the bollard, and to provide enough advance warning to allow the cyclist to adjust their speed or course as needed.

Safety concerns generally result from three aspects of bollard placement: locational properties of the bollard, trail characteristics at the bollard location, and physical characteristics of the bollard itself.

A. Location of Bollards

For any given location being considered for a bollard, the fundamental decision is whether a bollard should or should not be placed at that location. Generally, bollards can be an obstruction to path users and are not recommended for routine use. Bollards should never be used to divert or slow path traffic. When it is not entirely clear whether to install a bollard at a location in question, it is better to err on the side of caution and not install the bollard.

Alternate methods of restricting motor vehicle access should be considered prior to any bollard use. Alternate methods in lieu of bollards could include signage, landscaped medians, or targeted enforcement.

If it is demonstrated that bollards are needed to address motor vehicle intrusion, the placement should carefully consider safety trade-offs that may result. Bollard location should be designed to allow for sufficient visibility, provide clear space for trail users to navigate around them without dismounting their bicycle, and be set back from intersections.

Sight distance provided at each bollard should meet the requirements defined in the WSDOT Design Manual, Exhibits 1515-14A and -14B. The minimum number of bollards that can create the intended purpose at each location should be used. Bollards should be used in groups of odd numbers (e.g. 1, 3, or 5) such that the centerline of the trail leads to a centrally-placed bollard, in order to avoid conflicts with traffic traveling in opposite directions attempting to use the same gap between bollards. Unless there is a critical need, bollards should not be placed on the outside edges of the trail.

Spacing between bollards should ideally be at least 6 feet, with 5 feet considered as the functional minimum. Spacing between bollards is defined as the minimum clear space between adjacent bollards, not the distance between bollard centers. It should be noted that bollards set 8 feet apart or wider will not prevent motorized vehicles from passing; therefore, the effective range of bollard spacing is normally 5 to 7 feet.

Bollards set on trails at street crossings should be a minimum of 30 feet from the edge of roadway so the attention of the cyclist can focus on maneuvering around the bollard as a separate action from crossing the roadway, though the placement of the bollards should always meet sight distance criteria described above.

B. Trail Characteristics

The geometric characteristics of the trail at a potential bollard location may influence whether a bollard should be used. Conversely, if a bollard must be used but the trail characteristics are not favorable at that location, some changes to the trail geometry should be considered in concert with the bollard placement.

Bollards should never be placed in high-speed sections of trail. "High speed sections" in this context means any portion of a trail where bicycle speeds higher than 15 mph can be reasonably expected. Such sections would include locations at the ends of long downhill sections or long uninterrupted straight sections. If bollards are required in a section of trail that is currently a high-speed section, changes to the existing trail geometry should also be considered in order to slow riders ahead of encountering the bollards. Such changes might include adding chicanes to slow bicycle traffic; however, it is understood that any changes to trail geometry should provide for a gradual slowing of bicycle traffic rather than causing an abrupt change.

Artificial nighttime lighting and ambient daytime lighting are concerns at bollard locations. When considering nighttime lighting conditions, ideally bollards should be placed at locations with sufficient artificial lighting to allow trail users to see the bollard even when not using their own lighting. If there is no opportunity to locate bollards near artificial lighting, such as on trails where no artificial lighting is used, additional pavement markings or other warning devices should be considered in advance of the bollard location. When considering daytime lighting conditions, bollards should not be placed in locations where a sudden change in lighting conditions exists, such as at the entrances to tunnels or overpasses. It is important to also consider the changing shadow pattern throughout the day in these circumstances.

Pavement markings should be used on both sides of each bollard in order to provide advance warning to cyclists approaching the bollard. At a minimum, striping should adhere to the envelope striping as described in MUTCD Figure 9C-8. Additional striping may be advisable, such as centerline striping 25 feet on either side of the bollard, or gore striping if the bollard is located ahead of a split in the trail.

Very high trail ridership volumes may also indicate not using bollards. For trails with very high volumes of users, the presence of a number of bicyclists grouped together can shield the

approaching view of bollards for trailing riders. If bollards must be used in locations where groups of riders frequently pass together, it is recommended that additional advance warning be provided, such as additional signing or pavement markings. Taller bollards should also be considered so that trailing riders can see approaching bollards over the group of riders ahead, though special care should be taken in the placement of taller bollards due to the potential for bicycle handlebars to strike taller bollards (further details provided in the height guidance in the following section).

C. Physical Characteristics

Each bollard should have a minimum diameter of 4" (both circular/elliptical and polygonal sections). Bollards with a triangular section are not recommended since they do not present the same face to each direction of traffic. Although the AASHTO Bike Guide recommends a minimum height of 40 inches, it should be considered that bollards taller than about 30" (2.5 feet) will require that more space be provided between bollards since such bollards may not allow all bicycles' handlebars to pass over the top.

Bollards should be of a color and material that provides a strong visual contrast to the surrounding environment. Bollards should be retroreflectorized; the reflective portion of the bollard should cover the full width of the bollard, and should be a minimum of 4" in height on the bollard. Retroreflectivity should be provided around the full circumference of the bollard, even on those sides that do not face the direction of travel on the trail.

Internally-lit bollards should also adhere to all of the visibility requirements of non-lit bollards in order to provide the same level of functionality in case of power failure.

The use of non-rigid devices (i.e. flexible posts or bollards with a spring-hinge base) can be considered as an option to rigid devices, with the understanding that the use of non-rigid devices does not change or eliminate any of the requirements regarding the physical characteristics and location criteria of the bollards.

The physical characteristics of the bollards selected for use should be the same along a given trail corridor, in order to provide a consistent expectation for the trail user.

Removable bollards should be fully removable and not of the hinged "lay down" type, in order to prevent bicycle accidents while the bollard is lowered. No part of the receiver for the removable bollard should extend horizontally more than 2" from the edge of the bollard post at ground level, and should be entirely flush with the trail surface. There should be a permanently-affixed cap that covers the open hole created when the bollard is removed. All portions of the cover and receiver should be flush with the trail surface when the bollard is removed, and should be treated with a non-slip surfacing. When the cover is in place there should be no gaps greater than \(\mathcal{Y}'' \) in any part of the cover or receiver. Ideally, covers that lock down are preferred, particularly in locations where bollards may be removed for long periods of time. Additional ADA requirements may apply (see below).

ADA CONSIDERATIONS

Due to the fact that the I-90 Trail is open for general public use, it falls under the accessibility requirements of the Americans with Disabilities Act (ADA). The ADA-related requirements are codified in rules promulgated by the Architectural and Transportation Barriers Compliance Board ("Access Board"). The I-90 Trail lies within public right-of-way, parts of which are independent of a street network and parts of which follow a parallel roadway. The I-90 Trail should meet the accessibility guidelines outlined in the Access Board's current proposed PROWAG requirements and proposed Accessibility Guidelines for Shared Use Paths. Bollard placement should not reduce the 'clear width' required by federal accessibility guidance for safe passage of people with disabilities.

Because ADA requirements are evolving, and are codified by federal requirements for all facilities, not just trails, the specific ADA codes will not be enumerated here. Current ADA codes can be found on the United States Access Board's website at http://www.access-board.gov

MAINTENANCE AND EMERGENCY VEHICLES

If the trail must be accessible to maintenance and emergency vehicles, it is recommended that bollards, if used, be flexible or removable. If landscaped medians are used to discourage unauthorized access, use low-growing native species plantings that could be driven over without damage in order to provide maintenance vehicle access.

Best Practice





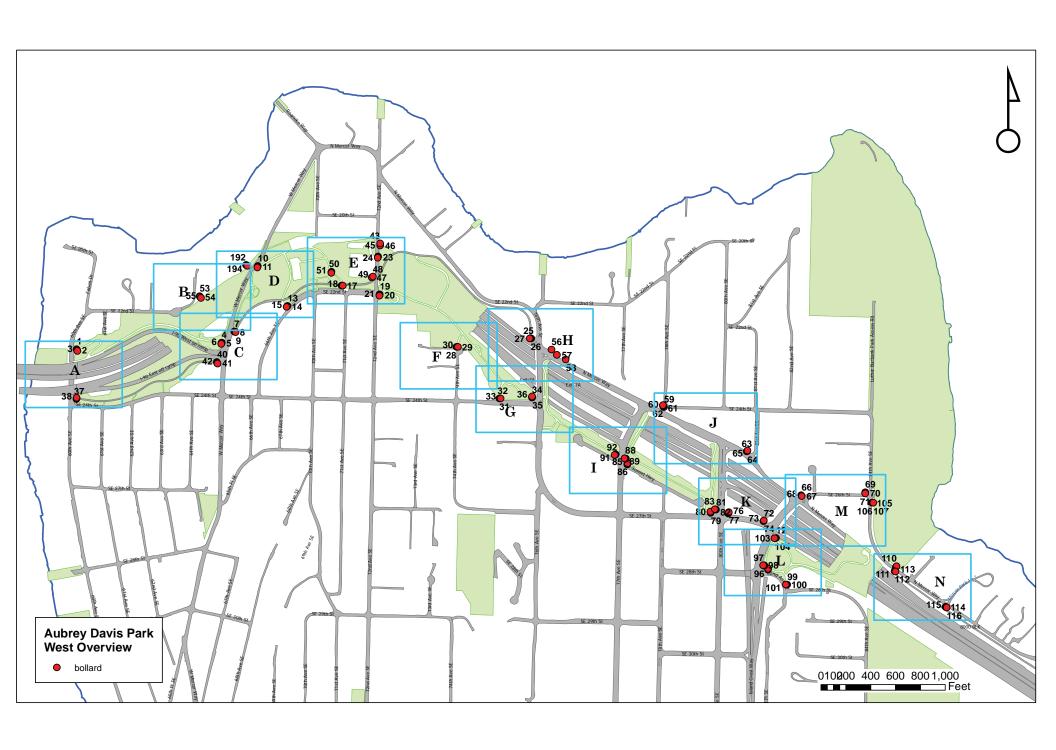
Per guidance in the 2012 AASHTO Bike Guide, Seattle is phasing out bollards and using other designs to enhance safety at roadway/trail crossings (Burke Gilman Trail).

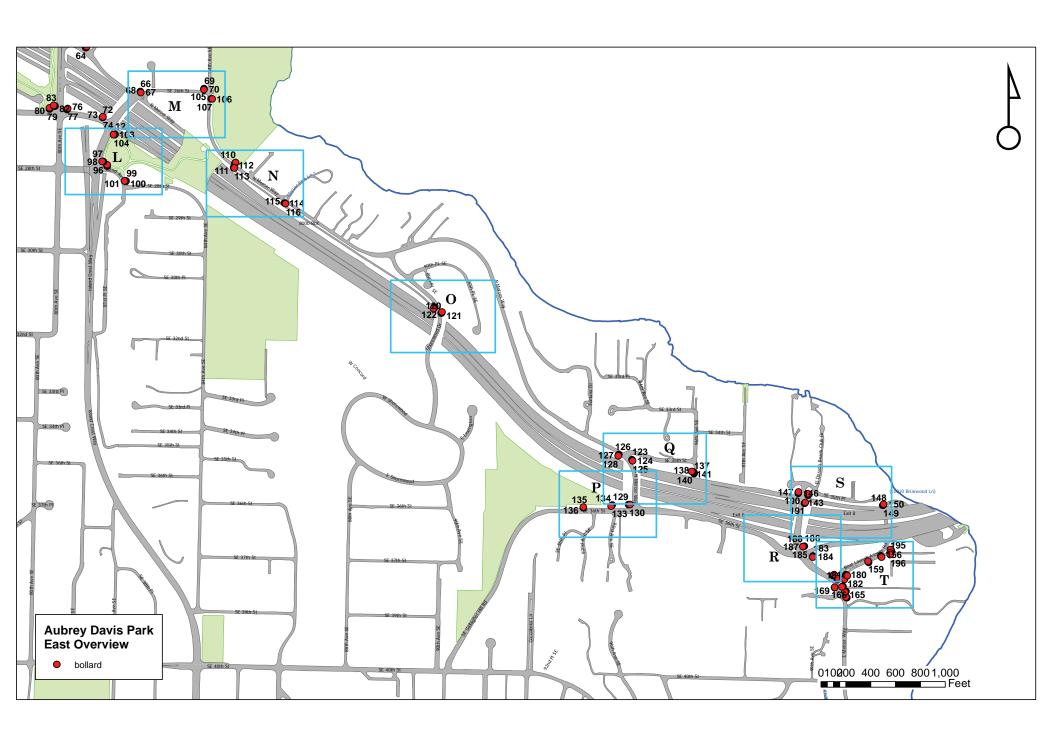
CONCLUSION

The I-90 Trail across Mercer Island currently uses bollards that were placed during the original construction of the trail in the early 1990s. These bollards were ostensibly placed to prevent motor vehicle access to the trail. In the time since the bollards were placed, the state of the practice has evolved to the extent that the locations and type of bollard that exist on the trail can now be re-evaluated according to more recent bollard best practice. The guidance provided in this memo should be used to evaluate and recommend adjustments to the bollard layout along the trail, as well as the type of bollard to be used.

APPENDIX B

City of Mercer Island Bollard Atlas (with added bollard group numbers)



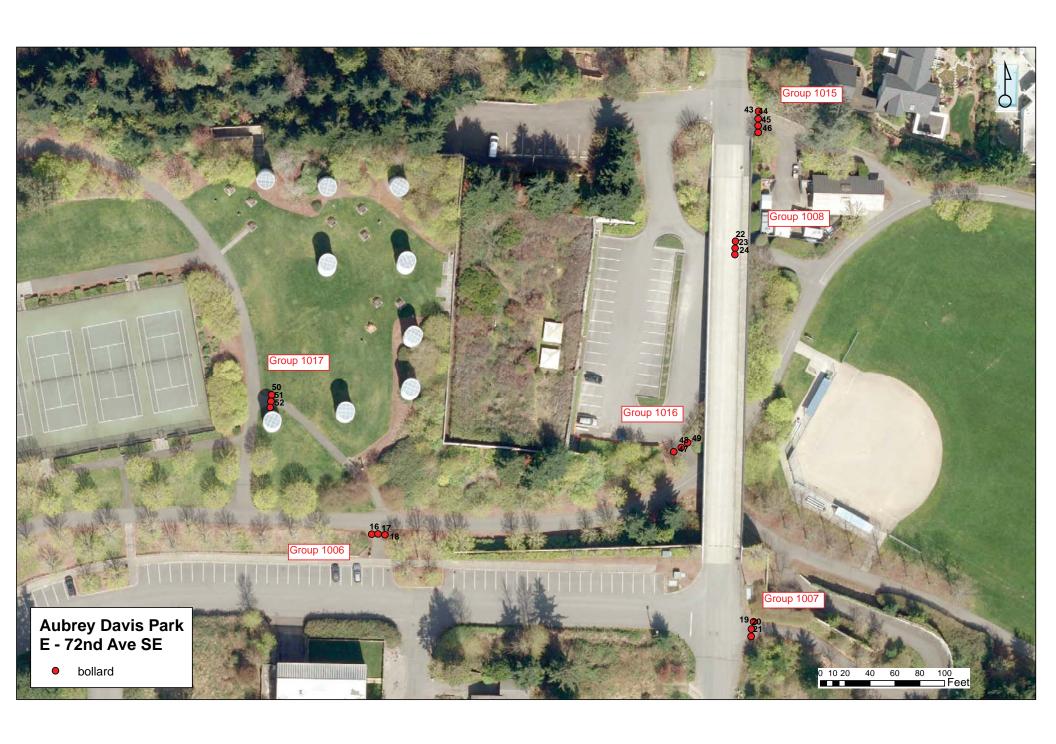











































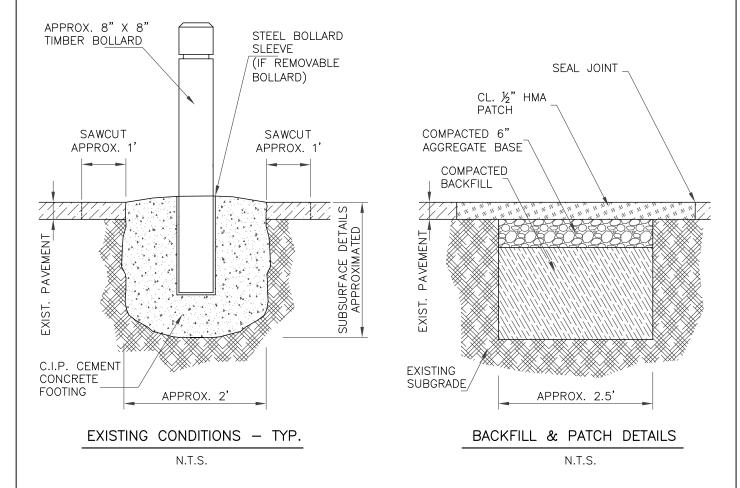




APPENDIX C

Representational Figures of
Bollard Removal and
Potential Alternate Treatments

Bollard Removal - Individual Bollards



NOTES:

- A. ORIGINAL CONSTRUCTION DETAILS ARE UNKNOWN. DIMENSIONS SHOWN ARE APPROXIMATE ONLY.
- B. DETAILS DEPICTED ARE SCHEMATIC ONLY, INTENDED TO REPRESENT A GENERALIZED ORDER OF WORK.
- C. ANTICIPATED REMOVAL AND REPAIR STEPS:
 - 1. SAWCUT EXISTING PAVEMENT IN SQUARE PATTERN 1' FROM EDGE OF EXISTING CONCRETE FOOTING
 - 2. BREAK UP AND REMOVE (OR PULL) EXISTING FOOTING
 - 3. BACKFILL AS SHOWN WITH BORROW AND AGGREGATE BASE, COMPACTING ALL PLACED MATERIAL ACCORDING TO WSDOT OR EQUIVALENT SPECS
 - 4. PLACE AND COMPACT HMA CL. 1/2" IN 2" LIFTS TO MATCH EXISTING PAVEMENT DEPTH (SEAL PAVEMENT JOINTS WITH ASPHALT SEALER)

FIGURE DEVELOPED FOR COST ESTIMATING PURPOSES ONLY

-- NOT A DESIGN -- NOT FOR CONSTRUCTION



811 1ST AVENUE, SUITE 500, SEATTLE, WA 98104 PHONE: (206) 297-1601 www.tooledesign.com

I-90 Trail - Bollards

MERCER ISLAND PARKS MERCER ISLAND, WA DETAIL OF PAVEMENT REPAIR FOR TYPICAL BOLLARD EMBEDDED IN CONCRETE WITHIN ASPHALT PAVEMENT

NOT FOR
CONSTRUCTION
DATE: OCT 24, 2014

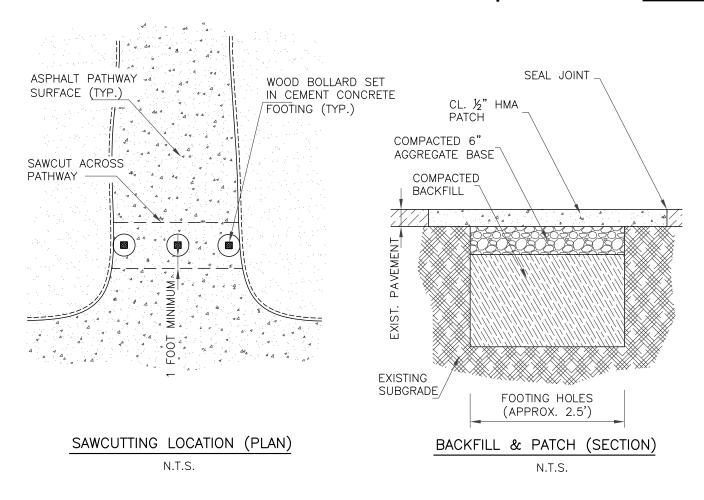
SHEET NAME: BOLLARD REMOVAL PAVEMENT REPAIR

PR.1
SHEET NUMBER

SHEET NUMBER 06

Item 1.

Bollard Removal - Bollard Groups



NOTES:

- A. ORIGINAL CONSTRUCTION DETAILS ARE UNKNOWN. DIMENSIONS SHOWN ARE APPROXIMATE ONLY.
- B. DETAILS DEPICTED ARE SCHEMATIC ONLY, INTENDED TO REPRESENT A GENERALIZED ORDER OF WORK.
- C. REMOVAL AND REPAIR STEPS:
 - 1. SAWCUT EXISTING PAVEMENT ACROSS PATHWAY AS SHOWN (MINIMUM 1' OFFSET FROM FOOTINGS)
 - 2. REMOVE EXISTING PAVEMENT WITHIN SAWCUT AREA
 - 3. BREAK UP OR PULL EXISTING CEMENT CONCRETE FOOTINGS WITH BOLLARDS
 - 4. BACKFILL HOLES LEFT BY FOOTINGS AS SHOWN WITH BORROW AND AGGREGATE BASE, COMPACTING ALL MATERIAL ACCORDING TO WSDOT OR EQUIVALENT SPECS
 - 5. PLACE AND COMPACT HMA CL. 1/2" IN 2" LIFTS TO MATCH EXISTING PAVEMENT DEPTH (SEAL PAVEMENT JOINTS WITH ASPHALT SEALER)

FIGURE DEVELOPED FOR COST ESTIMATING PURPOSES ONLY

-- NOT A DESIGN -- NOT FOR CONSTRUCTION



811 1ST AVENUE, SUITE 500, SEATTLE, WA 98104
PHONE: (206) 297-1601
www.tooledesign.com

I-90 Trail - Bollards

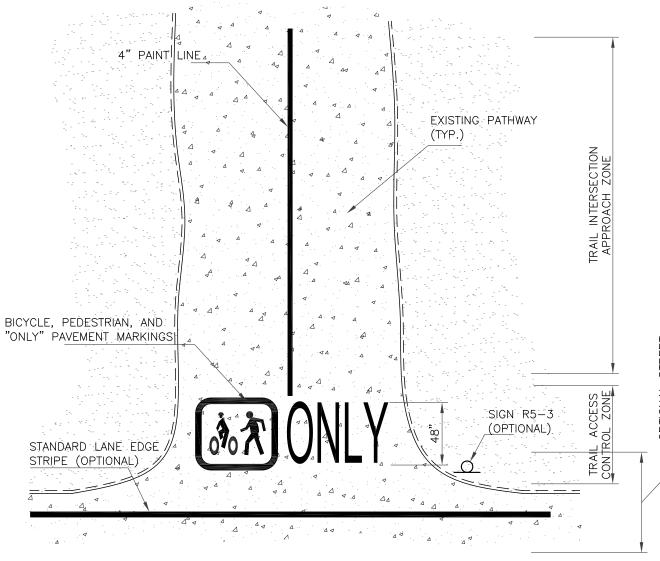
MERCER ISLAND PARKS MERCER ISLAND, WA DETAIL OF PAVEMENT REPAIR FOR TYPICAL BOLLARD EMBEDDED IN CONCRETE WITHIN ASPHALT PAVEMENT

NOT FOR CONSTRUCTION DATE: OCT 24, 2014 SHEET NAME: BOLLARD REMOVAL PAVEMENT REPAIR

PR.2

SHEET NUMBER 02 OF 06

Alternate Treatment 1 - Painted Bike/Ped Only Access Point



OPTIONAL SIGN (MUTCD R5-3)

NO MOTOR VEHICLES

NOTES:

- A. FEATURES SHOWN ARE REPRESENTATIONAL ONLY AND DO NOT DEPICT A SPECIFIC LOCATION OR SPECIFIC DESIGN DETAILS.
- B. DIAGRAM IS SCHEMATIC ONLY, SHOWING APPROXIMATE RELATIONSHIP OF EXISTING FEATURES AND DESIGN ELEMENTS.
 ACTUAL DESIGN TO BE DETERMINED DURING PROJECT DEVELOPMENT.
- C. DIAGRAM AND FEATURES SHOWN ARE NOT DRAWN TO SCALE.
- D. LANE EDGE STRIPING ALONG ADJACENT ROADWAY IS OPTIONAL. SIGN R5-3 IS ALSO OPTIONAL. USE OF THESE FEATURES TO BE DETERMINED DURING PROJECT DESIGN.

FIGURE DEVELOPED FOR COST ESTIMATING PURPOSES ONLY

-- NOT A DESIGN -- NOT FOR CONSTRUCTION



811 1ST AVENUE, SUITE 500, SEATTLE, WA 98104 PHONE: (206) 297-1601 www.tooledeslgn.com

I-90 Trail - Bollards

MERCER ISLAND PARKS MERCER ISLAND, WA

ALTERNATIVE ACCESS CONTROL FEATURES, OPTION 1 PAVEMENT MARKING 1

NOT FOR CONSTRUCTION

RA.1
SHEET NUMBER

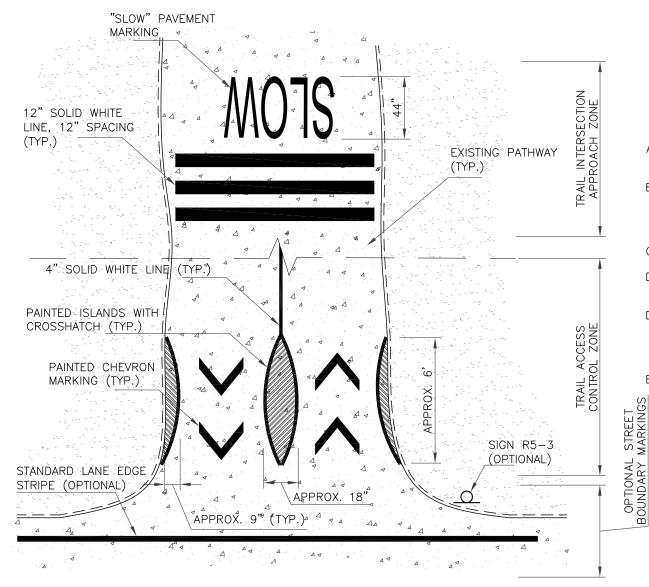
BOLLARD REMOVAL

REPLACEM'T ALTERNATE

TE: DEC 7, 2016

03 of 06

Alternate Treatment 2 - Painted Directional Access Point



OPTIONAL SIGN (MUTCD R5-3)

NO MOTOR VEHICLES

NOTES:

- . FEATURES SHOWN ARE REPRESENTATIONAL ONLY AND DO NOT DEPICT A SPECIFIC LOCATION OR SPECIFIC DESIGN DETAILS.
- B. DIAGRAM IS SCHEMATIC ONLY, SHOWING APPROXIMATE RELATIONSHIP OF EXISTING FEATURES AND DESIGN ELEMENTS.
 ACTUAL DESIGN TO BE DETERMINED DURING PROJECT DEVELOPMENT.
- C. DIAGRAM AND FEATURES SHOWN ARE NOT DRAWN TO SCALE.
- D. NOTE DIRECTION OF CROSSHATCHING IN PAINTED ISLANDS SHOULD SWEEP IN DIRECTION OF FLOW OF PATH TRAFFIC.
- D. LANE EDGE STRIPING ALONG ADJACENT ROADWAY IS OPTIONAL. SIGN R5-3 IS ALSO OPTIONAL. USE OF THESE FEATURES TO BE DETERMINED DURING PROJECT DESIGN.
- E. DISTANCE BETWEEN TRAIL ACCESS POINT AND "SLOW" SYMBOL VARIES BY SPECIFIC TRAIL GEOMETRY AT EACH LOCATION, TO BE DETERMINED DURING PROJECT DESIGN.

FIGURE DEVELOPED FOR COST ESTIMATING PURPOSES ONLY

-- NOT A DESIGN -- NOT FOR CONSTRUCTION



811 1ST AVENUE, SUITE 500, SEATTLE, WA 98104 PHONE: (206) 297-1601 www.tooledesign.com I-90 Trail - Bollards

MERCER ISLAND PARKS MERCER ISLAND, WA ALTERNATIVE ACCESS CONTROL FEATURES, OPTION 2 PAVEMENT MARKING 2

NOT FOR CONSTRUCTION

RA.2
SHEET NUMBER

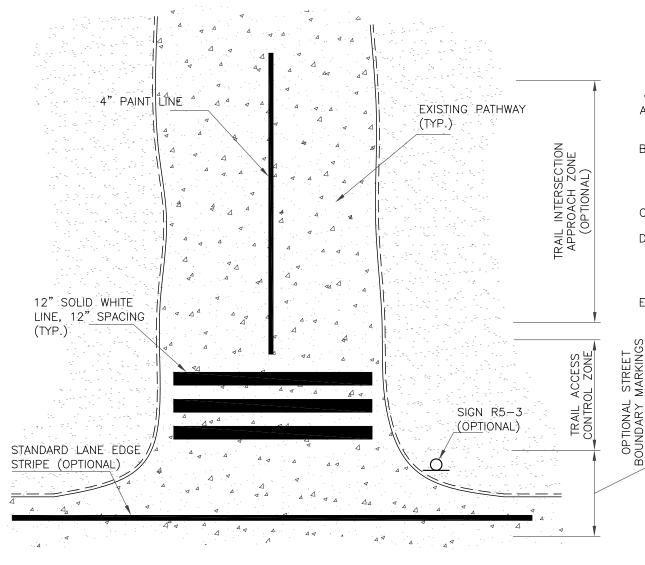
DATE: OCT 24, 2016

SHEET NUMBER 06

BOLLARD REMOVAL

REPLACEM'T ALTERNATE

Alternate Treatment 3 - Painted Access Point, Basic



OPTIONAL SIGN (MUTCD R5-3)

NO MOTOR VEHICLES

NOTES:

- A. FEATURES SHOWN ARE REPRESENTATIONAL ONLY AND DO NOT DEPICT A SPECIFIC LOCATION OR SPECIFIC DESIGN DETAILS.
- B. DIAGRAM IS SCHEMATIC ONLY, SHOWING APPROXIMATE RELATIONSHIP OF EXISTING FEATURES AND DESIGN ELEMENTS. ACTUAL DESIGN TO BE DETERMINED DURING PROJECT DEVELOPMENT.
- C. DIAGRAM AND FEATURES SHOWN ARE NOT DRAWN TO SCALE.
- D. LANE EDGE STRIPING ALONG ADJACENT ROADWAY IS OPTIONAL. SIGN R5-3 IS ALSO OPTIONAL. USE OF THESE FEATURES TO BE DETERMINED DURING PROJECT DESIGN.
- E. USE OF ZIG-ZAG CENTERLINE IS
 OPTIONAL; USE AT LOCATIONS WHERE
 LONG STRAIGHT STRETCH OF TRAIL
 APPROACHES ACCESS POINT.

FIGURE DEVELOPED FOR COST ESTIMATING PURPOSES ONLY

-- NOT A DESIGN -- NOT FOR CONSTRUCTION



811 1ST AVENUE, SUITE 500, SEATTLE, WA 98104
PHONE: (206) 297-1601
www.tooledesign.com

I-90 Trail - Bollards

MERCER ISLAND PARKS MERCER ISLAND, WA ALTERNATIVE ACCESS CONTROL FEATURES, OPTION 3 BASIC MARKING


NOT FOR CONSTRUCTION

DATE: DEC 7, 2016

SHEET NAME: BOLLARD REMOVAL REPLACEM'T ALTERNATE

RA.3

SHEET NUMBER 05 of 06



www.tooledesign.com

06 of 06

DATE:

OCT 24, 2016

APPENDIX D

Planning-Level Construction Cost Estimate

CLIENT	MERCER ISLAND PARKS DEPARTMENT				DATE:		12/7/2016	
PROJECT	I-90 TRAIL - BOLLARD ALTERNATE TREATMENTS COMPLETE ESTIMATE				PLANNING-L	IG-LEVEL COST ESTIMATE		
		_			PREPARED BY: TO	ESIGN GROUP		
ITEM NO.	BID ITEM	UNIT	U	INIT COST	TOTAL QUANTITY	TC	OTAL COST	
0001	MOBILIZATION (20% of sum of remaining construction costs)	LS	\$	3,333.00	1	\$	3,333.00	
6992	TRAFFIC CONTROL LABOR	HR	\$	60.00	76	\$	4,560.00	
6982	CONSTRUCTION SIGNS CLASS A	SF	\$	30.00	27	\$	810.00	
						\$	-	
	ALTERNATE TREATMENT #2 - NO ADDED STRIPE, NO ADDED SIGN - 3 LOCATIONS	EST	\$	800.00	3	\$	2,400.00	
	ALTERNATE TREATMENT #2 - ADDED STRIPE, NO ADDED SIGN - 1 LOCATION	EST	\$	900.00	1	\$	900.00	
	ALTERNATE TREATMENT #2 - ADDED STRIPE, ADDED SIGN - 3 LOCATIONS	EST	\$	1,060.00	3	\$	3,180.00	
						\$	-	
	ALTERNATE TREATMENT #3 - NO ADDED STRIPE, NO ADDED SIGN - 5 LOCATIONS	EST	\$	200.00	5	\$	1,000.00	
	ALTERNATE TREATMENT #3 - ADDED STRIPE, NO ADDED SIGN - 1 LOCATION	EST	\$	300.00	1	\$	300.00	
	ALTERNATE TREATMENT #3 - NO ADDED STRIPE, ADDED SIGN - 2 LOCATIONS	EST	\$	360.00	2	\$	720.00	
	ALTERNATE TREATMENT #3 - ADDED STRIPE, ADDED SIGN - 1 LOCATION	EST	\$	460.00	1	\$	460.00	
						\$		
6806	PAINT LINE (1 LOCATION WITH ONLY PAINT LINE, 1 LOC. W/ THREE 40' 12" STRIPES)	LF	\$	1.00	460	\$	460.00	
6857	PLASTIC CROSSWALK LINE (1 LOCATION W/ NEW 25' X 10' CROSSWALK)	SF	\$	15.00	125	\$	1,875.00	
						\$	-	
						\$	-	
						\$	-	
						\$	-	
						\$	-	
						\$	-	
						\$	-	
						\$	-	
						\$	-	
						\$	-	
						\$	-	
						\$	-	
	PLANNING-LEVEL CONTINGENCY ON CONSTRUCTION COSTS (5% of sum of remaining construction costs)	N/A	\$	759.15	1	\$	760.00	
		·				\$	-	
	CONSTRUCTION MATERIALS SUBTOTAL					\$	20,758.00	
						Ś	-	
	CONSTRUCTION ADMINISTRATION/ENGINEERING	10%	Ś	2,076.00	1	\$	2,076.00	
		20,0	7	_,0.0.22	-	\$	-,0,0,0,0	
	CONSTRUCTION CONTINGENCY	10%	\$	2,076.00	1	\$	2,076.00	
1	•	20,0	7	_,0.0.22	-	\$	-	
					TOTAL COST	\$	25,000.00	
					101712 0001	٧	25,000.00	

	Item 1.
APPENDIX G	
CONFLICT AREA STUDY	
CONTRICT / INC./ (510D)	





Colman Building 811 1st Avenue, Suite 500 Seattle, WA 98104 206.297.1601 www.tooledesign.com

Mercer Island I-90 Trail

Bicycle and Pedestrian Conflict Areas Evaluation and Recommendations
July 24, 2017

Purpose

The purpose of this memo is to identify possible treatments for two locations being evaluated to improve conflict areas on the I-90 Trail, at the Mercer Island Park and Ride and at Aubrey Davis Park. TDG met with City staff on site several times to assess conditions and discussed solutions. A description of the locations, treatments considered, and final recommendations follows, along with planning-level cost estimates.

Mercer Island Park and Ride – Analysis and Treatment Recommendations

Concerns:

Pedestrians and people riding bikes share the same space at this sidewalk transit stop, which also serves as a segment of trail, and provides access to the park and ride parking area. Safety, predictability, and comfort for all users is currently compromised.

Looking at all possible options, the team assessed which elements within the space could be moved and which cannot to determine possible solutions to resolve bike/ped conflicts.

Fixed Objects:

- Trees
- Light poles
- Planters
- Wall separating parking lot and sidewalk/trail

Movable Objects:

- Bike lockers
- Bike racks
- Bus shelters
- Bus schedule kiosk
- Garbage cans
- Benches
- Newspaper boxes



Figure 1. Park and Ride, existing conditions

Potential Treatments:

The following treatments were considered and evaluated.

- 1. Delineation of the bike and pedestrian spaces using:
 - Green thermoplastic/epoxy/paint
 - Detectable separation indicators delineating bicycle and pedestrian space
- 2. Creating more space for bicyclists by shifting the location of the streetscape elements, including bus shelters, trash receptacle, the information kiosk, etc. closer to the street
- 3. Creating raised crossings at driveways to increase predictability and visibility at driveways, and enhance awareness of bicyclists by drivers entering/exiting parking area

Example Treatments:



Figure 2. Example showing colored/textured pavement used to demarcate bike and pedestrian travel ways (Brazil)



Figure 3. Example showing grouping of bus shelters and pedestrian amenities into pedestrian space and contrasting paving for bike travel way (Europe)





LEFT: Figure 4. Example showing bike/pedestrian symbols in shared travel way (Portland)

ABOVE: Figure 5. Example of bike and pedestrian space demarcated by detectable separation indicators (Seattle)

Final Recommendations

- Shift the bus shelters, associated signs, kiosk, and trash receptacles toward the curb to provide more operating space for all users. Maintain adequate clearance from the curb for bus access and around the shelter to allow for universal access of the bus loading areas. In relocation, take the opportunity shift the shelters laterally to provide more visual clearance, such as where the southern shelter is located opposite the corner of the garage wall, creating a pinch point.
- Indicate a separate travel way for bikes within the sidewalk, using a green paving, thermoplastic or MMA (see
 <u>NATCO Urban Bikeway Design</u> for specifications) along the length of the sidewalk, 6' minimum from the back
 of sidewalk. The green paving should run from driveway to driveway, and it can be extended to 77th Ave SE
 and 81st Ave SE
- At driveways, provide a distinctive treatment, along with SLOW messaging for bikes.
- Reinforce the messaging with thermoplastic bicycle and pedestrian symbols placed at regular and strategic intervals along both the pedestrian and bicycle travel ways
- Consider using crosswalks where pedestrians emerge from the parking area, potentially unaware that they may be crossing paths with people riding bikes.
- Install a raised crossing at the primary entry to the park and ride.

Aubrey Davis Park – Analysis and Treatment Recommendations

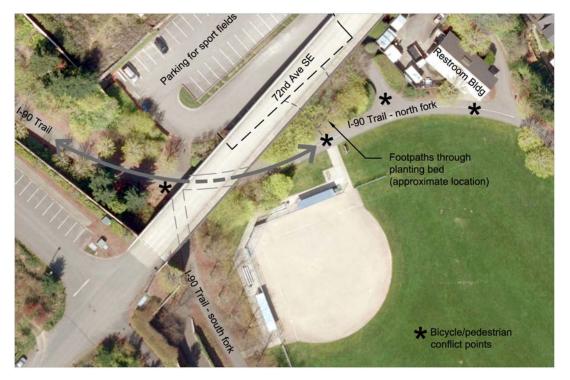


Figure 6. Existing bicycle route and conflict points

Concern #1:

Bicycle/pedestrian conflicts result from eastbound cyclists entering the park after descending a steep grade on a horizontal curve, and then traveling along the pedestrian entrance/gathering area/spectator seating on the west edge of the park's ball fields, as shown in Figure 6.

Concern #2:

Cyclists stopping to use the park's restroom and drinking fountain are pausing in the trail, causing conflicts with through traffic. During peak summer usage, there can be many cyclists stopped at the restroom facilities, but there is little bicycle parking available at the site and the facilities are immediately adjacent to the relatively narrow trail.

Concern #3:

Foot traffic to and from the parking lot on the park's west side has worn informal paths through the planting bed between the park and the parking lot.

Potential Treatments:

The following treatments were considered and evaluated.

- Revising the trail to divert users from the primary conflict area
- Using traffic calming treatments to slow bicyclists approaching the conflict area
- Creating a plaza-like area adjacent to the parking lot to give trail and park users more room to negotiate with one another

- Using a special paving treatment to enhance plaza effect
- Remove/revise plantings between parking area and park to enhance visibility and facilitate more predictable movement through the area

Final Recommendations

- 1. Re-route bicycle traffic to bypass pedestrian gathering areas (revise trail layout at 72nd Ave SE overpass so that eastbound bicycles are routed along the park's south edge, and must make a soft left turn if they wish to travel along the park's west edge). This re-route is shown in Figure 7.
- 2. Apply pavement markings for visual and tactile effect to: a) slow bicycle traffic entering the park from
 - the west, and b) delineate pedestrian crossings and areas with high foot traffic (see Figure 6).
- 3. Wayfinding signs should be added to reinforce use of the new route. Potential locations include the location of proposed trail revision within Aubrey Davis Park (to guide both eastbound and westbound traffic), and the south and north ends of the 76th Ave SE overpass (to route bicycle traffic to/from the I-90 trail alignment on the freeway's south side).
- 4. This proposed route would require a transition from the 12'-wide trail entering the park's west side to the 10'-wide trail on the park's south side.



Figure 7. Pavement revised to route bicycle traffic to park's south edge

- 5. Remove low plantings between the parking areas the park, converting the space to compacted crushed rock (or pavement) to provide a mixing zone.
- 6. Widen out the pathway and create a larger mixing zone, demarcated with a painted pattern to set the space off visually (see Figure 8).



Figure 8. Example of painted mural along a trail. (Charlotte Rail Trail) SOURCE: http://www.charlotterailtrail.org/projects/jessie-katey

Mercer Island Bike-Ped Conflict Study

Planning Level Cost Estimates

7/24/2017

By: Jakob Ward and Kristen Lohse

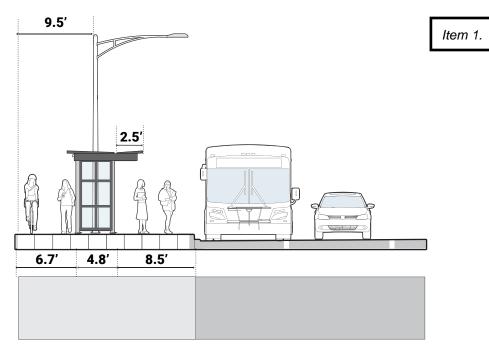
Checked by: Craig Schoenberg, P.E. and Kenneth Loen, P.E.

Park and Ride								
Item	Unit	U	Init Cost	QTY	TO	ΓAL		SUM
Striping							\$	12,140
Thermoplastic Pavement Marking Lines (4")	LF		\$1	100		\$100		
Thermoplastic Pavement Marking Bicyclist Symbol	EA		\$880	7		\$6,160		
Thermoplastic Pavement Marking Pedestrian Symbol	EA		\$880	6		\$5,280		
MMA SLOW Legend	EA		\$150	2		\$300		
MMA LOOK Legend	EA		\$150	2		\$300		
Relocation							\$	5,500
Bus Stop Relocation	EA		\$2,000	2		\$4,000		
Street Furniture Relocation	EA		\$500	3		\$1,500		
81st Ave NE Raised Crossing	SF			940			\$	12,960
Site Preparation (Sawcut, Demo, Excavation)	CY	\$	100	70	\$	7,000		
Aggregate Base Course	CY	\$	40	35	\$	1,400		
Asphalt Base Course	TON	\$	70	36	\$	2,520		
Asphalt Surface Course	TON	\$	85	24	\$	2,040		
N Mercer Way Crossing							\$	11,680
Site Preparation (Sawcut, Demo, Excavation)	CY	\$	100	30	\$	3,000		
Construct sidewalk	SY	\$	100	15	\$	1,500		
Curb ramp	EA	\$	7,000	1	\$	7,000		
Crosswalk striping	LF	\$	1	180	\$	180		
Signage							\$	2,000
Sign Panel (Class I)	EA	\$	150	8	\$	1,200		
Steel Sign Post (2x2 Inch Tubing)	EA	\$	100	8	\$	800		
							\$	44,280
Green Pavement Markings								
Option 1 - Paint	SF	\$	2	2500	\$	5,000		
Option 2 - Thermoplastic	SF	\$	7	2500	\$	17,500		
Option 3 - MMA or DLPM	SF	\$	10	2500	\$	25,000		
TOTALS								
With Option 1 surfacing							\$	49,280
With Option 1 surfacing With Option 2 surfacing							\$	61,780
With Option 3 surfacing With Option 3 surfacing							\$	69,280
with option 5 surfacing							٠	03,280

Aubrey Davis Park								
Item	Unit	U	nit Cost	QTY		TOTAL	,	
Striping								\$410
Thermoplastic Pavement Marking Lines	LF		\$1	110		\$110		
MMA SLOW Legend	EA		\$150	2		\$300	,	
Physical Construction								
Revise paving to reroute bicycle traffic	SF			1050			\$	14,548
Site Preparation (Sawcut, Demo, Excavation)	CY	\$	100	77	\$	7,700		
Aggregate Base Course	CY	\$	40	39	\$	1,560		
Asphalt Base Course	TON	\$	70	39	\$	2,730	,	
Asphalt Surface Course	TON	\$	85	26	\$	2,210	,	
Geotextile Filter Cloth	SY	\$	3	116	\$	348	,	
Remove low-growing shrubs/groundcovers near parking areas and replace with compacted crushed rock or pavement	SF			2900			\$	4,300
Remove Shrubs/Groundcover	CY	\$	20	107	\$	2,140		
Compacted Crushed Rock	CY	\$	40	54	\$	2,160		
Sawcut and create new plaza area, paved in asphalt or concrete, with stamped/painted pattern	SF			4800			\$	90,445
Site Preparation (Sawcut, Demo, Excavation)	CY	\$	75	356	\$	26,700		
Aggregate Base Course	CY	\$	40	178	\$	7,120		
Asphalt Base Course	TON	\$	70	182	\$	12,740		
Concrete Surface Course	TON	\$	85	121	\$	10,285		
Painted	SF	\$	7	4800	\$	33,600		
Signage							\$	1,000
Sign Panel (Class I)	EA		150	4	\$	600		
Steel Sign Post (2x2 Inch Tubing)	EA		100	4	\$	400		
TOTAL								110,703

EXISTING CONDITION* looking east

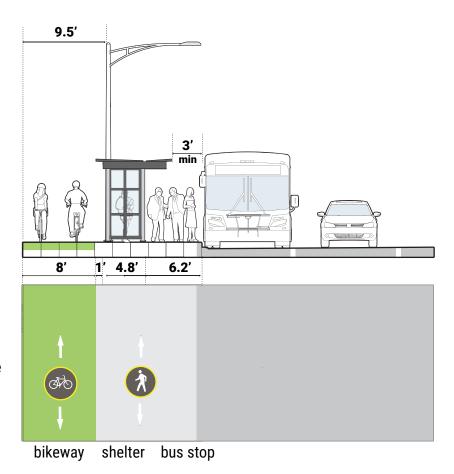
*Dimensions are approximate



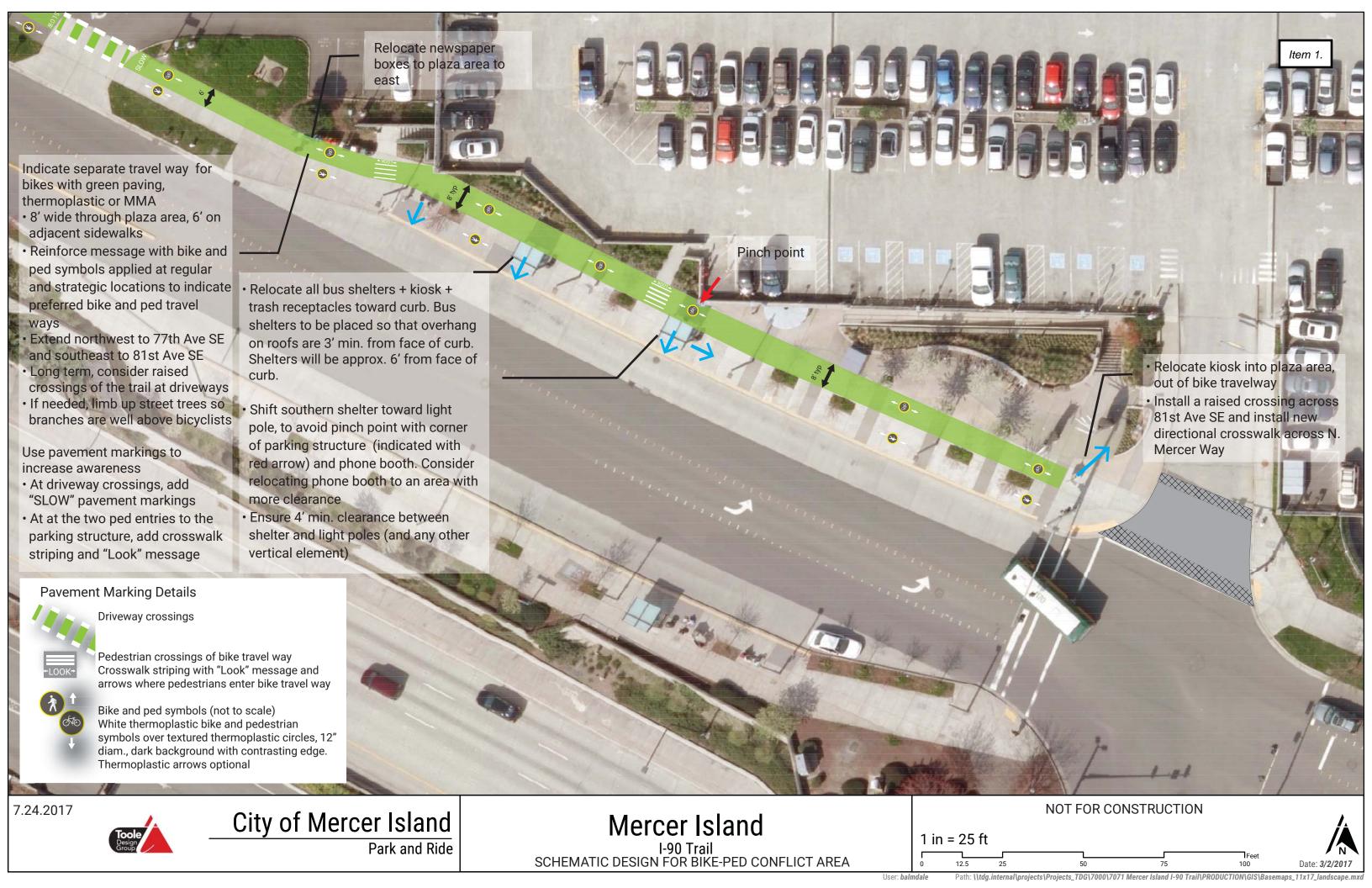
sidewalk shelter bus stop


PROPOSED CROSS SECTION* looking east

- Shift transit shelters and associated amenities toward curb
- Demarcate 8' (typ). bike travelway
- 3' min. clearance between bus and shelter roof/overhang is critical dimension. Adjust bikeway dimension as required to maintain 3' clearance
- *Dimensions are approximate













	Item 1.
APPENDIX H	
FACILITIES ASSESSMENT	
















105 South Main Street, Suite 323 · Seattle, WA 98104 · 206.624.4222 (p) · 206.624.4226 (f) info@RolludaArchitects.com (e) · www. RolludaArchitects.com (w)

City of Mercer Island Aubrey Davis Park Master Plan Facility Condition Assessment

GENERAL

On October 17, 2018 representatives from Rolluda Architects conducted a site visit to Aubrey Davis Park for the purpose of conducting a facility assessment of the existing restroom and picnic shelter structures. They were accompanied by Paul West, Interim Director/Parks Superintendent for the City of Mercer Island, who provided anecdotal history for the performance of the structures.

DESCRIPTION OF BUILDINGS

Restroom

The restroom building construction consists of a concrete slab-on-grade, concrete masonry unit walls (CMU) up to 8 feet high on the exterior walls and up to roof structure on the interior walls, built-up wood roof structure with a batten seam metal roof. The exterior walls above the CMU are framed with 4x4 posts at 4 feet on center with cedar louvered infill panels in between the posts. The built-up roof structure consists of 4x8 rafters at 4 feet on-center with 2x6 sandwiched on either side. 2x4 purlins at 1 foot on-center are layered perpendicular to the rafters and another layer of 1x4 purlins at 1 foot on-center lie perpendicular to the 2x4s. Plywood sheathing and a batten seam metal roof form the final layers of the roof. There is a fiberglass sandwiched skylight over each restroom space. The ceiling in the restroom areas is exposed to roof structure while the storage/shop area and pipe chase have a plywood ceiling at the 8 foot height with attic space above. Programmatically, the building accommodates a men's restroom, women's restroom, pipe chase, and a maintenance storage/shop area.

The interior of the restrooms consists of a sealed concrete floor slab, painted CMU walls, and stained wood structure ceiling. The restrooms, storage/shop area, and the pipe chase have painted hollow metal doors and door frames. The restrooms are equipped with stainless steel plumbing fixtures: 1 sink, 2 urinals, and 1 water closet on the men's side; 1 sink, 3 water closets on the women's side. The urinal screens and the side walls of the toilet partitions are constructed with 6-foot-high CMU, while the fronts of the toilet partitions are floor-mounted, overhead-braces partition walls. There is a wall-hung stainless steel drinking fountain on the exterior wall between the entries to the restrooms

The building is unheated except for a small ceiling-hung unit heater in the corner of the storage/shop area.

Picnic Shelter

The picnic shelter construction consists of a concrete slab-on-grade, 6 concrete columns up to 8 feet high at the perimeter, built-up wood roof structure with a batten seam metal roof. The built-

up roof structure consists of double 2x beams running the length of the structure and double 2x cross beams at each column, 4x8 rafters at 4 feet on-center with 2x6 sandwiched on either side. 2x4 purlins at 1 foot on-center are layered perpendicular to the rafters and another layer of 1x4 purlins at 1 foot on-center lie perpendicular to the 2x4s. Plywood sheathing and a batten seam metal roof form the final layers of the roof.

There is a 2-foot-high concrete wall centered along the column at 2 sides of the shelter. There are 4 fixed picnic tables beneath the roof structure. The tables have a center painted steel structure that supports the table and 4 cantilevered benches. Each table can accommodate up to 8 people.

BUILDING ASSESSMENT

Restroom

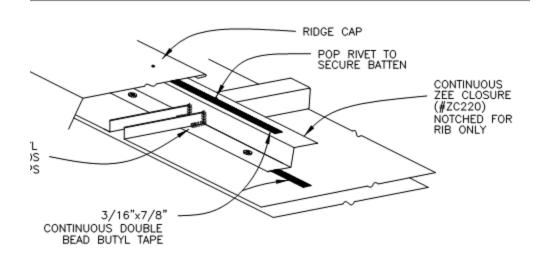
The building appears to have been well maintained but is showing its age, which is estimated to be close to 30 years old. The concrete slab is in good shape with only minor cracking, probably due to the initial shrinkage when the slab was poured.

The CMU wall are also in good condition and well maintained. It appears that if any graffiti appears, the City addresses it relatively quickly. Pressure washing the CMU and resealing it could freshen up the appearance.

The wood structure is in good condition, with only limited areas that show signs of deterioration due to weather exposure. This is likely due to the generous overhangs that protect the wood for the most part. There is some water staining around skylights, but it wasn't clear if it is an ongoing issue or one that has already been addressed. There was one area on a rafter in the men's room that had graffiti. The wood could be cleaned per Master Painters Institute's (MPI) MPI RSP-13, and 2 and refinished with a suitable sealer, and mildew growth should be treated as outlined in MPI RSP-9. There is also a certain beauty to the natural patina of the wood.

The hollow metal doors and door frames are in fair condition. The large double doors to the storage/shop area have been dented along the lower half and appear to sag slighting in the center due to the width of each leaf (wider gap at the bottom of the door at the meeting stiles). If the door is binding, replacement should be considered. Weather stripping along the bottom of the door is torn and should be replaced.

There are several battens on the roof that have slipped down, exposing the roof panel joints. The exposed joints are a point for water entry, so this condition should be addressed immediately. There should be a "Z" closure strip covered by the ridge cap. The batten should be attached to this closure strip, holding them in place. The specific detail should be confirmed with the roof manufacturer.



Mildew growth on the metal roof should be removed according to manufacturer's instructions to prolong the life of the finish.

The drinking fountain is leaking and the water is staining the CMU beneath the fixture. Due to the leak water doesn't reach the fountain spout.

Picnic Shelter

The structure appears to have been well maintained but is showing its age which, like the restroom, is estimated to be close to 30 years old. The concrete slab is in good shape with only minor cracking, probably due to the initial shrinkage when the slab was poured.

The concrete columns are in good condition.

The wood structure is in good condition, with only limited areas that show signs of deterioration due to weather exposure. There are some water stains around eaves that appear to be caused by a current ongoing issue. The source of the water should be identified immediately and the issue remedied, or further deterioration of the wood structure will occur. The wood could be cleaned per Master Painters Institute's (MPI) MPI RSP-13, and 2 and refinished with a suitable sealer, and mildew growth should be treated as outlined in MPI RSP-9.

There are several battens on the roof that have slipped down, exposing the roof panel joints. The exposed joints are a point for water entry, so this condition should be addressed immediately. There should be a "Z" closure strip covered by the ridge cap. The batten should be attached to this closure strip, holding them in place. The specific detail should be confirmed with the roof manufacturer.

	Item 1.
ADDENIDIY I	
APPENDIX I	
ARTS & CULTURE VISION DOCUMENT	

DRAFT as of 10.04.19

A New Vision for Arts and Culture in Aubrey Davis Park

Since its creation, the "Park on the Lid", or Aubrey Davis Park, has been a primary location for Islanders to engage with arts and culture. As the I-90 construction neared completion in 1991, the city formed an I-90 ARTway Task Force to identify and implement public art opportunities throughout the corridor. Today, the park features nearly 25% of the City's public art collection, stretching from *Playful Pup* by Gary Lee Price at the west end to *Gift of Reflection*, a steel sculpture by David Govedare at the east boat launch.

The first phase of public art opportunities in the park opened in 1995 as the I-90 Outdoor Sculpture Gallery. The new gallery was intended to enhance the Town Center portion of the park with public art and to enrich the Island's sense of community.

In 1998 the I-90 ARTway Task Force and Mercer Island Arts Council published a vision statement for the I-90 Sculpture Gallery. The vision emphasized enhancing open spaces, celebrating the unique landscape opportunity, and providing positive public art experiences for the broadest possible audience. The first keystone sculpture, *Primavera II* by Roslyn Mazzilli, was acquired through donations and grants, demonstrating the community's commitment to public art.

The gallery was renamed the Greta Hackett Outdoor Sculpture Gallery in 2017 in honor of the long-time Island resident who was integral in founding the arts space. The gallery showcases more than a dozen works of art and remains a focal point of the arts experience in Aubrey Davis Park.

Building on this rich history of providing positive public art opportunities in Aubrey Davis Park and recognizing that the park itself has become a treasured cultural resource in the community, the Mercer Island Arts Council has set forth this updated vision for art in the park:

Create and strengthen community connections through arts and culture.

Be it landscape art or interpretive signage, sound installation, or seasonal foliage, this vision reflects a broader plan to use arts and culture to deepen community connections to the park. This document elaborates on this vision by outlining four tenets to guide how arts and culture can create and maintain a sense of place in Aubrey Davis Park.

Tenets

- 1. Provide welcoming and inclusive spaces to express and experience creativity.
- 2. Experience nature and art through all seasons.
- 3. Cultivate an art-inspired environment.
- 4. Celebrate our Island past, present, and future.

Provide welcoming and inclusive spaces to express and experience creativity.

Stretching from bridge-to-bridge on the north end of the Island, Aubrey Davis Park offers a prime place for community gathering and connection. Arts and cultural activities can be used to inspire park users to get to know each other, to engage in meaningful dialogue, and to forge bonds with the park itself. Moreover, arts-based solutions for signage and park facilities can also be employed to inspire creativity and interest beyond traditional sculptures and new events.

Objectives

- Community Gathering
- Artmaking & Creative Expression
- Design for Inclusion

Possible Opportunities

- Art and arts spaces as landmarks and focal points for community gathering
- Art and arts experiences that encourage exploration and discovery
- Community engagement in the public art selection and creation process
- Interactive art installations for everyone
- Accessibility year-round through lighting features and installations, artful shelter structures, and art-inspired safety elements (ex. Designed paths to signal traffic crossings)
- Art-inspired and creative elements incorporated into wayfinding and facilities

Experience nature and art through all seasons.

The park serves as an oasis - a place where Islanders, commuters, regional neighbors, and others can escape from urban life. Current and future arts and culture features should complement the park's natural landscape and offer ways to interact with nature and experience tranquility. Those experiences should be available in all seasons. Using arts and culture as a tool, park accessibility can be improved so visitors can discover something new year-round.

Objectives

- Seasonal Experiences and Discoveries
- Sustainable Art Practices
- Exploration & Discovery

Potential Opportunities

- Art integrated with natural landscapes
- Noise mitigation through art installations and features (ex. Sound installations and rainwater collection features)
- Art that reacts to and embraces the weather solar, rainwater, wind
- Landscape and foliage that create a visual art experience
- Interactive art features that engage all senses (ex. Edible plants and climbable or touchable artwork)

Cultivate an art-inspired environment.

Whether exploring one of the park's many works of public art or attending events in the outdoor sculpture gallery, community members already have many opportunities to engage with arts and culture in Aubrey Davis Park. Expanding on this artistic atmosphere through intentional curation and community-driven activities helps make the park a place community members want to visit and explore.

Objectives

- Performances & Events
- Public Art
- Artmaking

Potential Opportunities

- Showcase and build off existing artwork to create new experiences
- Provide spaces for arts events and performances
- Explore temporary art projects to inspire public engagement and expression
- Engage community members in the public art selection and creation process
- Provide opportunities for local artists

Celebrate our Island - past, present, and future.

From legends shared by the Duwamish who foraged and hunted on the Island to Aubrey Davis's legacy of establishing the "Park on the Lid," the park has many stories to tell. Uncovering and highlighting these stories fosters community understanding of the Island's rich history and offers more opportunities to honor our place. With arts and cultural activities, we can build a bridge between past, present, and future, allowing future Islanders and regional neighbors to embrace the park.

Objectives

- Connect and Support the Island's Diverse Cultures
- Art that Reflects Natural and Cultural Heritage
- Pride Honor Our Place

Potential Opportunities

- Introduce cultural events in collaboration with the community
- Design wayfinding and interpretive signage that tells the story of the Island and its people
- Strengthen partnerships with Mountains to Sound Greenway and local community groups
- Create areas for remembrance and reflection

	Item 1.
APPENDIX J	
ARTS & CULTURE OPPORTUNITIES	

<u>Aubrey Davis Park – Art placement within the boundaries of the Park.</u>

A combination of work that offers a diversity of style, permanent to temporary, balance of experiences through the park and contrast in style and approach. Highlight existing work, create new opportunities.

Use art as a connector for the overall park and to draw users through. Consider a variety of users and ages, programming and changed civic experiences.

Enhances design features and infrastructure with artworks that are substantive and timeless.

Consider art as wayfinding at gateways into the park that can be tied to an artist or graphic designer to create a unique unified identity. Themes that respect nature are of interest to the Arts Council and community. Consider multi lingual and indigenous language signs for larger use and understanding of site in historical context.

Tie signage to regional links - transportation, city center, bike and pedestrian trails.

Examples such as but not limited to:

Lighting or sound (sustainable methods such as solar when possible)

Consider seasonal changes – when is light at peak, how to harness that. When does the site need more lighting seasonally.

Consider this work in underpasses, under I-90, at boat launch, park entries

Artwork that works in concert with nature, trees, view

Appreciation of the parks natural assets and position to unique land and water views.

Existing Art

Consider tours led by creatives to learn and explore what exists at the site.

Engagement or residencies to create temporary work that encourages exploration through the park.

Interactive

Artwork that enhances play and recreational space – all ages

Can it create ambiance or combat sound pollution (under I-90, or highlight connection to water)

Infrastructure

I-90, Mountain to Sound Trail.

The Stacks are an amazing, unique community asset that can be projected or painted on or provide an interactive stage for performances at the site that create community gathering and new shared community events at the site.

Individual zones of interaction throughout the park:

Segments 1 & 8 and throughout park:

Functional – draw off what exists or needs are – unique bike racks, artist designed signal boxes, seating, unique lighting fixtures, shelters, comfort stations, water amenities (fountains for people and pets) – these all create elements that tie to the wayfinding component.

Gateway/Signage: Unique artist or designer created wayfinding that ties the park together from point to point and areas in-between. Gateway artwork or pieces that indicate arrival/departure at the park

Segment 2:

If play area expands utilize this as an opportunity to bring in artist designed, interactive elements or play space that is usable at all ages.

Consider existing wall as site for art – is it graphic? Or does it take on a more natural approach? Consider this site for a green/living wall.

Consider an artist designed viewing platform or stopping point from the tennis courts.

Towers are a great location for ongoing community gathering, temporary art in the form of yearly murals on the towers, projections or lighting during the winter months.

A space for concerts and other cultural creatives to program the space for performative work (music, dance...) in the summer and better weather months.

Segment 3:

artwork that is on a pedestrian scale that acts as an entry or gateway to the park

Underpass of trail can utilize lighting as art which will increase visitor perception of safety

Segment 4:

Create an intervention that provides a place for gathering – a community connection and meet up point. Also clear signage & graphics that provide info about the park but also connect to the town.

Work here that considers pedestrian scale and encourages visitors to explore the park, or conversely the town after exiting the park.

Segment 5:

Artwork that works off the trees and nature in this site.

Signage as pass through.

Segment 6:

Possible natural play area or small earthwork for community meet up.

Art that frames and considers natural views and connection to this place in the region.

Artwork that considers the connection to water and land.

Segment 7:

Consider seasonal or temporary art that considers natural interventions and work with the trees and landscape.

Signage that connects to regional trails, other cities, the waterfront

Segment 8: Lighting or sound interventions to combat overpass and sound from highway. Does the work have an interactive component?

Possible seasonal temporary art on the water (that respects nature)

Consider view over I-5 and link to the region and special views.

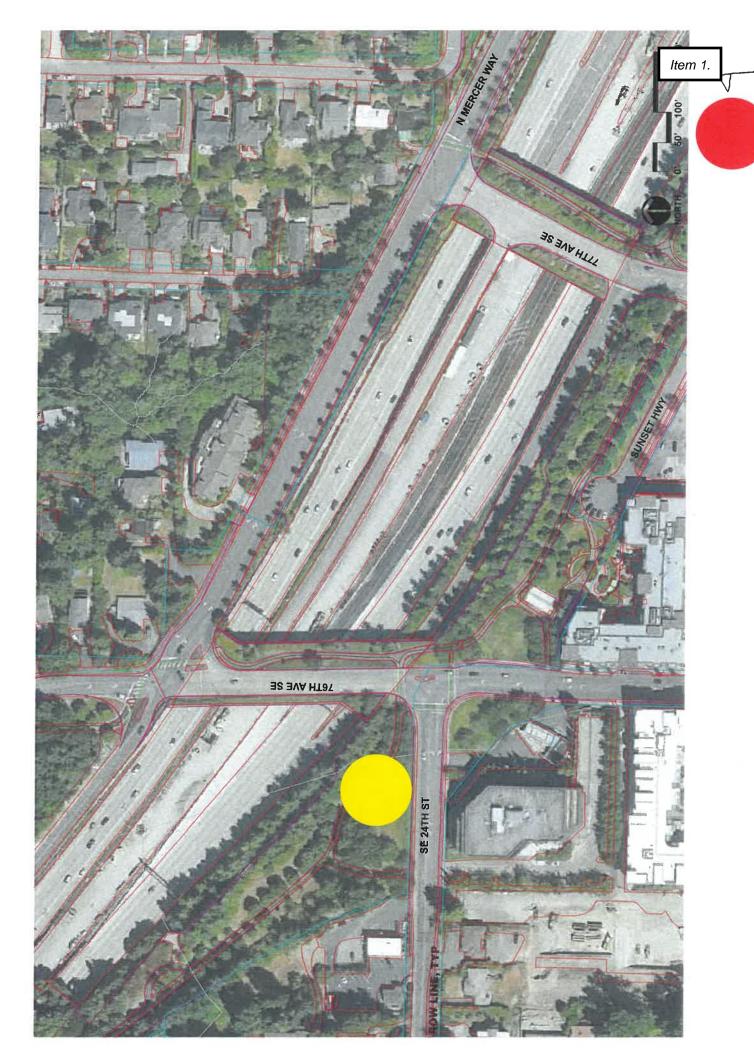
Color key for art – suggestions by site:



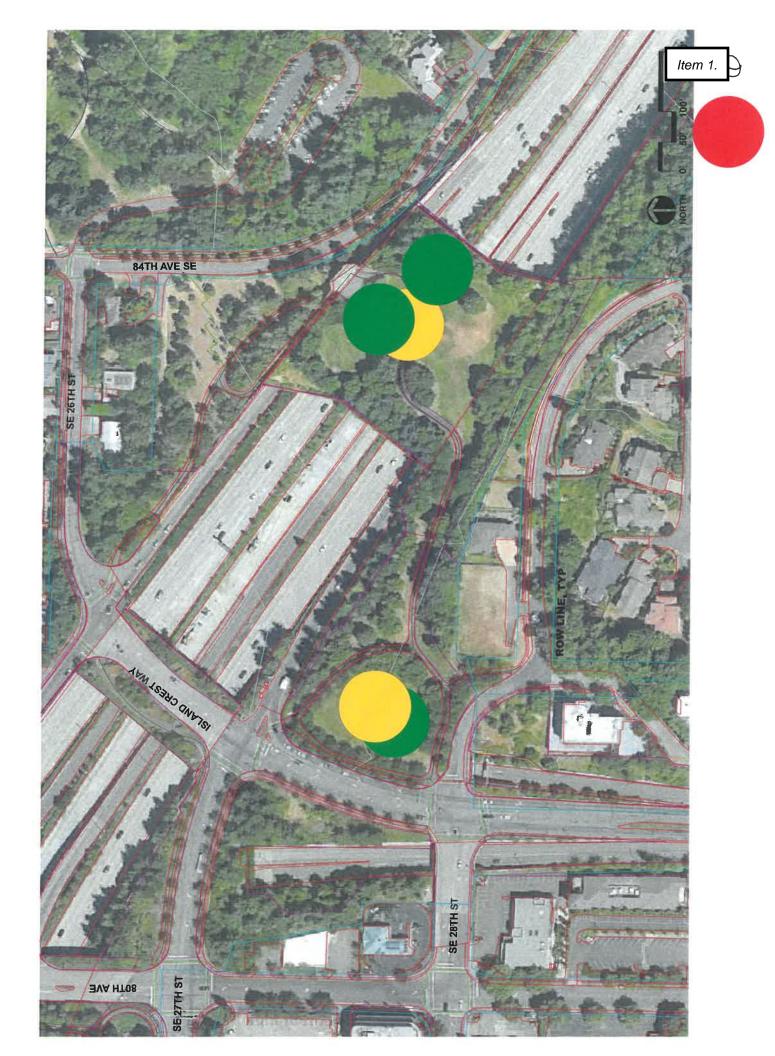


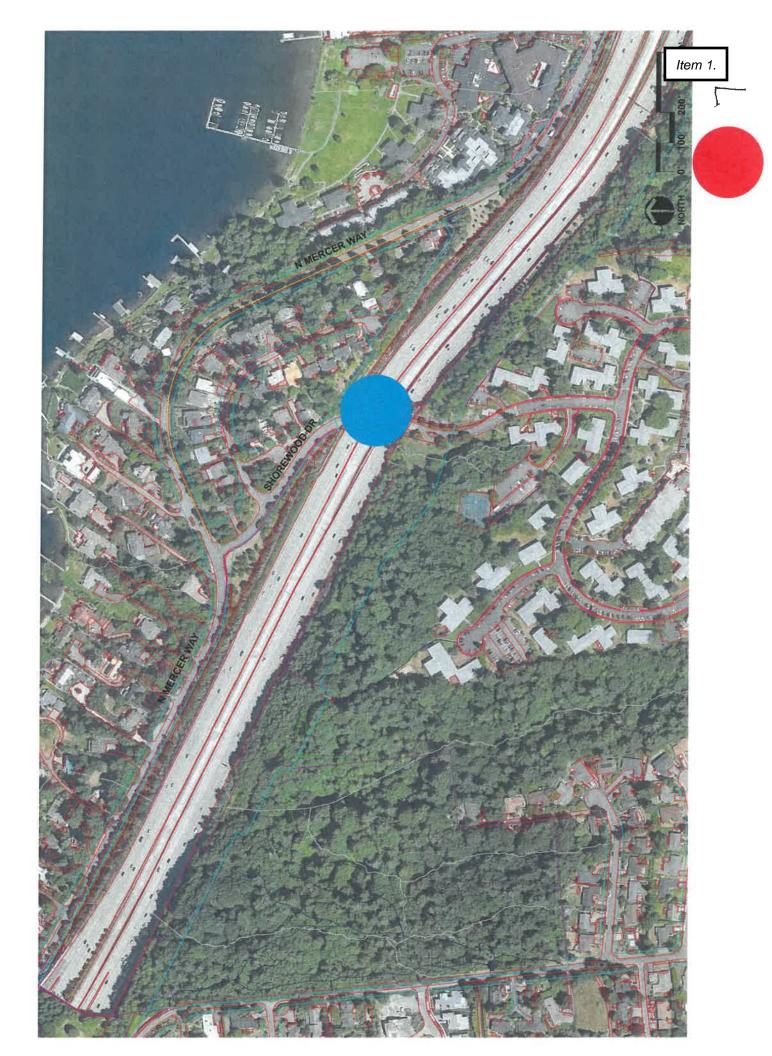


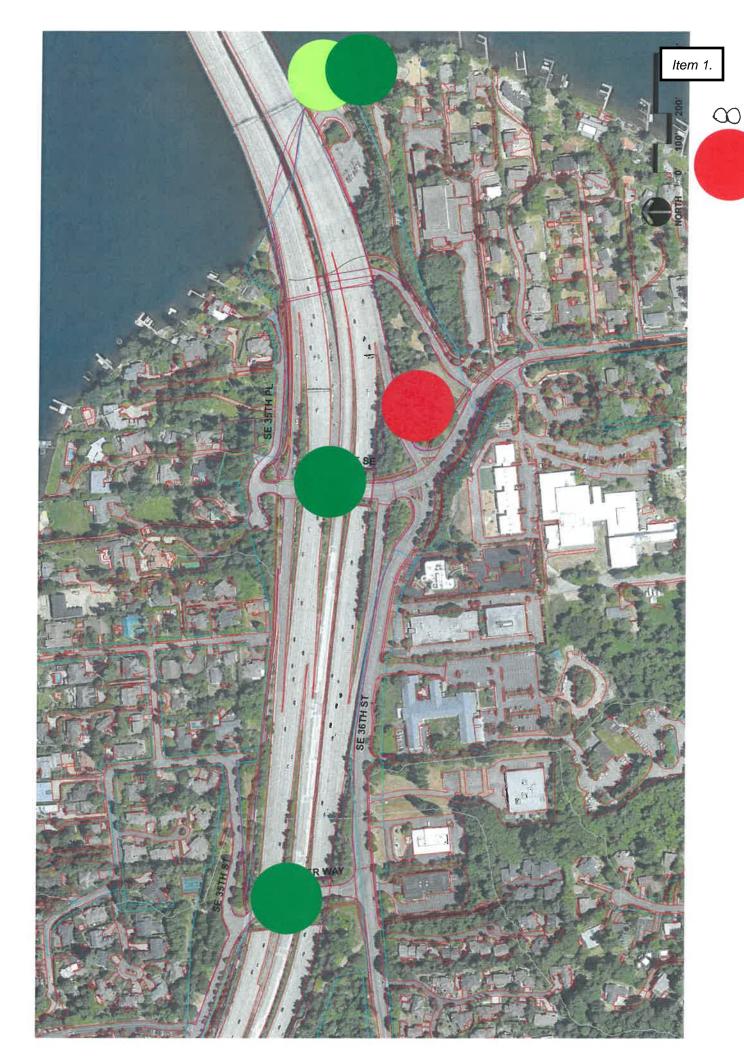












	Item 1.
APPENDIX K COMMUNITY OUTREACH EVENTS	

Aubrey Davis Park Master Plan kickoff

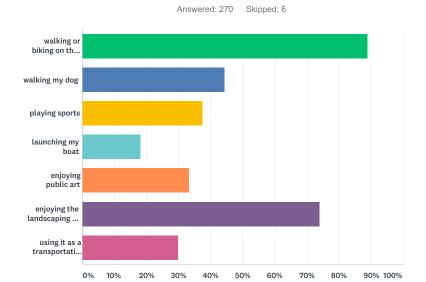
1 Item 1.

Q1 OPTIONAL: Please give us the best way to contact you

Answered: 146 Skipped: 130

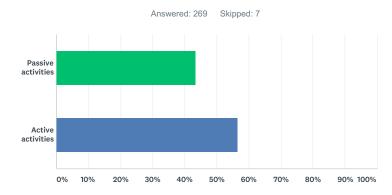
ANSWER CHOICES	RESPONSES	
Name	97.26%	142
email	98.63%	144
phone number	69.86%	102

Q2 What park activities interest you? (select all that apply)



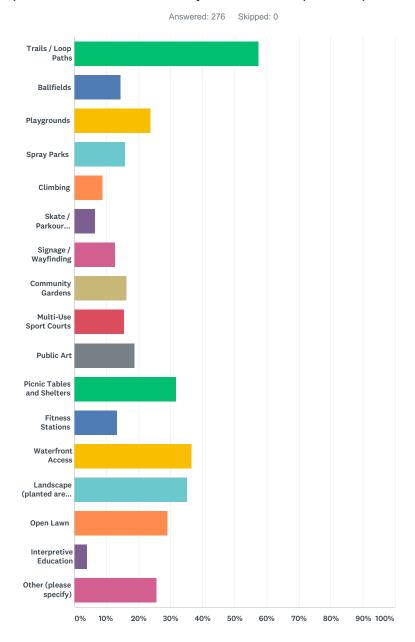
ANSWER CHOICES	RESPONSES	
walking or biking on the trail	88.89%	240
walking my dog	44.44%	120
playing sports	37.41%	101
launching my boat	18.15%	49
enjoying public art	33.33%	90
enjoying the landscaping and scenery	74.07%	200
using it as a transportation route (by foot or bike) off-island	30.00%	81
Total Respondents: 270		

Q3 When you visit a park, do you typically enjoy passive activities (birdwatching, picnicing etc.) or active activities (sports, playground, etc.)?



ANSWER CHOICES	RESPONSES	
Passive activities	43.49%	117
Active activities	56.51%	152
TOTAL		269

Q4 Of the following amenities, which of the following would you like to see improved or added in Aubrey Davis Park? (select up to 5 total)



ANSWER CHOICES	RESPONSES	
Trails / Loop Paths	57.61%	159
Ballfields	14.49%	40
Playgrounds	23.91%	66
Spray Parks	15.94%	44
Climbing	8.70%	24
Skate / Parkour Elements	6.52%	18
Signage / Wayfinding	12.68%	35
Community Gardens	16.30%	45
Multi-Use Sport Courts	15.58%	43
Public Art	18.84%	52
Picnic Tables and Shelters	31.88%	88

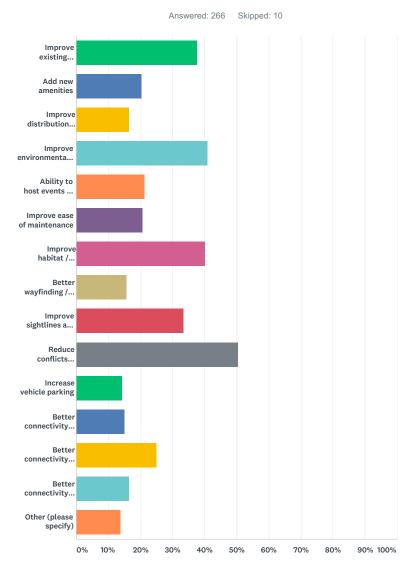
Aubrey Davis Park Master Plan kickoff

Fitness Stations	13.41%	37
Waterfront Access	36.59%	101
Landscape (planted areas, trees, etc.)	35.14%	97
Open Lawn	28.99%	80
Interpretive Education	3.99%	11
Other (please specify)	25.72%	71
Total Respondents: 276		



6
Item 1.

Q5 Master plans often involve "guiding principles" that help shape and prioritize design ideas. Please select your top 5 guiding principles below.



ANSWER CHOICES	RESPONSES	
Improve existing amenities	37.59%	100
Add new amenities	20.30%	54
Improve distribution of amenities	16.54%	44
Improve environmental sustainability	40.98%	109
Ability to host events and festivals	21.43%	57
Improve ease of maintenance	20.68%	55
Improve habitat / ecological systems	40.23%	107
Better wayfinding / signage	15.79%	42
Improve sightlines and visibility along trails and open space	33.46%	89
Reduce conflicts between trail users and other pedestrians	50.38%	134
Increase vehicle parking	14.29%	38
Better connectivity to adjacent neighborhoods	15.04%	40
Better connectivity to Town Center	25.19%	67
Better connectivity to transit	16.54%	44

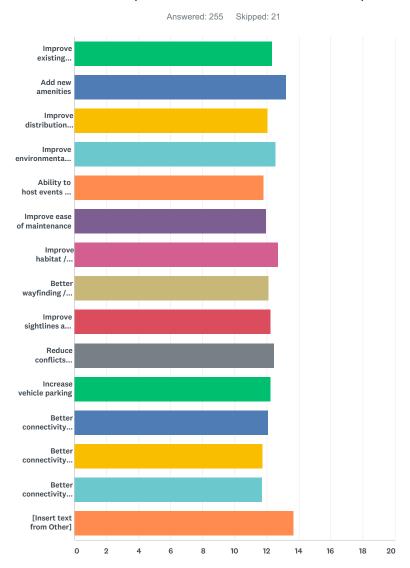
Aubrey Davis Park Master Plan kickoff

Other (please specify)	13.91%	37
Total Respondents: 266		

Item 1.

8
Item 1.

Q6 Please rank your answers from the previous question. A rank of 1 means "Most Important" and 5 means "Least Important."



	1	2	3	4	5	6	7	8	9	10	11	12	13	14	N/A
Improve existing amenities	26.09% 24	23.91% 22	20.65% 19	13.04% 12	15.22% 14	0.00%	0.00%	0.00%	0.00%	0.00%	0.00%	0.00%	0.00%	0.00%	1.09%
Add new amenities	46.00% 23	38.00% 19	12.00% 6	2.00% 1	2.00% 1	0.00%	0.00%	0.00%	0.00%	0.00%	0.00%	0.00%	0.00%	0.00%	0.00%
Improve distribution of amenities	9.30% 4	23.26% 10	39.53% 17	13.95% 6	11.63% 5	0.00%	0.00%	0.00%	0.00%	0.00%	0.00%	0.00%	0.00%	0.00%	2.33%
Improve environmental sustainability	25.74% 26	30.69% 31	19.80% 20	19.80% 20	3.96% 4	0.00%	0.00%	0.00%	0.00%	0.00%	0.00%	0.00%	0.00%	0.00%	0.00%
Ability to host events and festivals	14.29% 8	17.86% 10	17.86% 10	23.21% 13	21.43% 12	0.00%	0.00%	0.00%	0.00%	0.00%	0.00%	0.00%	0.00%	0.00%	5.36%
Improve ease of maintenance	9.43% 5	26.42% 14	28.30% 15	18.87% 10	15.09% 8	0.00%	0.00%	0.00%	0.00%	0.00%	0.00%	0.00%	0.00%	0.00%	1.89%
Improve habitat / ecological systems	41.35% 43	21.15% 22	14.42% 15	16.35% 17	6.73% 7	0.00%	0.00%	0.00%	0.00%	0.00%	0.00%	0.00%	0.00%	0.00%	0.00%

Aubrey Davis Park Master Plan kickoff 9 Better 19.51% 19.51% 26.83% 17.07% 14.63% 0.00% 0.00% 0.00% 0.00% 0.00% 0.00% 0.00% 0.009 Item 1 wayfinding / 11 0 0 0 signage 0.00% 0.00% 0.00% Improve 21.59% 27.27% 15.91% 19.32% 13.64% 0.00% 0.00% 0.00% 0.00% 0.00% 0.00% 2.27% sightlines and 24 0 0 19 14 0 0 visibility along trails and open space Reduce 29.60% 25.60% 20.80% 11.20% 12.80% 0.00% 0.00% 0.00% 0.00% 0.00% 0.00% 0.00% 0.00% 0.00% 0.00% conflicts 37 32 26 14 16 between trail users and other pedestrians Increase 20.59% 38.24% 2.94% 23.53% 14.71% 0.00% 0.00% 0.00% 0.00% 0.00% 0.00% 0.00% 0.00% 0.00% 0.00% vehicle parking 20.51% 41.03% 12.82% 0.00% 0.00% 0.00% 0.00% Better 12.82% 12.82% 0.00% 0.00% 0.00% 0.00% 0.00% 0.00% connectivity to 16 0 0 0 adjacent neighborhoods Better 10.94% 26.56% 14.06% 21.88% 25.00% 0.00% 0.00% 0.00% 0.00% 0.00% 0.00% 0.00% 0.00% 0.00% 1.56% connectivity to 17 9 14 16 0 0 0 0 0 0 0 0 0 Town Center Better 0.00% 9.09% 20.45% 25.00% 25.00% 20.45% 0.00% 0.00% 0.00% 0.00% 0.00% 0.00% 0.00% 0.00% 0.00% connectivity to 11 11 9 0 0 0 0 transit [Insert text 78.38% 13.51% 8.11% 0.00% 0.00% 0.00% 0.00% 0.00% 0.00% 0.00% 0.00% 0.00% 0.00% 0.00% 0.00% from Other] 0 0 29 0 0 0

Q7 Please finish the following sentence: I love Mercer Island because . . .

Answered: 230 Skipped: 46

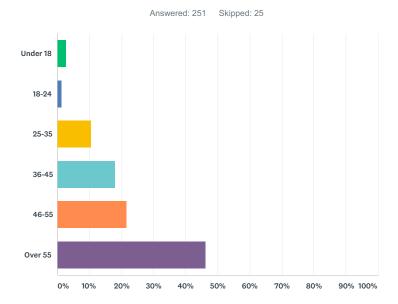
Aubrey Davis Park Master Plan kickoff

11 Item 1.

Q8 Is there anything else you would like us to consider as we develop a new master plan for Aubrey Davis Park?

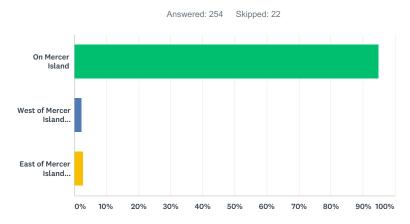
Answered: 157 Skipped: 119

Q9 What is your age?



ANSWER CHOICES	RESPONSES	
Under 18	2.79%	7
18-24	1.20%	3
25-35	10.36%	26
36-45	17.93%	45
46-55	21.51%	54
Over 55	46.22%	116
TOTAL		251

Q10 Where do you live?



ANSWER CHOICES	RESPONSES
On Mercer Island	94.88% 241
West of Mercer Island (Seattle, Shoreline, Burien, etc.)	2.36% 6
East of Mercer Island (Bellevue, Renton, Kirkland, etc.)	2.76% 7
TOTAL	254

Aubrey Davis Park Master Plan

Trails Public Forum | SUMMARY

September 25, 2018

Topic	Comment Summary
Trail section	 14' wide paved with 2' wide shoulders Separated 6' wide crushed surface trail where space allows Provide different types of trail types and experiences for different trail users Include a bypass route with improved on-road bike facilities along N and W Mercer Way and provide connections between the bypass route and the trail to allow a variety of choices Improve all trail intersections and conflict zones for safety and accessibility Provide looped trails within the park as well as the regional connections Regional trail route preferred to stay on the north side with south side more secondary access Extend trail on south side from Island Crest Way to City Hall and the waterfront
Trail amenities (north and south)	 Benches Picnic areas Wayfinding Interpretive / educational elements Pedestrian lighting Activation / programming of open spaces along the trail Create destinations along the corridor Additional restrooms locations should be considered
The trail experience should feel	Safe, serene, green, effective, protective, attractive, natural, balance of users, users separated, shared, not a thru park, fun, fast, calm, shaded, secure, predictability, connected, welcoming, accessible



1

Trail users should include everyone...

• Walkers; walk commuters (to the bus / park-n-ride); skate boarders, scooters, kids on bikes, ride share (uber/lyft) waiting person, travelers (ie, w/ luggage), dogs-walkers, rollerblades, picnic-ers, kids learning to ride bikes, neighbors, high speed cyclists, recreation-ers, seniors, event participants and racers (ie, 5K to marathons), bike share users, visitors to Mercer Island (arriving by trail), group riders, e-bike riders (or e-scooters, e-boarders, etc.)

The trail character should be...

- Urban, natural, green, have destinations, horticultural, separate paths for separate users, countryside, central park, benches, signed / wayfinding / rules, surface differences, less asphalt
- Unified but with some highlights of distinction for context of park areas, trail only corridors, and urban centers

Trail safety

- Improve sightlines and sight distances, especially around curves and on slopes
- Improve accessibility overall and provide step-outs or rest areas where needed
- Improve accessibility and safety at intersections for all users
- Provide vegetation management to support trail safety and experience
- Provide cyclist-oriented traffic calming to reduce speeds and separate or better define different types of users

Trail connections

- Increase connections to adjacent communities and neighbors
- Make sure connections include accessible options and routes
- Create clear connections (with wayfinding) to major destinations in the Town Center, Sound Transit, Luther Burbank Park, Community Center, the waterfront, City Hall, and other locations near and far
- Reduce cyclist speeds and increase safety at all connections
- Highlight entrances into the park and connection locations



Item 1.



Aubrey Davis Park Master Plan

Trails Public Forum | MEETING NOTES

September 25, 2018

Plan Area

Notes

General

- Trail section: proposed is 14' wide paved with 2' wide shoulders and a separated 6' wide crushed surface trail where space allows
- The trail experience should be: safe, serene, green, effective, protective, attractive, natural, balance of users, users separated, shared, not a thru park, fun, fast, calm, shaded, secure, predictability, connected, welcoming
- Right now, the trail is: fractured, segmented, dangerous, noisy, confusing, cyclist / commuter focused
- Trail users include: walkers; walk commuters (to the bus / park-n-ride); skate boarders, scooters, kids on bikes, uber-waiting person, dogs, rollerblades, picnic-ers, kids learning to ride bikes, neighbors, high speed cyclists, recreation-ers, seniors, visitors to Mercer Island (arriving by trail), group riders, e-bike riders (or e-scooters, e-boarders, etc.), travelers w/ luggage
- The trail character should be: urban, natural, green, have destinations, horticultural, separate paths for separate users, countryside, central park, benches, signed / wayfinding / rules, surface differences
- There are a lot of ADA challenges on the trail now; also lot of conflicts and speeding from cyclists
- Like crushed rock path 5' 6' wide for pedestrians / non-commuters (in addition to the 14' wide paved)
- Some walkers don't like pavement
- Reduce asphalt where possible
- Make N and W Mercer Way a bypass for cyclists high speed route; bike lanes or other bike-friendly treatments
- Pushing cyclists onto N Mercer Way doesn't feel safe
- Prefer separated path for pedestrians
- Accommodate strollers in destinations
- Include mile markers
- Kiosks and wayfinding needed throughout, including to Luther Burbank Park
- Dog bags and trash cans needed
- Slow cyclists down at connection points
- Add benches, picnic all along the trail (north and south sides)



1

- Preserve trail through MKA development
- Add signage along the trail for native plants, wildlife, etc. (interpretive elements)
- Add signage for dog areas (where it is acceptable and where it is not)
- Add educational elements / interpretive signage about wetlands or streams if there
 are any in the park areas
- Gateways could be located at E Mercer Way (cul-de-sac), park-n-ride, W Mercer Way east side near playground
- Provide more info on park history
- Consider more pedestrian lighting maybe motion censored; for community and commuters; connection to Sound Transit station
- Don't put fast bikes through park, playgrounds and fields
- Provide a non-paved route from water to water

- Connection to the waterfront (to the west) needs wayfinding, more visibility
- Bicycles speeds excessive heading west; need safety and sight distances improvements, especially at the curve
- Need sight distance improvements around curve
- Can't see around on-ramp
- Add benches, picnic areas along trail on the south side of 190
- Consider a divided path on trail on the south side of 190 with soft surface for pedestrians
- Trail on south side of 190 is hard to find, many don't know its there so need better visibility, entrances, and wayfinding
- Improve the kayak / canoe launch area at the waterfront

- Intersection at W Mercer Way is confusing, needs safety and accessibility improvements, wayfinding
- Add connection or crosswalk at entrance to parking, more like midblock and more direct to the playground
- Provide an on-street route along W Mercer Way headed north (bypass route)
- Conflicts between people moving to and from the playground and bicycles trying to get through on the path, especially when the bicycle turns down W Mercer and then tries to cut back to the trail to the south
- Need more wayfinding at trail crossing to clear where bicycles should go to stay on trail or go on bypass route
- Add pedestrian lighting or bollards on trail to Town Center
- Add lights at wayfinding or other signage



- Provide loop path lawn area and connecting courts to the trail
- Provide better connection from the parking area on SE 22nd Street to the courts and open lawn area
- Do something with the stacks so more attractive, maybe a spot for covered picnic
- Create more of a gateway to the lid park at the intersection here
- Add lights along the trail (pedestrian priority but nice for pedestrians and bicycles) –
 continue through to lid connection to Luther Burbank but priority from W Mercer Way
 to the park-n-ride
- Stacks could be a focal point and draw for people if more interesting (art, trellis, canopy shelter, etc.)
- Add a bathroom near the corner of the parking and the W Mercer Way (east or west sides)
- Consider separate crossings for different users at intersection of the trail and W Mercer Way – pedestrians, EB cyclist, WB cyclist – and raised table or other approach to make it safer
- Need better sightlines and visibility where trail comes up the hill towards the parking off SE 22nd Street, difficult to see around the curve in trail
- Consider trail separated (bridge) over W Mercer Way, would reduce speed and align with higher elevation by parking lot near courts for greater separation of uses

- Need safety improvements where trail comes down the hill and around a blind corner into the restroom and field area – big conflict zone; add elements to slow down cyclists
- Don't move main regional trail to south side
- Open space used a lot next to playground
- Connect east side of fields to the south side trail
- Consider a trail-sized roundabout at conflict corner
- Need better visibility and sightlines at corner / under the overpass area
- Consider moving trail to the west of the restroom/maintenance building (around the back side) to avoid conflict with park users
- Need safety improvements to reduce speeds coming down the hill along the trail to the north side of the lid
- Need to improve connection on the south side towards the Town Center and add more wayfinding, but main trail should stay to the north side; trail on the south side could be narrower so it doesn't feel as much like the main regional trail route
- Consider programming and other opportunities in open space to the east of the playground
- Improve connection to 74th Avenue SE



- Consider more of a connection from the south side along the east edge of the lid to the main trail on the north side, this would avoid the conflict area in the middle
- Provide separated trail between bicycles and pedestrians along the south side of the open space area

- Need better crossing at off ramp to 77th Avenue SE; feels unsafe now
- Need safety improvements along trail on the north side of I90 where adjacent to N
 Mercer Way wider, better separation, trail surface improvements, visibility, etc.
- Would like to see a more direct crossing of the trail on the south side of I90 (intersection of 76th Avenue SE and SE 24th Street); prioritize the pedestrians / trail users at this intersection
- May need a trail-sized roundabout at intersection of south trail and 76th Avenue SE
- Add benches on south side
- Park-n-ride should be a walk only zone
- Include opportunity for bike-share parking

- Need directional signs / wayfinding at corner of N Mercer Way and SE 24th street for bypass route; and improve the street for a better bypass route
- Improve treatment at the bus stop in front of park-n-ride so no ride zone, priority to pedestrians – need bicycle calming, more clear signage, hierarchy of treatment to pedestrians first, etc.
- Do not encourage bicycles / trail connection along 81st Avenue SE from SE 24th Street to N Mercer Way
- Preserve the trail on the south side through this segment, but north side should be primary trail
- Improve walkways and trail connections along bridges to get from north trail to the Town Center, needs more visibility and nicer walking route as well as intersection crossing improvements so feels safer (enhanced vegetation, lighting, paving, etc.)
- Need crosswalk wider or relocated to align to the trail at intersection of SE 27th Street and 80th Avenue SE; maybe crossing flags or other safety improvements
- Add "bikes too" to stop signs when bicycles are on the street (bypass route) they forget to obey the street signs
- School buses load at park-n-ride too, so need to consider how they will function with any improvements or changes to the system, right now doesn't feel safe for school kids
- Bike parking needed at Town Center, transit area and activity zones signage and wayfinding to the bike parking and lockers needed as well
- Need safer intersection crossings for north trail
- Add a restroom at the park-n-ride or at the new Tully's development site



- Lid area is not visible from roads or other public areas, feels unsafe
- Access to this lid area is not very visible need signage, improved entry, more sightlines and views into the area, etc.
- Provide stairs from SE 28th Street into the lid area
- This feels like a pass-through but should be a destination needs activity, reason for people to be here
- Sign the pinch point so warning / added caution
- There is an existing informal trail from overlook down to roadway; steep grade
- Need better access to Covenant Shores area
- This lid feels isolated
- Need safer intersection crossings for north trail
- Opportunity area at corner of Island Crest Way and SE 28th Street, open space could be improved and help get people to use the lid area here better
- Need more formal entrance to the lid something visible from SE 28th Street
- Uses for lid area sculpture area, garden / demonstration planting, picnic, other passive uses
- Onnect from this lid down to Luther Burbank, make the connection more visible
- Need safe crossing between Luther Burbank and the open space adjacent to 190 (across N Mercer Way)
- Consider using SE 26th Street as a connection from the bypass route back to the trail
- Bypass route on street would continue on N Mercer Way through this area
- Trail on north side should include separated trail for pedestrians (soft surface) where space is available
- Continue a secondary path from the lid area along the south side of 190 through the wooded area (area has some steep slopes)
- Add signs about the history of the area at the top of the hill (base of the overlook)
- Move the bench so you can sit and still see the view at the overlook
- Add picnic area and benches to the lid area
- Add signage about history of Luther Burbank Park to the overlook area; like the signage around the community center as a good example

- Would like to see a trail through the forested area on the south side of 190
- Need more connections to the neighborhood between the north trail and N Mercer Way
- Intersections with the trail crossings need safety improvements
- This might be a good place for the bypass route to connect back into the trail so users have options for on or off trail experience (like a left turn lane for cyclists heading westbound)



- Add a westbound bike lane on N Mercer Way for improved bypass route
- Provide lighting long trail

- Improve connection to City Hall from north trail, from south secondary trail, from both east and west sides (N Mercer Way and E Mercer Way)
- Need better crosswalks, safe crossings at intersections east and west from City Hall
- Need better wayfinding so can use City Hall parking as trail head parking on weekends
- This section of the trail on the north side feels isolated, need more wayfinding, visibility, clear entrances to the trail system, etc.
- Make the trail feel more permeable to the neighborhood along this segment, more connections
- Consider parking, trailhead type improvements at the existing cul-de-sac off SE 35th
 Place, connect better to trail (short term trailhead parking)
- Need better wayfinding and letting people know there is waterfront access at east end; potential destination; better path along the water
- Improve connection, provide a clear route from trail (and City Hall) to the waterfront
- Provide lighting along trail
- Create connection to SE 40th Street
- Add a restroom at the boat launch / waterfront area
- Add lights along connection from trail to City Hall



Item 1.



Aubrey Davis Park Master Plan

Sports & Boating Public Forum |

SUMMARY

October 25, 2018

Topic	Comment Summary
Sports users include	 Walkers, school sports teams, senior sports teams, day camp users, dog owners, Special Olympics, families
Sports Amenities	 Pedestrian lighting Field improvements Nearby views Signage & wayfinding Increased parking Increased accessibility
Sports Field improvements	 Field C is the most ideal for synthetic turf and lighting improvements Field B needs a safer pedestrian crossing across W Mercer Way Create parking area for Field B Increase parking capacity at Field A Keep Field A grass; improve maintenance Add low buffer at Field A to prevent balls from running into trail Improve safety between active and passive users at all recreation areas
Water Access users include	Boaters, walkers
Water Access amenities (east and west)	 Benches Picnic areas Signage & wayfinding Pedestrian lighting Additional restrooms Increased parking Increased accessibility



1

Water Access Improvements (east)

- East boat launch is well-known and used heavily by boaters. Can increase capacity through improved parking and restrooms
- Currently most utilized by a specific user group (boaters) during specific times of the year (summer). Can increase the type and timing of use by creating a more parklike environment for year-round appeal

Water Access Improvements (west)

- West water access is not as well-known or used. Create a sense of place and reasons to come here through signage and programming
- Desire for a family-oriented water access area, with interest in swimming, picnic access, and restrooms
- Interest in creating a dog park here as well

Sports and Boating connections

- Highlight entrances into the park and connection locations
- Promote unique identities for recreation areas, especially for the two water access areas
- Increase connections to adjacent communities and neighbors
- Make sure connections include accessible options and routes
- Create clear connections (with wayfinding) to major destinations in the Town Center, Sound Transit, Luther Burbank Park, Community Center, the waterfront, City Hall, and other locations near and far
- Reduce cyclist speeds and increase safety at all connections



Item 1.



Aubrey Davis Park Master Plan

Sports & Boating Public Forum |

MEETING NOTES

October 25, 2018

Plan Area	Notes
General	Landscape
	 Priorities should be to maintain a natural setting, create multi-use areas, and balance
	between open space and active use
	Central Park in NYC as an inspiration
	 Save green space and keep it quiet, with buffers from sports fields
	 Consider dog stations along corridors
	Use native planting
	Recreation
	 Sports to consider adding: ultimate frisbee, wall ball, frisbee golf, putting green or pitch putt, pickleball at tennis courts
	 Connect uses to trails, Park n Ride, Light Rail Station, and Luther Burbank Trail
	Transit corridor use is important; repair cracks and heaves
	Find ways to create variety in a lineal corridor
	Great views from the west end soccer field
	Segregate uses to improve both experiences for bicycles and pedestrians
	Transit corridor to allow for multi-usage and maintain well
	• With wide paths, what safety barriers will there be to keep vehicles off the paths?
	Like quietness, don't want fast bikes
	Separate bike lanes similar to Green Lake
	 Connections between bike path through city hall
Segment 1	Boat launch at west end needs a name
	 Many not aware there is a water access here
	Water access area is loud, dark, and not inviting
	• How could this become a gradual slope?
	Expand parking in the water access area
	 Could use a picnic access or restroom here, also a potential area for a dog park
	Potential area for boat launch at west end
	Potential swimming at west end; could have a beach to activate area
	Make west end water access more family-friendly



1

- West end a good place to teach kids how to drive
- Uncomfortable with activity from people parking at the west end
- Other water access is better
- Works with any trailer
- Possible 2-lane access

- Like that multiple teams can be scheduled in this area
- Ability to keep kids in one place
- Maintain edges, keep clear, and use herbicide types not harmful to kids or pets
- Like option for different fields
- Keep natural character, with green trees
- More dog bags & cans along trail needed
- Keep all trees
- Bikes need to slow down in park
- Consider adding a trail roundabout
- Keep path as is
- Like variety where walking
- Like no lighting or low-key lighting
- Like that you can walk through, prefer segregated bike usage

Field C

- Field C as a destination for walking, with nice views
- Use fields for ultimate frisbee
- Too much use of field C difficult to maintain
- Restroom needed near west parking lot
- Parking tight at field C
- Better drop-off flow at Field C
- Field C is best location for turf and sport lighting
- Boys Lacrosse in Area C year-round
- For Boys Lacrosse use, grass here has divot holes, bad drainage, time of year, no restrooms, and inconsistent field quality. Would prefer to have turf at Field C
- Field C not full sized for soccer, nor level enough. Ok for games & practice
- Field C can connect to "wall ball" at field B
- Improve drainage if needed for Field C

Field B

- Field B not preferred for soccer; small, sloped, and there are better fields
- Field B needs parking and crossing across street
- Keep calm and quiet near Field B
- Field B slopes too much
- Girls Lacrosse uses basketball courts as a ball wall



- Boys Lacrosse uses basketball courts as a ball wall
- Improve basketball courts

Tennis Courts and Upper Field Area

- Parking near vents often full because construction tends to park there
- Don't see a lot of use of tennis fields; too windy and exposed
- Best views from tennis fields
- Repurpose tennis fields to make better use of the views? Perhaps an outdoor theater space or community gathering space
- Like an amphitheater option instead of tennis fields
- Camouflage vents
- Vents as a destination
- Green vents preferred to murals
- Could have street art at vents
- Camouflage wall behind basketball courts
- Use greenery or murals at vents

Segment 3

- Like the convenience, restrooms, drainage, and well-maintained fields at Area A
- Like programmatical variety in this area
- Area A parking lot is small but crucial
- Not enough parking here
- Restroom here is aging
- Conflict zone as trail crosses under bridge
- Consider trail roundabout under bridge
- Bikes too fast through here
- Conflicts on trail due to fast bikes

Field A

- No sport lighting path lighting closer to town center and more populated areas
- Lighting at fields a good idea
- Keep field grass
- Field could use low fencing
- Turf fields preferred for field C or homestead, but prefer all turf kept in same area
- Girls Lacrosse in Area A for practices
- Divot holes in grass not ideal
- Rockers (Senior Softball) uses Area A w. field; balls hit across trail and into trees
- Baseball 7 days a week in the spring like having natural grass options, great location
- Cones as fences work for baseball (fences themselves need more work and pose a storage issue
- Need fences for All-Stars
- Softballs go over trail sometimes



- Mercer Island FC uses Area A in the fall. Not full sized, so good for younger us. Level and safe
- Mercer Island Boys & Girls club / Little League use at Area A; day camps for little kids
- Day camp usage on Field A conflicts with walking to restrooms, etc.
- Backstop area at field tight
- Dog owners off leash during softball is dangerous
- Dog owners don't clean up
- Bases sometimes moved, but switched out so no issues
- Special Olympics bus stop here is crucial

Shelter and East Field

- Good relationship between athletic field and shelter area
- Use shelter as picnic/potluck for large groups
- Use field by shelter to east for dogs? Not official OLA, but direct dogs here
- Field to the east slanted and not as well-maintained
- Foul balls at east field get lost in bushes; need netting over backstops in general

Segment 4

[No notes]

Segment 5

[No notes]

- Well hidden: most did not know it was there
- Many have never been to mini-lid
- Under-used
- Mini-lid a hidden gem why change it?
- Mini-lid used to watch blue angels
- Nice, private, natural around mini-lid
- Parking leave as-is, don't have to worry about bikes going by here
- Needs better parking access
- Signage important here
- Signage to connect to entrance; make stronger connection to Burbank from mini-lid
- Light rail connection
- Nice trail from town center
- Take pressure off town center open space here
- Distinguish uses from other town center parks like Meadowdale, sculpture park
- Bikes go way too fast around trail
- Access point at intersection between SE 28th and Island Crest Way
- Possible opportunities for art, lighting, and athletic fields
- Use mini-lid for dog walking and natural areas; however can compete with families and small kids. Make a designated dog walking area



		31
		Item 1.
	Separate dogs from kids	
	Designated dog areas	
Segment 7	• [No notes]	
Segment 8	Big parking lot	
	Fishing off-pier	
	Need restroom here	
	Boat launch	
	Use as a ski bus meeting spot	
	Great for boaters; well-designated	
	Gets congested when busy	



Item 1.



Aubrey Davis Park Master Plan

Landscape & Open Space Public Forum | Summary

November 8, 2018

Topic	Comment Summary
Landscape	Mature trees
amenities	Open space
	Seasonal color
	Noise buffering along I-90
	Wildlife, ecological functions
Landscape	Keep existing overall character
improvements	 Consider more native and ecologically appropriate plants
	Ivy and invasive removal
	Improved maintenance
	 Vegetation management where overgrowth is unsafe or blocking views
	Plant identification signage
Open space	Signage for wayfinding and connectivity
improvements	 Improved accessibility for those with limited mobility
	 Inclusive play integrated into parks
	 Separation of users where there are conflicts (i.e. commuter bikes, off-leash dogs)
	 Additional trash cans, benches, etc.
	 Lighting (pedestrian-scale) for improved safety, but not lights everywhere
	Great views at tennis courts – consider reorganizing space to improve access to
	viewpoints, more connectivity to open space
	Organize and program spaces for year-round use where feasible
	 More views into open space (safety / security) and out towards water or I-90
	Balance of programmed and unprogrammed space
	Space for passive recreation
Connections	Connect Luther Burbank Lid to adjacent areas
	 Connect town center across to the east south of I-90
	 Ensure connection continues through new Tully's site



1

Aubrey Davis Park Master Plan

Landscape & Open Space Public Forum | MEETING NOTES

November 8, 2018

Plan Area

Notes

Overall

Most important about park and open space:

- Green space and open space
- Safety
- Connectedness
- Continuity from one end to another
- Mature trees
- Views (when possible) from park
- Healthy vegetation
- Open forested area (with views through)
- Native plants, ecologically appropriate plants
- Good signage/wayfinding / park maps
- Plant identification signage
- Bordered by large canopy trees
- Remains passive; "no vibrancy"
- Ballfields
- Speed reduction on bike path (ex. Trail roundabouts)
- Friendly for wildlife/birds
- Dogs off-leash / dogs not off-leash (safety concerns for people)
- Concerned about transit parking

Most important about existing park

 Light, plants, flexibility, serenity, accessible paths, benches, safety, inclusivity, walking (preserve loop), dogs, need more bus stops at east end, safety concern with fast bikes, love variety within park (sports, etc.), diversity of users, plenty of trash cans, views of water, plants/vegetation around trail, peaceful place, need more access points where you can pull up/lock boats



1

General Improvements

- Fast moving bikes should go on road along N Mercer Way
- Bikes along N Mercer Way would be less inclusive, less safe than along regional trail
- Food truck areas near fields A and B, near future Sound Transit, Luther Burbank Park, and east end boat launch
- Overall character: bring community together; more native, less maintenance; wild life forage
- Signage throughout
- Preserve unprogrammed open space
- No more picnic tables/benches
- Add more benches
- More trash/recycling cans
- "Friendship" circle

Landscape

- Clear out invasive plants and add natives in neighborhood near Luther Burbank Park
- Trail gets mossy, with roots buckling the trail surface needs to be improved
- Noise buffering from trees
- Large trees
- Left natural
- More trees that get fall color big maples
- Evergreens along bike trail to buffer sound
- Get rid of ivy/invasive plants
- Edges of the lid keep for buffers
- All native plants

Connections

- Playgrounds or access to nearby private schools for public access to their playgrounds
- Maybe playground at open space near Island Crest Way (near Upper Luther Burbank lid)
- Better connection from Luther Burbank Lid to adjacent areas
- Connect town center across to the east south of I-90
- Distance markers on trails
- Disability access signs
- Need trail along south side of I-90 through town center
- Worried about connectivity with new Tully's site
- Formalize goat rail uphill towards Upper Luther Burbank lid
- South side of I-90 from town center to Gallagher Hill: make pedestrian only
- Better crossing near SE 36th near North Mercer Way (near city hall)
- Create shortcut from Snake Hill down to Luther Burbank lid clear out invasives



- Concern about losing green space around Tully's and preserve that path. Currently not well maintained, Tully's development may improve preserve/create connection
- Place for food trucks

Waterfronts – East End

- Works well now
- Kayak rentals would be good if they don't do this already
- It's a dead-end trail create loop
- Better signage
- Uses during winter
- Add spaces for kids with disabilities

Waterfronts – West End

- Feels like it's always under construction
- Better signage
- Crosswalk in front of dog statue/playground
- Lots of litter
- Root barriers
- No root barriers
- Add spaces for kids with disabilities
- Low level lighting walking at night

Decrease money to near water and use money to do more thinning

- Planned thinning is needed
- Shrubs by playground and W Mercer Way are overgrown and leaning on walk
- Like wildflowers on Island Crest Way do this elsewhere
- Water taxi stop find the stop and include interpretive elements or sign
- Beach
- Boat launch hand carry on trailers
- Connection to water trails
- Swimming
- Lights
- Status quo leave along
- Periodic events recycle, etc.
- Access good
- Better signage/directions to boat launch

Segment 1

Beach



- Small boats
- Like street end
- Only individual/non-motorized boats
- Water trails connections / on water trail maps, etc.
- Swimming
- Lights
- Water taxi might be better on east end with parking
- Feels like under construction
- Need to clean up
- Not welcoming
- Signage needed here and on street ends
- Lots of litter where I-90 ramps intersect with W Mercer Way
- Crosswalk needed to playground across W Mercer Way

Current Use

- Walk dog in Area B, go to Freshy's and back
- Dog run at the stacks and picnic shelter lawn
- Seafair at trail entry east of W Mercer Way
- Picnic at stacks, shelter
- Walking, biking, run, jog
- Views from Lid C
- Family activities
- Seafair
- Tennis courts used every day in summer
- Loop route: tennis courts → WMW → Stacks → Lid A → Trail → Park & Ride → ICW →
 Overlook lid → Town Center → Return
- Playground
- Picnic shelter can handle large group; "no dogs" (sign) in that area
- Path for biking
- Basketball courts
- Dog walking stacks, Lid A
- Homeless hang out by stacks
- Tennis courts get in the way of views
- Mercerdale is better for events
- Overall landscape character is perfect as-is, but lacks maintenance
- It's a nice park love it
- Should not become more active

General Improvements



- High priority: accessibility and maintenance
- Add trash cans
- Don't over-program love flexibility of open space
- Walking north end, not good signs, where work trucks use porta-pottis
- Bike in front of restroom creates conflict. Trail should go behind restroom
- Tennis courts block view substitute amphitheater
- Bikers could stay on south side to town center
- Get serious bikers off the trail
- Overlooks, view blocked by wall at Lid C
- Would be good parking (SE 22nd Street)
- Nice to park and enjoy view
- Size of path should not change

Open Space

- Inclusive playgrounds
- Dying vegetation addressed
- Trash pickup, more trashcans
- Keep space flexible, open, "not crammed with stuff"
- Accessible to people with limited mobility go to pops for input
- Exercise stations
- Repurpose tennis court area
- Food truck
- Restroom with single use rooms
- Trail has to be safe, especially with bikes
- Speed bumps
- Don't want high capacity trail
- More maintenance, irrigation
- Keep grass
- Replace trees
- No turf, no lights
- Pickleball
- No turf, no lights
- Keep B and C as park
- Barrier vegetation at field C too high
- Tall hedges at Field C block beautiful sunset
- Need bathrooms at Field C
- Field C feels underutilized along with Field B, this used to be a large gathering area for fireworks
- Like that Field B is open with not too many trees



- No more picnic tables, benches
- No increase in impervious surface

Landscape

- Ivy dislike, invasive
- Trees like amount now, fall color good
- Walk from WMW to backside of stacks, good fall color
- Trees too tall in view corridors on WMW
- Hedges encroach on paths along WMW
- Not too many trees, like light
- Alternative groundcover = less mowing
- Finish concrete with interesting treatment
- P-Patch or flower garden in Area B open space
- Trails need more light, like bollard lights. Solar lights are not enough
- More areas to sit
- Like trees lower height on the edge of view corridors at Lid A and Lid C
- Keep tree buffer like tall tree perimeter
- Line of trees along 24th west of 79th
- No bushes for safety
- Small bushes
- Pockets of trees east of parking under overpass
- No bushes in area under overpass for safety only low-growing shrubs here please
- Love dogwoods north of tennis courts
- Overgrown vegetation at trail entry east of W Mercer Way
- More native
- Use less water
- Wildflowers
- Perennials/no annuals
- More seating
- Community

Basketball Courts

- Basketball courts get used a lot
- On trail north of basketball court, it's hard to know where you're going

Tennis Courts and Stacks

- Great views from tennis court
- Highest point and best view from tennis courts
- Tennis courts get used a lot



- Very windy at tennis courts, maybe not best place for tennis
- Keep tennis courts
- Amphitheater at tennis courts
- Pickleball at tennis courts
- Don't like tennis courts
- No views
- Keep paths between tennis courts and SE 22nd the same width wider trails will attract more bikers
- Dog walkers at stacks
- Informal dog park at stacks
- Transients and homeless hang out at stacks
- Walk to town center through trail

Current Use

- Views to the northeast from fields
- School organized events at playground very popular
- Dog walkers in field east of playground
- Lid A underutilized need bathroom, bikes might stay off center trail
- Picnic shelter great for large gatherings
- Big conflict area between restrooms and field A (peds and bikes)
- E-Bikes are a problem too fast and less experienced
- Love the number of trees and plants
- Love the light
- Like variety of species of flowering/colors

Improvements

- Make bikes go around back side of restroom
- No more programmed space
- Love the park as is less is more
- Pervious/impervious surface balance keep existing balance
- Put amphitheater back of playground
- Like trees on perimeter
- Like some separation along edges adds to park-like atmosphere
- Connect bikes through area close to lid edge? Take commuters and serious bikers out of the park
- Food trucks in parking lot under overpass?
- Better signage to fields
- More seating at fields
- Need exercise equipment would be a great addition



		Item 1
	Bring food trucks (would help small kids, special needs)	
	Change flat greenery to reduce mowing – clover	
	Need lighting – without it there's tripping on the trail	
	Keep buffer at edge of lid	
Segment 4	 Nice area on south side of I-90 directly east of 76th Ave SE 	
Segment 5	• [none]	
Segment 6	 Trail connection from I-90 trail to Luther Burbank Park could be part of the sculpture garden, with signage Add signage as Luther Burbank access to lid 	
	 South side of the Luther Burbank Lid - improve signs, vegetation, and have a trail sign Views blocked now into Luther Burbank Lid 	
	 Connect Luther Burbank Lid from southeast side 	
	Enhance pocket park on Snake Hill	
	 Need connection from Island Crest Way intersection to Luther Burbank Lid 	
	 Island Crest Way open space: great fall color, need signage here to welcome visitors 	to
	Luther Burbank, needs focal point (fountains, etc.)	
	Fountain or bocce ball at intersection of Island Crest Way and SE 28th Street	
Segment 7	 Pedestrians only in forested area east of 84th Ave SE 	
	 Playground near Shorewood Heights neighborhood 	
	 Existing trails in forested area south of I-90 and east of 84th Ave SE – connect these throughout 	
Segment 8	 Bus access gone south of SE 36th St and N Mercer Way 	
	 Hard to cross from SE 36th St across N Mercer Way ramp, and development in area medit worse 	akes
	Keep kayak rentals	
	Need year-round options for boat launch	
	Boat launch works good now	
	• Ski buses	
	Recycle fair	
	Enough parking Ciarana increased (as a standard)	
	Signage improved (people get lost)	
	Walking is dead-end with sidewalk	
	Better signage	



Aubrey Davis Park Master Plan

Arts & Culture Public Forum | SUMMARY

November 29, 2018

Topic	Comment Summary		
Art improvement • Use art to help improved wayfinding and access			
guidelines	Greater variety in types of art, especially interactive art		
	Greater enjoyment of art for all ages		
	Greater relevance in art subject matter		
	 Improved connection between art installations 		
	Stronger integration with the surrounding context		
	 Respect the natural environment as locations and placements for art are considered 		
Types of Art Desired	 Interactive art – consider age groups, natural processes, functionality, and life cycles of art (long & short-term work) 		
	 Art that ties into public utilities and functional aspects of the site 		
	 Meaningful art – consider cultural resources, nature, connections to history, etc. 		
	Artful landscape & eco-art		
	 Iconic work/signature piece/landmark art desired by some; others want to keep park natural and ensure art doesn't overpower the site 		
Preferred locations	Light Rail station and related utilities		
	 Connect places where art is installed, especially between Town Center, 		
	Mercerdale Park, Upper Luther lid, and Luther Burbank Park		
	 Priority for new art should be underserved areas where beautification is needed 		
	Keep lidded park natural and uncluttered with art		
	Art at boat launches should be calm and meditative		



-1

Aubrey Davis Park Master Plan

Arts & Culture Public Forum | MEETING NOTES

November 29, 2018

Plan Area Notes

Overall

What do you like about existing art on Mercer Island?

- Adds to your walks in the park
- Place to stop, introduce to friends, comment & reflect
- Multi-use for sculpture gallery (e.g. walk dogs, stop to look)
- Earthwork (source) → moving in it, interactive elements
- Intergenerational works
- "Cyclemates" invites interaction & its connection to the community
- Immersive art experience; moving through the stacks for example
- Spatial element
- "Playful Pup" is a favorite among the community
- "Flock" is also well-known
- "Primavera" and "Gateway Figures" are iconic
- "Primavera" is vibrant, colorful, big pulls people in
- "Primavera" first sculpture, a lot of effort to bring it to Mercer Island
- Very visible; drive by "Primavera" a lot
- Bench & chaise are really beautiful sculptures
- Stumble upon works of art the joy of discovery (like with the Yearling)
- Tree grates in Town Center are beautifying something that's already there
- Works that incorporate natural elements; work with what's there
- Underserved parts of the park fill in the areas that don't have as much art, but also maintain
- Art one of the first things noticed
- The Source don't really know it's art, but kids interact with it
- The Yearling and Playful Pup small scale attracts kids
- The Source is inviting, durable, and playful
- Like interactive elements of works like Cyclemates



1

What could be improved about existing art on Mercer Island?

Type of Art

- Musical work to engage audiences
- Artwork that responds to or intervenes with how site is used biking, pedestrian
- Science and technology to create interactive artwork
- Life cycle of art timelines long and short-term work
- Shifting of work reuse or natural resources (fallen trees, other natural materials)
- Create functional work (tree houses, bird habitats)
- Art that creates function and protection (barrier from the rain, responds to the elements)
- Art and experiences that change over time topiary, natural changes...
- Green/eco art
- Artful landscape is lacking
- No arbors like other communities walking through the art
- Miss viewpoints in the park; see the sunset
- Would be nice to experience the works at night in the dark
- Experiences for teenagers are lacking
- Not any of the works are interactive
- Kids sitting on Paso Colt a lot
- Kids want something they can climb on probably why they like "Between Two Worlds" at the library
- Scale allows for different experiences/entry points
- Facilities aren't conducive for performers/creating art
- No space for temporary experiences/installations
- Place to display kid/class art
- Temporary exhibition space with Sound Transit would be nice
- Hidden sculptures you can interact with your kids
- Art should make you think/feel
- Vision for our current collection to integrate, to make more approachable, to make more accessible, to learn more about it
- Art can be powerful consider if its too provocative for Mercer Island
- Not a lot of relevant art, or temporary art/space for temporary art
- Smokestack area needs art
- Lacking traditions around existing pieces how do we create those traditions
- Art is random and not well-displayed pieces I like and pieces I don't but area is plain (GHSG); prevents the opportunity to interact
- People aren't going to the park for art but art you would stop to look at collections; don't see people on the benches looking at art
- Collection mentality not enough understanding about the why
- Need unified design



- Create outdoor facilities/space for pop-up performance (e.g. busking)
- What's the theme/vision for art/park
- Stacks view impacts neighbors art can add value to neighborhood
- Create something iconic on Mercer Island the Stacks
- Incorporate musical spaces interactive "wall"
- I-90 noise can it be used as part of art experience (i.e. structures that help reflect sound)
- Expand art experience into Light Rail work with Sound Transit
- Consider maintenance implications
- Vision and character of Aubrey Davis Park
 - Original intent included art bridge to bridge
 - Create art experience for park users <u>and</u> cyclists
 - Gathering place for cycling groups
- Consider how to pay for art
- Performance art/buskers near Luther Burbank Park
- Tully's site create space for art here
- Use Aubrey Davis Park to revitalize Town Center
- Interactive, educational teaching gardens
- Find a balance, don't make park too busy
- Use our climate
- Engage younger ages (teenagers)
- More vegetation/landscaping around ballfields areas create barrier, keep flow of natural park
- Balance of art/natural spaces respect nature that exists, including art
- Landscape architects involved in art plan
- Create habitat spaces (birds, butterflies)
- Tennis courts opportunity for more green
- Art is random
- Keep grass and trees
- Don't add more sculptures
- Lid park does not need sculpture
- Art focused on wildlife (birdhouse, butterfly gardens, dead trees that are bird habitats, etc.)
- Habitat for wildlife through the arts

Location & Wayfinding

- People don't know what exists and where it is need map
- Need better maps/wayfinding for public arts tangible in addition to high-tech.
- Wayfinding opportunities when you get off the light rail is needed what's planned now
- No logical place for social activities
- Visibility of works of art at intersections, etc.



- Location → bench by "Playful Pup"
- Love "Playful Pup", need to be on cement; can it be integrated better in the landscape' feels isolated; same bench & concrete as everywhere else is boring
- Seating/comforts to linger at art sites; make it a place to go
- Benches do they really serve the community; what about companion seating
- It could be more discoverable; feel like I'm missing out because I don't know
- Lacking access points
- Park is already beautiful/doesn't need to be beautified; is it the ideal place to experience art
- Beautify existing art
- Should we use park land for art; are some of the existing works better served in different locations
- Poor vantage points with sculptures "in a line" can't see it when you're on a walk
- Gateway figures actually see and notice these
- Discoverability
- Create a treasure hunt for art
- Enhance existing structures that are ugly don't want the natural part cluttered
- Lots of walkers on Mercer Island nothing drawing them to art along their way
- Wayfinding, treasure hunt
- Utilize existing natural stopping points along trail make it discoverable
- More accessible/engaging art
- Greta Hackett don't walk up to art
- Lid area enhancing existing elements
- Green park not the right space for large-scale art more appropriate in town center or maybe Mercerdale Park
- Move art to where beautification is needed
- Lid Park not the best place for art town center and light rail center instead
- Green space already beautiful
- Light rail station entrances include art, create connection to Aubrey Davis Park
- Along 78th same look from Aubrey Davis Park to Mercerdale Park; uniformity to town center look; native plants, soften urban look
- Art should go in Town Center art walk from Mercerdale Park to Town Center; from Tully's to mini-lid
- Mercerdale Park recycling center history building is historic
- Use art as a way of connecting Aubrey Davis Park to Luther Burbank Park (across mini-lid)
- Lead people to mini-lid create connection
- Wayfinding, pedestrian-friendly
- Uniform wayfinding/signage along AUBREY DAVIS PARK
- Interact with art on trail, passing through



- Create connection, flow of art throughout; make people want to explore
- Highlight expanse of park, experience entire span
- Mark each entrance to trail arch, sign
- Use sculptures as wayfinding
- Art form for entire park that carries through and connects with wayfinding
- Graphic design for signs and distances to destinations around trails, at entrances, to town center
- Using water access areas as meditative/quiet spaces
- Art piece at boat launch

Where are opportunities?

- East-west connection with art create an I-90 art way
- Sound Transit station entrances
- Modes of transportation tied into trail
- Gateway, town center
- Feroglia Fields
- Shorewood entrance
- Sound Transit utility areas
- Continuous experience from light rail to Town Center
- Activate the space across from Freshy's
- Have exhibits rotate around town center
- Entry to mini-lid needs activation
- Take existing restroom and transform it

Cultural resources/heritage – ideas for what you could interpet / highlight

- Two cities that merged
- Rural "take boat to go on vacation"
- Where is old ferrydock highlight location / interpretive element nearby or at viewpoint where you can see it
- Don't feel culture connection
- History of logging, maker mentality
- Farming
- Opera house home in the firs
- Spot for sunken forest information
- Sound Transit station as cultural info center
- When the bridge sunk
- How did native people use this island
- Signs on freeway about park
- Native artists



- Connection to land and wildlife with native American context/culture
- Historical events that are location specific
- "I don't want to see it, hear it & smell it" history of how the park came to be
- Keep it natural, improve natural
- Native American history hunting; thought island sunk at night
- Ferry used to be the way here
- Roanoke landing
- Ocws Dairy barn ruins in Luther Burbank
- Durable board games
- Sleepy hunting cabins vacation spots used to be why people came to the island
- Anne Frank, Japanese internment examples of powerful interpretive spaces
- Redlining of N. Seattle
- 1st African American in Mercer Island
- Now did we become more diverse
- Utilization of space how did density happen
- Mercer Island town & city mid-60's
- East Seattle small lots
- Geology silt, rock
- Sunken forest
- 1 mile of ice geologic time
- Climate change how will it look in 100 years
- Changing levels of Lake Washington
- Families and their stories how they can interact with or create work at site
- Ben Werner mini-lid connects Luther Burbank Park with upper Luther
- Sign Aubrey Davis Park history
- How the park came to be (near stacks)
- Landscaping more native plants tie in with art
- Sound Transit integrate AUBREY DAVIS PARK history into station
- 77th concern about loss of landscaping with Sound Transit; soften urban environment and incorporate native landscape

Examples

- Gasworks Park as "celebrate history"
- Olympic Sculpture Park
- Make natural experience grand
- Dr. Albert Schweitzer Park told poetry of his thoughts through park
- Storm King grand scale, sculpture fits
- Grand Coulee lightshow
- Tennis courts take great viewpoint



- Sunset project on stacks and view of I-90
- Streetscape project embedded street names
- Horseshoe, milk bottle
- Exhibit of redwood cross-section

From examples shown in presentation, what did you like?

- "Bean" creates landmark, reason to gather
- Gathering place after performances
- Art that encourages you to stay in a functional space
- Art that can be used as cover/rain protection
- Interactive, family oriented kids can play on, with
- Different approaches in different areas of Aubrey Davis Park versus different spaces
- Incorporate public utilities with new development
- Bring living performance art to existing park/art spaces temporary installations/performers;
 more functional; use of resources (not just sculptures)
- Lifecycle of art transforming existing works
- Determine long term, what can shift
- Pop-ups transform functional to use in a new way
- Liked the house example transformation and function
- Use art to evoke feeling in regular spaces
- Using stacks lighting
- Incorporating history photos, abstract pieces
- Pop-ups can draw new audiences, visitors; new, unusual experiences

What is your vision for art in the park?

 Minimalist, provocative, engaging, grass, temporary, destination, interactive, tranquil, inclusive, views, thought-provoking, discovery, minimalist, educational, natural, green, wildlife, community, fun, light rail, greenscape

Segment

General

- 1
- Art to not add more impervious/paved surfaces
- Keep north side of AUBREY DAVIS PARK natural area no art here; art west of Area C and east of lid edge around walk; keep lidded park discrete
- Need maps throughout lidded park digital opportunity
- Art walk from town center sculpture park to mini-lid
- Blur lines of art and sculpture between sound transit station, town center, trail & park
- Get community involved in curating art
- Temporary art that makes you think
- Lots of art but no one knows where it is



- More QR codes to learn about art pieces go for more info on-line
- More performing arts/performance pop-ups
- Accessibility → middle of the grass
- Art on a pedestal → views
- Scale, inviting → interaction
- Vibrant, colorful, big
- Also love the small pieces discovery, joy
- Some areas lack art & experience
- Would like to see bigger scale move through & experience
- Use existing materials as canvas (e.g. chain link fence)
- Display art in collections

West End

- Art on freeway into island
- Sound is loud art mitigation

Area C and B

- Playful Pup like having the bench; more of a place to go
- Don't like the bench
- Art on corners is more visible → climb on.

Stacks and tennis court area

- Best sunsets from tennis courts allow more natural around trees
- Opportunity for more green and softer use here
- Keep natural or improve natural around stacks
- Projections/lights on stacks (sunsets)
- Green walls around stacks can see I-90 from here (interpret)
- "Aubrey Davis Park is..." (history, what these stacks are, etc.)
- Would benefit from additional art
- Use this area for something big
- Provide opportunity for teenagers to engage in art
- Shaft for different experience
- Temporary projection; yearly program

Area A & East of Stacks

- Opportunity for engaging with history near restroom maybe transitionary art here since more mobile
- Corner near restroom is good place for art would work with the landscape
- Activate corner at SE 24th and 76th



- Kids climb on Yearling here
- Cyclist experiences

Sound Transit Area

- Sound Transit rotating art mostly here
- Use station as map/hub for art culture
- Art to help visual of these bridge crossings
- Aubrey Davis as the person interpretive here as history included WDOT notes, etc.
- Provide a map of art (interactive?) with art at light rail station
- Provide opportunity for kids/local community students to display their art
- Sound mitigation at transit station

Town Center, sculpture garden, and connections

- Art better purpose here where near concrete
- Art walk from town center down 77th to Mercerdale Park with food along the way
- History recycling center by Mercer Island high school students and first started recycling turn building into educational center on recycling
- Tough to get across Island Crest Way, so either need to connect (more than one sculpture)
 OR let people back over
- Sculpture garden works
- Don't like art in a row
- Love sculpture garden, provide a space to enjoy a glass of wine
- Gateway Figure most iconic
- Love the wavy branches
- Seems random, disconnected
- Very playful
- Primavera stands out, very popular
- Burbank Lid art is hidden in the corner, can't see

Segment

2

Luther Burbank mini-lid and connections

- Sculpture at Luther Burbank trail connection hill
- "Mercy" at mini-lid
- Sculpture park connects across mini-lid to Luther Burbank Park
- Sculpture connects along south of I-90 forested area
- Sound Transit utility at Shorewood make it better visually with art, etc.
- King County Forward Thrust 1st send-off at Luther Burbank Park
- History/purpose to green connection from both sides of Luther Burbank Park
- Most expensive section in nation at the time



- Seattle to Boston & we were last piece in cross-country freeway system (held up by Aubrey Davis Park open space)
- Last section of highway
- Use trail as continuation of transportation transition over time
- Mini-lid could be connected to Town Center & down Luther Burbank
- The Source More interactive, accommodates different ages, like very much, playful
- Don't want park cluttered with art
- Use existing materials in that park as convos for art
- Not everyone is high-tech would be nice to have info for art for everyone
- Take existing art and transform
- Kids like the Dragon on Island Crest Way

East Boat Launch

- Need sound mitigation at east boat launch loud
- Create calm water experience



Mercer Island Aubrey Davis Park

April 16, 2019 | Survey Analysis

The Mercer Island Aubrey Davis Park Survey was designed to complement the Open House and provide an additional way for people to provide input to the design team on the vision and goals of the Aubrey Davis Master Plan. Near the beginning of the survey period a response option was added to questions 14 through 21 that allowed respondents to choose an option that would just improve existing conditions. Of the 113 total survey respondents, 20 responses occurred prior to that change and respondents were allowed to retake the survey if they chose. Below is a summary of all responses received, organized by section and question.

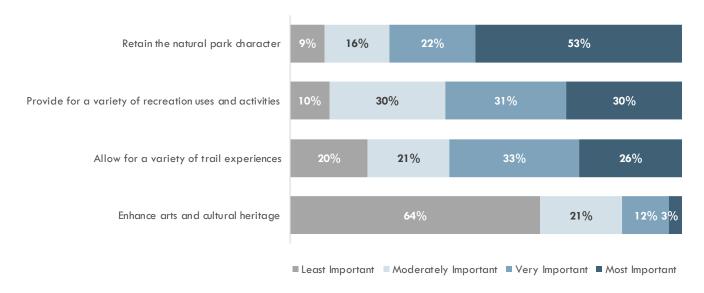
Welcome

1. Would you like more information about the master plan, timeline, and process or would you rather get started on the survey?

	Count	Percent
More information please!	35	31%
Let's get started!	78	69%
Answered	113	
Skipped	0	

Draft Vision, Goals, and Objectives

2. Please rate the importance of each draft goal from least to most important.





Is there anything missing or that you'd change about the draft vision or goals? Leave us a note here.

	Count	Percent
Better signage	1	2%
Don't change anything	6	13%
Maintain existing art	1	2%
Nothing missing	2	4%
Prioritize athletic fields	2	4%
Question about survey	2	4%
Recognize as transportation corridor/accommodate growing multimodal needs	7	15%
Reduce bike use/Slow down bikers	4	8%
Rename the park	1	2%
Retain natural character	11	23%
Safety and security of users	11	23%
Separate uses (bike/ped)	3	6%
The park should be a place for everyone/accommodate all users	2	4%
Answered	48	
Skipped	65	

Note: Items listed in this summary were compiled from key words or phrases in the open-ended responses.

- The corridor needs to be recognized as the high-volume bike/pedestrian space it is and prioritized as such.
- Very important-please maintain the "bikeability" of the trail and provide means for safe sharing of trail with pedestrians (signage, etc.)
- Need to emphasize that expanding the width of the trail to allow for separation of use and to accommodate the expected increase in users over the coming years is imperative for safety and ease of use
- Safety and security of users is the highest importance.
- Keeping bicycles off the trail is by far the most important issue that we must solve. Here we should have zero tolerance for any offenders.
- Uses are not just recreational; it is also a vital commuting link.
- The park is mostly great as is. Need to remediate soil and improve irrigation to preserve trees.
 Reduce bike speeds to make pedestrians safer. Other than that, if it ain't broke don't fix it!
- The trail is both a commuter route and a recreational facility. Ensure that the vision of the trail can accommodate both user groups in a compatible manner.
- ...all changes should first comply with Aubrey's vision of not wanting to "see it, hear it, or smell it."
- Separating conflicting uses is the key to success here.
- The vision and goals don't seem to reflect the "place for everyone" ethos.
- Please leave the park alone, this is not a necessity at this time and the budget constraints complicate the picture. You will inherit a lot of citizen anger if these plans come to fruition

Trails

4. How do you or would you typically use the trail?

		Count	Percent
On wheels - Faster through cyclist		25	28%
On wheels - Fitness cyclist/group rider		21	24%
On wheels - E-bike cyclist		12	14%
On wheels - Casual through cyclist		23	26%
On wheels - Casual cyclist		21	24%
On wheels - First/last miler (e.g. bikeshare)		7	8%
On wheels - Family cyclist		18	20%
On wheels - Alternative wheels (scooter, skateboard	d, etc.)	3	3%
On wheels - Assisted mobility		1	1%
On foot - Jogger/runner		26	30%
On foot - Fitness pedestrian		32	36%
On foot - Casual pedestrian		40	45%
On foot - Group walking		12	14%
On foot - Walking with strollers, dogs, etc.		20	23%
On foot - Elderly or senior walker		15	17%
On foot - Visually impaired pedestrian		3	3%
I don't use the trail and/or don't think I would in the	future	1	1%
Other (please specify)		9	10%
On wheels - Bicycle commuter		1	1%
On wheels - Child learning to ride		1	1%
On wheels/foot - Family with pedestrians, strolle	ers, and children learning to ride	1	1%
On foot - Commuting		2	2%
On foot - Walking with bicycle		1	1%
Other Comment		2	2%
	Answered	88	
	Skipped	25	

Note: Respondents could choose multiple responses if they use the trail in different ways. Items listed under "other" were compiled from key words or phrases in the open-ended responses.

- The trails in Aubrey Davis Park are used by a variety of users, both on foot (152 uses) and on wheels 134 uses). Many respondents reported using the trail in a variety of ways.
- The most commonly reported use was on foot as a casual pedestrian (40 respondents), with fitness pedestrians a close second (32 respondents), and joggers/runners the third most common (26 respondents).
- The most commonly reported uses on wheels include: faster thru cyclists (25 responses), casual through cyclists (23 responses), and fitness cyclists (21 responses) or casual cyclists (21 responses).

- Bicycle groups and enthusiasts have made a big push through lobbying to have increased access to the roads. Aubrey Davis Park should not turn into an alternative pathway for bikes.
- Children beginning to ride bicycles in a safe place with hills and family nearby.
- With grandkids, either in stroller, walking or on little bikes

5. Are there other trail users missing from the list provided?

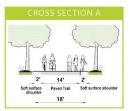
	Count	Percent
Bicycle commuters	3	10%
Children	5	16%
Dog-walkers	8	26%
Family and kids	1	3%
No users missing	12	39%
Scooters	1	3%
Skaters	1	3%
Taco Truck	1	3%
Trail-crossers	1	3%
Answered	31	
Skipped	82	

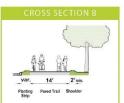
Note: Items listed in this summary were compiled from key words or phrases in the open-ended responses.

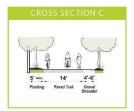
- Dogs, even on a leash, are a constant threat to bicyclists and other walkers.
- Stand around and talk folks. Crossing trail only folks.
- Commuters to P&R. I use trail both on foot and bike to P&R. I guess this falls under "first/last mile", except that you specify e-share bike with that.
- Solo kids walking to school, library, friends, park, baseball/soccer fields...
- Taco Truck. Please take this in the context of Parks are gathering places for people, family, kids, groups. The trails, both pedestrian and bike allow access. A food truck provides a focal point for group activities.

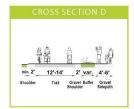
LIDDED PARK TRAILS













lt.

6. Which trail section do you prefer for this part of the park?

	Count	Percent
Cross Section A	21	29%
Cross Section B	3	4%
Cross Section C	6	8%
Cross Section D	22	31%
Cross Section E	2	3%
Less than 14 feet wide	10	14%
More than 14 feet wide	10	14%
Other (please specify)	28	39%
12-foot trail with 2-3ft pedestrian path on side	1	1%
Don't redirect bikes	1	1%
Keep existing width	8	11%
Keep trees	1	1%
Model after Burke Gilman Trail near UW	1	1%
Move trail south of ball field	1	1%
Narrow the paths	3	4%
Paved, gravel shoulder	1	1%
Prioritize pedestrians and discourage bikers	5	7%
Questions about or unhappy with survey	3	4%
Separation of bicyclists and pedestrians	3	4%
Widen trail to accommodate all users	1	1%
Answered	72	
Skipped	41	

Note: Items listed under "other" were compiled from key words or phrases in the open-ended responses. Respondents could indicate multiple items in their comment, each is represented in the summary.

- The most common response to this question was a choice other than those presented. Of the other options, 8 respondents wanted to keep the existing width, 3 wanted to narrow the path, and 1 wanted to widen the path.
- Of the proposed options, 22 respondents preferred Cross Section D, and 21 respondents preferred Cross Section A.

- Trail should be improved and widened to the maximum extent possible to accommodate a mix of all users which will increase in the future. The wider the trail, the safer it will be for ALL users....
- Don't like any. They all look like a road not a path. May as well add cars with those designs.
- Keep it the way it is today. Bikes have alternative options.
- None. WSDOT requires 10' wide trails if there is heavy traffic which there is not in the park. I think bikes need to be excluded from the park and the trail left at its current width. Otherwise traffic calming like roundabouts will be necessary. There have already been two very serious bicycle injuries on the trail.

7. What other trail improvements or modifications should be considered in this section of the park?

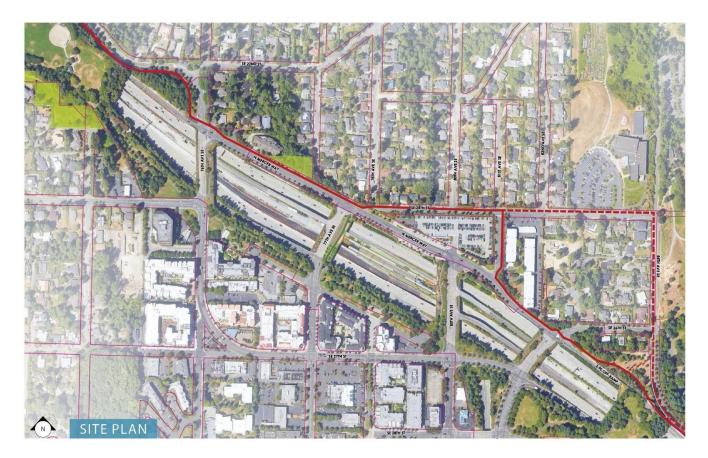
	Count	Percent
Art spaces with seating	1	3%
Clear signage	6	15%
Do nothing	4	10%
Exclude cyclists	3	8%
Handicap Parking	1	3%
Increased visibility of pedestrians/bicyclists at road into	4	10%
Narrow trails	2	5%
Separation of bicyclists and pedestrians	11	28%
Preserve natural spaces (maintain existing and don't en	1 3	8%
Remove gravel hazards from trails	1	3%
Add traffic calming measures to slow cyclists	8	21%
Increase sightlines	1	3%
Add water station	1	3%
Widen the trail	1	3%
Answered	39	
Skipped	74	

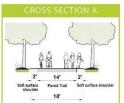
Note: Items listed in this summary were compiled from key words or phrases in the open-ended responses. Respondents could indicate multiple items in their comment, each is represented in the summary.

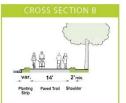
- The most commonly reported improvement needed in this section of the trail is separating bicyclists and pedestrians. Suggested improvements included everything from pavement markings (surface striping) to physical barriers. Some respondents did not indicate which type of separation would be best, but noted it was important.
- The second most commonly noted improvement is increasing the use of traffic calming measures to slow cyclists in this area. Several ways were noted: roundabouts, narrower trails, and speed bumps.
- There was also an indication that signage could be improved on this part of the trail. Proposed improvements included signs that establish user norms, signs indicating "slow" areas, and signs indicating the trail as a cross-island trail.

- Small garden sitting areas, public art, and other slower spaces available adjacent to the trail to act as "eddy zones" for those moving along the trail at a leisurely pace. These spaces shouldn't conflict or detract from the experience of users like commuter cyclists, runners, or recreational riders who value a direct, uninhibited path.
- Handicap parking to increase access for mobility impaired park visitors. It needs to be close to provide real accessibility.
- The trails are fine. Changing them will diminish them.
- Your plans for bicycle freeways in a neighborhood park are inappropriate.
- It comes back to money. Where are you going to get the money from? I hope you are not planning on putting a levy on the ballot for us to approve any construction for this trail.

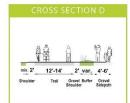
TOWN CENTER TRAILS













8. Which trail section do you prefer for this part of the park?

	Count	Percent
Cross Section A	16	23%
Cross Section B	5	7%
Cross Section C	3	4%
Cross Section D	20	29%
Cross Section E	5	7%
Less than 14 feet wide	9	13%
More than 14 feet wide	7	10%
Other (please specify)	21	30%
6 ft. wide trail	1	1%
24th needs different treatment than trails	1	1%
Clear signage	1	1%
Do nothing (keep existing width)	5	7%
Make space next to trail	1	1%
Narrow the trail	2	3%
Traffic calming	2	3%
Prioritize pedestrians and discourage bikers	5	7%
Questions about or unhappy with survey	4	6%
Separate bicyclists and pedestrians (including in commute	2	3%
Widen trail to accommodate all users	1	1%
Answered	69	
Skipped	44	

Note: Items listed under "other" were compiled from key words or phrases in the open-ended responses. Respondents could indicate multiple items in their comment, each is represented in the summary.

- The most common response to this question was "Other (please specify)". Of the other options, 5 respondents wanted to keep the existing width and 5 wanted to prioritize pedestrians and discourage cyclist use on this part of the trail.
- Of the proposed options, 20 respondents preferred Cross Section D, and 16 respondents preferred Cross Section A.

- Speed bumps where necessary. "Slow" signs for bikers. Don't make the trail into a highway.
- Why are you starting from the premise that bicycles will migrate from North Mercer to the lid trail?
- Clearly indicate transit passenger loading zones and separate bicycle facilities from the waiting transit passengers.
- I hate those designs. Why the new road for the park?

9. What other trail improvements or modifications should be considered in this section of the park?

	Count	Percent
Accomodate all users	1	4%
Add traffic calming measures to slow cyclists	1	4%
Clear signage	5	18%
Crosswalk marking	2	7%
Do nothing/None needed	5	18%
Exclude cyclists	2	7%
Increase sightlines	1	4%
Narrow trails	1	4%
Preserve natural spaces (maintain existing and don't encroach	3	11%
Prioritize pedestrians	2	7%
Questions about survey	2	7%
Separation of bicyclists and pedestrians	6	21%
Answered	28	
Skipped	85	

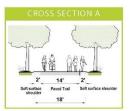
Note: Items listed in this summary were compiled from key words or phrases in the open-ended responses. Respondents could indicate multiple items in their comment, each is represented in the summary.

- The most commonly reported improvement needed in this section of the trail is separating bicyclists and pedestrians. Suggested improvements included pavement striping and solid barriers. There were general comments about the need to increase safety and reduce conflict between pedestrians and bicyclists
- The two second most commonly noted improvements are either 1) to do nothing or 2) to improve signage. Proposed improvements to signage included: using sharrows on the road and obvious signage to divert around the Park and Ride.

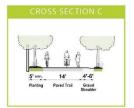
- 76th Ave SE and Island Crest/SE 26th St. need to have their 'slipways' (dedicated right turn lanes with yield) removed. These are highly dangerous intersections for cyclists and pedestrians resulting in severe injuries/death when accidents occur. Narrower crossings and raised cycle/pedestrian crossings are critical.
- During commute hours, this section is prone to conflicts between pedestrians trying to access the bus stop and through bicycle commuters. The eastern end of this section is badly lit and dangerous for night time cyclists. I avoided this entire section as a bicycle commuter.
- If you intend to make 24th a formal part of the path then it needs major improvements. Right now it is a residential street and the bikes blow stop signs and crosswalks constantly. It isn't safe.
- Looks like you want to divert folks around the park & ride? Good luck w/ that. The obvious path is
 in front of it. You're going to need something even better than signs to encourage that.
- Less trees/planting work that requires maintenance (e.g. the opposite of what you did in LBP). The city claims it's out of \$ but is taking our mature trees and adding plantings with a lot of long term maintenance requirements. Why? Let it be until we can afford it.

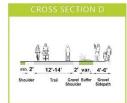
EAST SEGMENT TRAILS

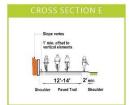












10. Which trail section do you prefer for this part of the park?

	Count	Percent
Cross Section A	19	28%
Cross Section B	4	6%
Cross Section C	5	7%
Cross Section D	20	29%
Cross Section E	2	3%
Less than 14 feet wide	10	14%
More than 14 feet wide	8	12%
Other (please specify)	20	29%
Do nothing (keep existing width)	6	9%
Narrow the trail	1	1%
Traffic calming	2	3%
Prioritize pedestrians and discourage bikers	4	6%
Protect trees	1	1%
Questions about or unhappy with survey	1	1%
Separate bicyclists and pedestrians	2	3%
Street sharrows for cyclists	1	1%
Widen trail to accommodate all users	1	1%
Answered	69	
Skipped	44	

Note: Items listed under "other" were compiled from key words or phrases in the open-ended responses. Respondents could indicate multiple items in their comment, each is represented in the summary.

- The most common trail section preferred in this part of the park is Cross Section D (20 respondents).
- The second most common trail section preferred in this part of the park is Cross Section A.
- The same number of respondents that prefer Cross Section D also indicated an "other" preference. Of those indicating a different option, most wanted to do nothing or keep the existing trail width (6 respondents) and four respondents wanted to prioritize pedestrians and discourage bikers.

- None of the options. Just leave it as it is.
- The trail along WMW does not need to be changed.
- Street sharrows in Town Center are the preferred in the cycling community.

11. What other trail improvements or modifications should be considered in this section of the park?

	Count	Percent
Better signage	1	5%
Do nothing/None	4	21%
Exclude dogs from trail	1	5%
Handicap parking	1	5%
Improve trail connections	1	5%
Improve sightlines	1	5%
Marked road crossing	1	5%
Path striping	2	11%
Prioritize pedestrians	1	5%
Questions about or unhappy with survey	2	11%
Separation of bicyclists and pedestrians	3	16%
Traffic calming	1	5%
Water fountains	1	5%
Widen trail	1	5%
Answered	19	
Skipped	94	

Note: Items listed in this summary were compiled from key words or phrases in the open-ended responses. Respondents could indicate multiple items in their comment, each is represented in the summary.

- 19 respondents provided information about other trail improvements.
- 4 respondents wanted to do nothing in this section of the park.
- 3 respondents wanted pedestrians and bicyclists to be separated either by providing a gravel path for pedestrians, diverting bicyclists to the street, or road markings/textures to indicate uses.

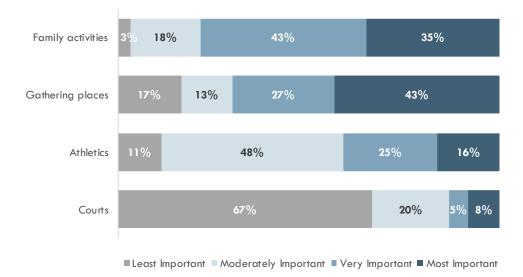
- More focus needs to be placed on the connection between East Mercer and the Trail. This is a very high demand route that is very dangerous for bicyclists and pedestrians.
- You put cyclists at risk when you mix them with pedestrians. They don't want to be there and you should do all to assist them finding good routes on the street.
- I think if you can provide a separate, gravel pedestrian path it would be nice. I just don't think there's space for it through most of this area.
- Handicap access Parking. This is directly adjacent to senior living facilities and there is no additional parking of any kind.
- Please leave the trails as is. What problem are you trying to solve?
- You will have to calm speeds if bikes, e-bikes and pedestrians are going to share this trail. Several segments east of the TC don't have 18' in width and so you will end up with concrete from the I-90 retaining wall to NMW which will be around 40' of pure pavement IN A PARK. Plus, there will be several sections that don't have 18' so the trail will narrow creating risks for everyone.
- Less is more.

Park Programming and Activities

ACTIVITIES



12. Thinking about the images above, please rank the following activities in terms of importance, with 1 being the most important to include and 4 being the least important to include in Aubrey Davis Park.



13. Are there any other activities you want to see added or improved?

		Count	Percent
Better signage		2	7%
Bike park/pump track		1	4%
Bike repair station		1	4%
Do nothing/None		8	30%
Maintain athletic fields		1	4%
Maintain green space/Prioritize open space		4	15%
Off-leash area		3	11%
Playgrounds		1	4%
Prioritize pedestrians		1	4%
Questions about or unhappy with survey		3	11%
Restroom		3	11%
Seating		1	4%
Stages		1	4%
Water fountain		1	4%
	Answered	27	
	Skipped	86	

Note: Items listed in this summary were compiled from key words or phrases in the open-ended responses. Respondents could indicate multiple items in their comment, each is represented in the summary.

- Direct cross Island bike traffic along specific trails and lessen that impact on other activities.
- Open, green space is the #1 priority.
- Plenty of benches for seniors to sit.
- Playgrounds... it's a particular need in NE quadrant of island segment 8 of Aubrey Davis Park.
- Less is more. The park is fantastic the way it is.
- I would like the park to remain and be enhanced as a recreational area maintaining its natural park like setting. Less concrete, more grass.
- The fields need to be better maintained. They are already athletic fields so maintain them better.

 There is a growing demand for citizens on the island to have more access to field space.
- No but please do what you can to minimize more pavement. Make the courts we've got more multiuse so that we don't remove any more grass/trees from the existing park.

PARK ON THE LID



14. What recreation programs or activities would you like to see in this part of the Park?

		Count	Percent
Gathering places		16	27%
Family activities		9	15%
Athletics		8	13%
Courts		4	7%
No major changes, maintain and enhance existing vegetation and in	frastructure	33	55%
Anything else?		15	25%
Better signage		2	3%
Do nothing/None		8	13%
Maintain green space/Prioritize open space		4	7%
Off-leash area		1	2%
Questions about or unhappy with survey		2	3%
	Answered	60	
	Skinned	53	

Note: Items listed under "Anything else?" were compiled from key words or phrases in the open-ended responses. Respondents could indicate multiple items in their comment, each is represented in the summary.

 Most respondents didn't want any major changes, but were looking for maintenance of existing vegetation and infrastructure

- Less is more. The park is fantastic the way it is. Get out of the business of providing fun.
- Leave it as is
- There are already plenty of activities no need for more just better maintenance of what we have
- Sprinklers so grass and trees don't die
- IT IS A PARK. Aubrey Davis and the citizens of MI spent 20 years fighting for this PARK. Keep it a park. No new development or wider trails or impervious surfaces.
- Welcome sign showing map of the area and safety information for cyclists.





Existing Trail

Existing Trail, Bypass Route
Right-of-Way

15. What recreation programs or activities would you like to see in this part of the Park?

		Count	Percent
Gathering places		18	29%
Family activities		18	29%
Athletics		16	26%
Courts		10	16%
No major changes, maintain and enhance existing vegetation and infrast	ructure	24	39%
Anything else?		23	37%
Add gravel walking path		1	2%
Better utilize Opportunity Area B		1	2%
Bike park		1	2%
Do nothing/None		6	10%
Expand playground		1	2%
Improve athletic fields		2	3%
Maintain green space/Prioritize open space		6	10%
Off-leash area		1	2%
Prioritize pedestrians		1	2%
Unobtrusive art (e.g. murals)		2	3%
Wider path		1	2%
	Answered	62	
	Skipped	51	

Note: Items listed under "Anything else?" were compiled from key words or phrases in the open-ended responses. Respondents could indicate multiple items in their comment, each is represented in the summary.

- 39% of respondents would like to see no major changes but instead maintenance to existing vegetation and infrastructure.
- 29% of respondents wanted to see gathering places and family activities in this part of the park.

- Add off lease area with separation from trail. Currently used that way now.
- This section of the trail is for families and walkers and should be kept that way to encourage its use.
- Aesthetics. Ugly industrial features make it unwelcoming and under-utilized.
- Less is more. The park is fantastic the way it is. The open fields are fantastic. Don't screw it up.
- Refurbish the athletic field. Paint the exhaust towers so that they better blend with the park like/natural setting. Have a local contest for the best community mural design for the wall by the basketball court
- The athletic fields are already there and there is increased demand for their use. Maintain them better than they are today and give preferential treatment to local uses. Kids and seniors first, then local island adults (users should provide records of participants).
- There are opportunities for unobtrusive art here murals or the like.





Existing Trail

Existing Trail, Bypass Route
Right-of-Way

16. What recreation programs or activities would you like to see in this part of the Park?

		Count	Percent
Gathering places		16	26%
Family activities		1 <i>7</i>	28%
Athletics		19	31%
Courts		7	11%
No major changes, maintain and enhance existing vegetation and infrastru	cture	24	39%
Anything else?		19	31%
Better signage		1	2%
Bike park		1	2%
Do nothing/None		5	8%
Improve water fountain		1	2%
Keep paths		1	2%
Maintain athletic fields		2	3%
Maintain green space/Prioritize open space		4	7%
Off-leash area		1	2%
Playground		1	2%
Reduce bike/ped conflict, reroute bike traffic, exclude cyclists		3	5%
Restroom		1	2%
	Answered	61	
	Skipped	52	

Note: Items listed under "Anything else?" were compiled from key words or phrases in the open-ended responses. Respondents could indicate multiple items in their comment, each is represented in the summary.

- 39% of respondents wanted to see no major changes in this part of the park.
- 31% wanted to see athletics, 28% wanted to see family activities, and 26% wanted to see gathering places.

- Open green spaces are the priority!
- This area has gathering places, family playgrounds, baseball fields and tennis courts are a few hundred yards away. Nothing needs to be added.
- The open fields are fantastic. Don't screw it up.
- ... It is very dangerous for small children on the trail at the bottom of the incline because the bicyclists whizz past at very high speeds and are unable to stop for meandering toddlers.
- The athletic fields are already there and there is increased demand for their use. Maintain them better than they are today and give preferential treatment to local uses. Kids and seniors first, then local island adults (users should provide records of participants).

TOWN CENTER



17. What recreation programs or activities would you like to see in this part of the Park?

	Cour	nt	Percent
Gathering places		15	26%
Family activities		15	26%
Athletics		5	9%
Courts		3	5%
No major changes, maintain and enhance existing vegetation and infrastructure		20	35%
Anything else?		26	46%
Add sculpture		2	4%
Better signage		1	2%
Bike park		1	2%
Bike share parking		1	2%
Do nothing/None		5	9%
Exclude bikes		1	2%
Improve trail/Keep trail		2	4%
Maintain green space/Prioritize open space		6	11%
Off-leash area		1	2%
Playground		1	2%
Seating		1	2%
Questions about or unhappy with survey		1	2%
Safer road crossings		1	2%
Separate bikes/ped		3	5%
Answ	vere d	57	
Skipp	ed	56	

Note: Items listed under "Anything else?" were compiled from key words or phrases in the open-ended responses. Respondents could indicate multiple items in their comment, each is represented in the summary.

- Continue focus on safety/separation of bike users from pedestrians along the area in front of the Park n Ride lot, especially given the new configurations for transit traffic once the LINK station opens.
- This is a tiny section why are you even thinking of adding anything here? Right now it offers grass and trees. That's all that's needed.
- The grass often browns out and dies there. Needs to be watered better
- Keep it low impact there is a lot of traffic and noise so just trees and other natural improvements to reduce both
- Leave as is. Eliminate bicycles for individuals over the age of 12. This is a walking path next to two senior living facilities.
- Perhaps add a sculpture.
- Do not remove the trail through this area.





Existing Trail

Existing Trail, Bypass Route
Right-of-Way

18. What recreation programs or activities would you like to see in this part of the Park?

	Count	Percent
Gathering places	9	16%
Family activities	3	5%
Athletics	3	5%
Courts	0	0%
No major changes, maintain and enhance existing vegetation and infrastructure	24	43%
Anything else?	31	55%
Better signage	1	2%
Better trail connections	1	2%
Bike park	1	2%
Bike share parking	2	4%
Create a direct bike path with better flow	3	5%
Do nothing/None	4	7%
Improve trail	1	2%
Maintain green space/Prioritize open space	7	13%
More parking	1	2%
Prioritize pedestrians	1	2%
Questions about or unhappy with survey	3	5%
Retail/café	1	2%
Seating	2	4%
Separate bikes/ped	4	7%
Traffic calming	1	2%
Water fountain	1	2%
Answered	56	
Skipped	57	

Note: Items listed under "Anything else?" were compiled from key words or phrases in the open-ended responses. Respondents could indicate multiple items in their comment, each is represented in the summary.

- The key in this section is to put pedestrians first and to ensure cyclists (not families) know how to cross the island and avoid the trail.
- Better trail connection across driveways
- We don't want to see I-90, hear it, or smell it. Enhance the shrubs and trees. New planting, irrigation. Keep the woodsy feel on the bridges.
- Bicycle lockers for last mile commuters or those wanting to check out the area on foot.
- Leave as is... no reason to spend more money.
- Create a direct path for bikes, multimodal through this area. Diverting behind the Park N Ride will be problematic. Remove the yield sign and install stop sign for cars exiting I-90 and turning right. Very dangerous.
- If you want to divert walkers and bikers through here, please do more to mitigate traffic noise. Also, as a cyclist, I wouldn't go that way due to the sharp turns I'm just going to head in front of the P&R. And that's a residential area w/ houses and apartments. I suspect the residents will want some protection of their cars & property from the traffic.





Existing Trail

Existing Trail, Bypass Route
Right-of-Way

19. What recreation programs or activities would you like to see in this part of the Park?

		Count	Percent
Gathering places		1 <i>7</i>	30%
Family activities		13	23%
Athletics		4	7%
Courts		1	2%
No major changes, maintain and enhance existing vegetation and infrastruct	ure	21	38%
Anything else?		24	43%
Better access		1	2%
Better signage		2	4%
Bike park		1	2%
Do nothing/None		4	7%
Maintain green space/Prioritize open space		8	14%
Off-leash area		1	2%
Picnic tables		1	2%
Questions about or unhappy with survey		2	4%
Restroom		1	2%
Safety: improved lighting		2	4%
Safety: improved road crossings and slipways		2	4%
Shelter with seating		1	2%
Water fountain		1	2%
	nswered	56	
S	kipped	57	

Note: Items listed under "Anything else?" were compiled from key words or phrases in the open-ended responses. Respondents could indicate multiple items in their comment, each is represented in the summary.

- The slipway and crosswalks at the I-90 exit need to be addressed. They are very dangerous and place users at risk of severe injury, in addition to increasing the likelihood of all crash types.
- Keep the open green space and trees!
- A good place for another bathroom/fountain
- Need better lighting on this section for night time bicycle commuters
- Somewhere with a roof and place to sit down. Grab a snack, get out of rain or sun. Chill for awhile.
- I don't see a need to add anything here. It is lovely open space.
- Keep it green. Keep it natural. Make it more like Pioneer Park
- Replace the yield sign with a stop sign for cars exiting I-90 and turning right. Dangerous situation even with expanded view.

EAST SEGMENT



20. What recreation programs or activities would you like to see in this part of the Park?

		Count	Percent
Gathering places		5	9%
Family activities		5	9%
Athletics		4	7%
Courts		1	2%
No major changes, maintain and enhance existing vegetation and infrastru	cture	26	46%
Anything else?		30	53%
Better signage		2	4%
Bike park		1	2%
Do nothing/None		5	9%
Improve/repave/widen trail		10	18%
Maintain green space/Prioritize open space		2	4%
No parking		1	2%
Prioritize pedestrians		1	2%
Safety: improved lighting		4	7%
Safety: improved road crossings		1	2%
Questions about or unhappy with survey		1	2%
Seating		1	2%
Separate bikes/ped		2	4%
Traffic calming		1	2%
	Answered	57	
	Skipped	56	

Note: Items listed under "Anything else?" were compiled from key words or phrases in the open-ended responses. Respondents could indicate multiple items in their comment, each is represented in the summary.

- The path needs to be widened and intersection visibility improved.
- Trail widening and improvements. This is the most critical section of the trail. Install or improve lighting in certain sections where trail intersects with roads
- "Flattening" of trail that is currently uneven due to tree roots under pavement; clearer delineation between fast cycle-thru traffic and pedestrian usage
- Trail is way too narrow in here for all of the multiple users.
- It is important in this area to show cyclists how to reach the street and protect pedestrians so they can walk safely without cyclists to the Park and Ride.
- Crossing lights at major roads. The kind that can be activated by the walker or bicyclist.
- The trail should be more dedicated to pedestrians as most cyclists use North Mercer Way.
- Signage with name of park. Distance markers in miles.
- This is a dark, narrow, dangerous area used by bikes, scooters, and pedestrians who used for recreation and commuting. The trail needs to be widened and lights installed.





Existing Trail

Existing Trail, Bypass Route

Right-of-Way

21. What recreation programs or activities would you like to see in this part of the Park?

	Count	Percent
Gathering places	15	27%
Family activities	14	25%
Athletics	8	14%
Courts	3	5%
No major changes, maintain and enhance existing vegetation and infrastructure	19	34%
Anything else?	23	41%
Better signage	2	4%
Bike park	1	2%
Boating support	1	2%
Do nothing/None	5	9%
Improve access connection	5	9%
Improve multimodal capacity/widen trail	4	7%
Maintain green space/Prioritize open space	4	7%
Don't build multifamily	1	2%
Playground	1	2%
Separate bikes/ped	1	2%
Questions about or unhappy with survey	1	2%
Answ	rered 56	
Skipp	ed 57	

Note: Items listed under "Anything else?" were compiled from key words or phrases in the open-ended responses. Respondents could indicate multiple items in their comment, each is represented in the summary.

- More focus needs to be placed on improving the connection from the park South of the 90 on ramp and the trail. The slipway from East Mercer to the on ramp is very dangerous and of limited utility to vehicles in terms of time savings.
- Improve access to and surface on East channel bridge, especially for bikes. The current trail is bumpy and access from MI is narrow.
- Keep Sculpture park. No density bldgs that would bring crowds.
- This is an entrance area for commuting and club cyclists and what is most important here is to address their needs so they know how to cross the island safely without having to risk mixing with pedestrians.
- playground; connector trail to Mercerwood neighborhood via city hall property.
- A wayfaring sign if this is a local access point. Get from trail to off trail facilities.
- This is primarily an open space and should be maintained as such
- Keep it green. Keep it natural make it more like Pioneer Park unless an additional athletic field was added
- Leave as is no reason to spend more money.
- Improve capacity to move multimodal transportation through this area.

Demographics

22. What neighborhood do you live in?

	Count	Percent
South End	7	12%
Mercerwood	5	8%
West Mercer	4	7%
East Seattle	3	5%
Ellis Pond	3	5%
North End	3	5%
Parkwood	3	5%
Town Center	3	5%
East Mercer	2	3%
First Hill	2	3%
Island Point	2	3%
The Lakes	2	3%
Groveland	1	2%
Mercer First	1	2%
Mercer Island Estates	1	2%
Mercerdale	1	2%
Other (please specify)		
Seattle	10	17%
Mercer Island	4	7%
Redmond	1	2%
No answer	1	2%
Mercer Island Total	47	80%
Seattle Total	10	17%
Other Total	2	3%
Answere	d 59	
Skipped	54	

Note: Items listed under "other" were compiled from key words or phrases in the open-ended responses. Any neighborhood listed has been coded to the respective city.

- 80% of respondents are from Mercer Island, while 17% are from different neighborhoods in Seattle including the U District, Capitol Hill, and Beacon Hill.
- Of the respondents on Mercer Island, the most responses came from the South End (12%), followed by Mercerwood (8%), and West Mercer (7%)

23. What is your age?

		Count	Percent
Under 18		0	0%
18-24		1	2%
25-34		9	14%
35-44		12	19%
45-54		12	19%
55-64		10	16%
65+		19	30%
	Answered	63	
	Skipped	50	

Aubrey Davis Park Master Plan

Open House #1 | MEETING NOTES

February 28, 2019

Plan Area

Notes

VISION - Goals

Provide for a variety of uses and activities (10 dots)

- I enjoy seeing all the activities happening at this park all year long
- Given the number and variety of uses the whole park should be an "on-leash" area
- Inclusive of all users
- Expand trail & make it safer

Retain the natural park character (24 dots)

- Yes this is a #1 priority (x2)
- Green open space is a treasure. Retain as much as possible
- Trees are too tall! Cut/trim so as not to block views of Seattle
- Cut the tall overgrown trees by the playground

Allow for a variety of trail experiences (10 dots)

- Move bikes to the road
- Maybe consider dogs kept ON leashes on the trails
- Separate bikes from walkers, runners, strollers, toddlers
- Separate bikes and other uses with lane markers (+1)
- Moving bikes to the road serves too few riders; the trail is great
- Own bike lanes; walkers afraid to get hit
- Separate bikes from off-leash dogs

Enhance arts and cultural heritage (7 dots)

- The sculpture park is also a gem; consider expanding areas where art is placed
- I love the happy surprises of art and sculpture in our parks

What is missing in the vision? What would you change?

- After soccer/lacrosse/volleyball activities there should be park maintenance to immediately repair divets – torn-up areas
- Green spaces provided by ADP is very important to healthy lifestyle options of residents – do not develop, leave it alone
- I support art in the parks and cultural activities



1

- Balance regional need with local priorities; don't allow big government to stamp out local control
- Aubrey Davis' vision is missing from here to isolate the freeway from Mercer Island
- Honor man, vision, accomplishments
- Vision statement to have reference to original intent to not see, hear, or smell [I-90]

Other (sticky note comments)

- Vegetation replacement priorities: drought tolerant, native, non-invasive! Pollution tolerant, improve soil
- The park is loved but needs TLC
- "We built it and off islanders use it"
- Follow through with promises made use of \$\$
- Keep I-90 invisible

VISION – What makes a great place?

 Love the ideas in the images with festival lighting, a natural wood balance beam, and red ribbon park

PROCESS TO DATE

Under "Sports and Boating"

No more parking is needed; all spaces are only taken for times like Blue Angels

KEYMAP

- Crosswalk flashers when people are using at the west end near I-90 entrance
- Permanent restroom at west end would be great
- Remove the painted mural at the I-90 exit at West Mercer, Awful
- I love the new mural! Restful after coming from the city
- Off-leash in lid park is great keep it that way! Fence off off-leash to keep separate from trail
- Avoid herbicides, compost trimmings, light pathways, use solar panels, and include multi-lingual signage
- Add walking trail to "wooded" section (not a bike path a "rustic walking path")
- Walking along natural paths
- Keep I-90 bike trail open for bike commuters
- Keep plant height less than 5'
- Be sustainable
- Updates on process on website, etc. as a YouTube video
- Signs in parks/landscape in multiple languages
- Do a story map for Aubrey Davis Park (like they did for sculpture gallery)
- Survey too many questions



ACTIVITIES

Gathering (1 dot)

(One dot on mound photo)

Family Activities (2 dots)

- (One dot on artful sandbox photo)
- (One dot on playground photo)

Courts (1 dot)

- (One dot on court photo that says "Tennis Courts")
- Tennis courts have many cracks that need repair
- Tennis court nets are broken
- Court is cracked fix cracks

Other/What else?

- Off-leash dogs need to be in fenced area please
- I like things just as they are no wider paths

PROGRAMMING Segment 1

Passive recreation such as fishing at the water access point

PROGRAMMING Segment 2

Area C

- (Sports dot on field)
- (Gathering area dot on field)
- (Family activities dot on field)
- Trees way overgrown. Can't see beautiful views that the island is so lucky to have
- Trees are overgrown onto trail on southeast side of park (x2)
- I lead group bicycle rides and I'd love to start from the Segment 2 parking lot but the time limit is 2 hours; typical bike ride is 4 hours

Trail

- Trail 6' wide only through park
- No change in width of path wider and faster bikes are more dangerous to other users
- Bikers zoom so fast they almost hit pedestrians, especially the elderly. Need separate bike lanes
- Trail 10' wide
- Need fence between dog areas and trail; poop bag dispenser and garbage can and signage at voice control



Area B

- (Sports dot in Area B)
- (Gathering dot south of playground in Area B)
- Keep Area B as a family/open area

Tennis Court Area

- (Sports dot in tennis court area)
- (Family activities dot in tennis court area) (x2)
- Area by the tennis courts has one of the best views in the park how can we make this available to more people
- Need sign-up sheet for courts too many people waiting/fighting for court time

Other

- Survey didn't consider "no change" option as if nothing is there now
- After activities on fields immediate maintenance repairs to divets/torn up areas, etc.
- No field lights and no astroturf please, thanks
- All lighting should point down and not shine into neighborhoods or the eyes of migrating birds
- Stacks could be amazing pieces of artwork
- Basketball court area could be a stunning piece of art
- Keep park as is and no reason for any change and can't afford it
- In WSDOT maintenance area: more sport courts in addition tennis, pickleball, table tennis, etc.

PROGRAMMING Segment 3

Other

- Ivy is killing the trees; please remove it
- No more rubber matting and no more plastic [in playground]; it should be more natural
- Major trail to town center going east on south side of Area A
- Transient drug use in forested area on the west side of I-90 and N Mercer Way intersection
- First hill does not have sidewalks for the walkers; provide walkers with a trail loop around the perimeter of the Aubrey Davis lid park
- Bikes should use street not park park is for kids and residents
- Bikes belong on streets NOT in park
- Cars come too fast going north/south on 72nd
- Need crosswalk connecting top of ramp across 72nd



 Vehicular conflict zone at 72nd and 24th – possible to route cars onto 71^{st;} low visibility due to grades; pedestrian crosswalk not visible at top of hill

Ramp to 72nd Ave SE

- Opportunity for artwork along ramp wall
- Ramp is first opportunity for parks to get off street keep it

Restroom Conflict Zone

- (Gathering area dot on field)
- Loop around field used as trike trail conflict with faster bikes around restroom
- Conflicts with bicyclists need to watch out for dogs here. Blind spot they are going too fast
- Re-route bikes behind restroom

PROGRAMMING Segment 4

Opportunity Area F

- (Gathering area dot here)
- Less grass; sustainable groundcover and more edible plants

76th Ave Overpass

- Irrigation leaking/problems in 76th Ave overpass
- Realign trail here for safety

Other

- (Gathering area dot at cul-de-sac on Sunset Highway)
- Foot, bike trail to 77th Ave SE (From bike path along N Mercer Connector)
- Madrona (cropped) creating sight distance issue at intersection of N Mercer Way and 76th
- Boundary check just north of this tree
- Trees that have been cut because of disease do not have to be replaced. Use money for more trees needing replacement elsewhere
- Maintain trees all cedars dying along corridor
- Drug use and dumping at NE corner of 77th Ave SE and N Mercer Way
- Terrace trail along contour and open understory (reduce homeless)

PROGRAMMING Segment 5

Other

- Love to see more public art
- Bikes in bike only lane
- Keep bikes on road (for bikes going east on SE 24th street)
- Yes, bikes on road



Sound Transit Parking Area

- Need place for car share and drivers to drop-off/pick up riders
- Different colors between peds and cyclists would be better can't see symbols from a far distance
- Hate green, walkers go on full width
- Need a bus rider drop-off/pick up area
- Bicycle crossing in blind spot of left turn vehicle hazard
- Please add yield sign for cyclists travelling east on N Mercer Way to yield to cars turning left (North) at 81st SE

New Sound Transit Station

- West end: Too much transparency and doesn't meet original MOA & intent
- East end: Keep lots of green and add more trees at entry
- East end: Minimal change keep just as green and replace landscape

Sculpture Garden

- Mitigate the freeway noise and sight of new 77th Ave light rail station by re-planting evergreen trees in the open space where trees have died behind the bench
- Incorporate seating artistically along path
- I love artwork in the community

PROGRAMMING Segment 6

Opportunity Area G

- Better walking space between SE 27th Street and entrance to Opportunity Area G
- Entrance to Luther Burbank Park from city
- Entrance to Luther Burbank Park from town center
- (Gathering area dot in NE corner)
- Luther Burbank outreach center

Opportunity Area H

- "The Lookout" overhang area to the north
- (Gathering area dot in north section)
- Name and sign as "Luther Lid"
- Keep open/natural area

Other

- Keep the bikes out of the park
- No bikes in park
- Keep bikes on the I-90 bike trail



No improvements and activities wanted in this part of the park

PROGRAMMING

Segment 7

Other

- Connect Shorewood and Upper Luther Burbank Park via trail on south side of I-90
- We like the park as it is! No changes! Use \$ for maintenance not new construction
- Complete east portion of Upper Luther trail up into Shorewood now only ending in the ravine
- Existing trails to ravine in cul-de-sac in Shorewood neighborhood
- No improvements or activities wanted in this part of the park
- Put some water in the planters along the Shorewood drive overpass

Bikes

- Bikes here along N Mercer Way
- Put bikes on road (widen) and 6' trail only
- The city spent a lot of money making roads safe for bikers; keep them on roads

PROGRAMMING Seament 8

Boat launch

- Parcel by the boat launch should be acquired
- Restroom in area just to the right of the boat launch

Opportunity Area I

- (Gathering area dot here)
- (Family activities dot here)
- There are no public playgrounds in this quadrant of the island would be great to see a small playground for kids (x2)
- Access area for gatherings, bike rides/events (gather and park here)

Opportunity Area J

- (Family activities dot here) (x2)
- Protect bike/pedestrian access to park along E Mercer Way

Other

- (Family Activities dot in forested area behind Bright Horizons)
- Connector Trail to access park from Mercer Wood neighborhoods
- Pedestrian scale lighting to improve commute and improve safety
- Fix root bumps & cracks in asphalt of bike trail



TRAILS Lidded Park

- Add restroom on West side
- Trees along west side of I-90 trail need to be cut are way overgrown
- Bikers speed down this hill [west side of I-90 trail]
- Loop walking trail along north side of lidded park
- Make it lighted (x2)
- Bikers speed on trail down the hill east of W Mercer Way not safe for walkers
- Entrance to park needs barricade between 66th Ave parking lot and trail
- This sidewalk is bad easy to fall down
- Bikes speed around corner approaching 72nd overpass
- Improve this area only at trail and overpass intersection
- Tennis courts: fix cracks, sign-up sheet (always people)
- Fix courts
- Sidewalk access to park on the north side of park at 72nd
- No sidewalks in neighborhoods south of park need a place to walk!
- Love having sculpture in this park
- Bikes & off-leash dogs conflicts
- Fencing or designated off-leash area
- Keep trail width as-is (x3)
- Safer roads for hwy bike users trail for everyone else on other side

TRAILS Town Center

- Move cyclists to road northbound (right lane shared with bus)
- How will bikes get from bike trail to bike parking on 77th at light rail? Consider ped/bike/bridge to facilitate safe crossing
- Needs trees at sculpture garden
- Accommodate bikes through I/S of 81st and the PiR. Explore bike signals. High conflict areas that need fix on N Mercer Way
- Right hook issues at park & ride entry; signs, bike signal
- Need WF signs; bikes at park and ride
- Very tight spot at Island Crest Way apartments not much room
- Sign alternate routes for bikes to avoid pinch point
- Tully's site How will we get # cars in and out of here?
- Intersection with all extra cars at Sunset Hwy and 77th
- Lots of congestion on city streets on SE 27th

TRAILS East Segment

- The wider you make it the more it'll attract users.
- Concerns with congestion at intersection from current land uses
- Cross Section D No shoulder, but separate paved and gravel path where possible
- Safety warning (balls)
- Using road more because of bumps (roots) in trail



- Accesses to trail are dangerous
- Move high-speed cyclists to North Mercer Way
- Faster routes to trail are dangerous

TRAIL EXPERIENCE

- Trail signage where am I supposed to be? Bike signal at Park & Ride
- Wayfinding
- Map of the park mileage marker
- Save the trees mature ones
- Save the trees
- Preserve the natural feel of trail
- City to provide specific location of conflicts and accident data
- Need to get independent counts for bicyclists on existing trail

Trail Design

- 14' trail probably a good idea more leisurely, comfortable, safer.
- Keep to the 10' provide a second separated pedestrian trail
- Narrow trails promote slower speeds & safety!
- Delineated trail; separate trail for cyclists and peds
- Please do not widen trail!
- On 14' bike path, be sure to have a center stripe
- Please don't allow paths to be widened
- Very opposed to widening any portions to 14' (x7)
- Separate bike lanes! Cyclists move way too fast. All weave through pedestrians (esp. elderly). Very unsafe.
- Bikes belong on the roads not on park trails- dangerous for everyone else!
- Lighting on trails
- Separate bikes & peds, more "no dog" signs, voice control is a problem
- Keep to the 10'; provide a second separated ped trail
- 2 paved trails to separate wheels from peds (See Myrtle Edwards Park) by C. Ridolfi
- Separate paved & gravel trails where possible; through cyclists should be on the road
- Dogs on-leash
- Only widen portions to address conflicts

Trail Location

- Trail to Upper Luther Burbank needed
- Keep the bikes out of the park
- Bikes use streets not park paths



• The paved I-90 bike trail is important for bike traffic and off-island including bike commuters and recreational riders.

Trail Users

- Safety for pedestrians getting to & on the trail
- No electric bikes on pathways
- Widen trail, slow down cyclists!
- The 1% experienced/confident bikers do not share the trail. Too fast for conditions!

TRAIL EXPERIENCE

Wheels

- 3 dots faster through cyclist
- 5 dots fitness cyclist/group riders
- 0 dots e-bike cyclist
- 6 dots casual through cyclist
- 4 dots casual cyclist
- 2 dots first/last milers
- 3 dots family cyclist
- 1 dot alternative wheels
- 0 dots assisted mobility

Feet (4 dots in general)

- 8 dots jogger/runner
- 4 dots fitness pedestrian
- 9 dots casual pedestrian
- 1 dot groups walking
- 2 dots walking with strollers
- 3 dots elderly and senior walkers
- 1 dot visually impaired pedestrians

Other:

- Please consider bicycle commuters (should be added as a category)
- This isn't Mercer Island
- How about the casual pedestrian?
- Scooter share lime scooters
- Note no bikes belong on the roads!
- Elderly this is a good one; putting bicyclists on the same path as the elderly; on your left
- Who is supposed to be on the left (x2)



Mercer Island Aubrey Davis Park

DRAFT July 5, 2019 | Survey Analysis

Survey Overview

The second Mercer Island Aubrey Davis Park Survey was designed to complement the second open house, and similar to the open house, solicit feedback on the preliminary design options presented for Aubrey Davis Park. The survey was open from April 23rd, 2019 to June 7th, 2019. It is important to note that this is not a statistically valid survey.

The survey was presented as a graphic narrative, using the ESRI StoryMap platform with integrated design concepts and survey questions throughout the narrative. It was intended to be a more immersive survey, closer to the experience of attending an open house versus taking an online survey. The general structure showed the respondent a set of design concepts for a particular area of the park, then asked for feedback on those specific design concepts for that area. It was designed to take 15-20 minutes to complete, although that time varied due to the high amount of open-ended questions.

There were eight sections of survey:

- 1. Corridor Improvements
- 2. North and South Trail Options
- 3. East End Option
- 4. Luther Burbank Lid Option
- 5. Park on the Lid West Mercer Way to 72nd Avenue SE
- 6. Park on the Lid -72^{nd} Avenue SE to 74^{th} Avenue SE
- 7. Park on the Lid SE 24th Street Open Space

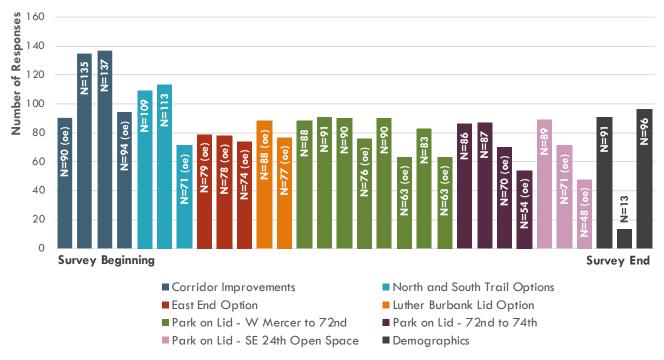
While the survey was implemented to avoid people taking the survey multiple times based on the web settings used, it is possible that an internet-savvy user could have taken the survey multiple times in order to emphasize their opinion on the planning process.

The completion of the survey dropped off as users continued through the sections, as shown below in Exhibit 1.



1

Exhibit 1. Responses per Question



Note: OE in parenthesis (oe) signifies open-ended response question.

The Corridor Improvements and North and South Trail Options sections had the highest response rate, with the middle and end sections having a lower response rate overall. Additionally, the open-ended questions had far lower participation than questions in which the user gave a number rating or selected from a multiple-choice list.

Overall, the most common theme within the responses was to do nothing, and that outside of some safety improvements or better signage, the park functions well as it currently exists. Another theme was limiting the amount of new pavement and hardscaping.

The contingent of respondents speaking against any investment into the design options shown, and master planning process in general, was quite vocal and descriptive in the ways they felt this process was not a good use of money. Conversely, other users supported the long-term makeover of the park, and favorably viewed the design options shown.

The overall opinions expressed in the survey are highly varied, and in instances where specific design options were provided, favorability was often split such that no clear option was preferred, except in the instances where 'do nothing' or 'neither' was an option.

Corridor Improvements

1. Do you have any comments about the proposed trail improvement to the EAST CORRIDOR portion of the park only?

	#	%
Like the view provided by the balcony	1	1%
Address rough trail surfaces	1	1%
Against due to concerns about costs	7	8%
Against due to lost natural area	8	9%
Against use by bicycles	4	5%
Against widening for bicycles	1	1%
Bicycles should be on the street	4	5%
Concern about gravel for ADA accessibility	3	3%
Desire better pedestrian access to trails	1	1%
Do nothing	14	16%
General support	3	3%
Make the trail narrower	1	1%
More lighting	1	1%
None	11	13%
Not clear on proposal	2	2%
Preserve natural features	1	1%
Safety issues at crossings	1	1%
Signage and speed enforcement needed on trail	5	6%
Support trail improvements and shared use of trail	10	11%
Use native plants	1	1%
Want more differentiation between sections for bicycles and pedestriar	6	7%
Want signage	1	1%
TOTAL:	87	
Skipped:	54	

Note: Items listed in this summary were compiled from key word or phrases in the open-ended questions.

Sample open-ended responses

- Thank you for doing this! I particularly like the idea of a "balcony" on the west edge of the tennis courts to be able to sit and view the Seattle skyline and the Olympics.
- No need to change as it is. My family uses is daily and it works great. You want to spend money the city does not have on parks that are working great as they are.
- The restoration after the sewer project should be to the existing configuration. Do not pander to cyclists and make unnecessary changes to roads and trails, or paint ridiculous green paths and other wastes of money. I have cycled all my life and I moved to Mercer Island to escape this kind of stupidity. Do not Seattlize MI.
- Anything that separates cyclists and pedestrians would be a good thing.
- Looks great It's important to have a wide trail here.
- Prioritize pedestrian mobility and safety over bicyclists.
- I think these two options are opposed to what the citizens need or want. With the budget cuts that potentially will effect staffing at schools, the timing of this is not appropriate.
- I'm struggling to understand exactly what is being proposed. The concepts are vague. What would be changed, where?
- Can't you just leave well enough alone? Most of your "improvements" are not that helpful. The only thing that would really help is setting a speed limit for bicycles. They go way too fast, and treat any pedestrians, strollers, dogs on leash, or any thing on the pats as thought they are moving slalom gates. There are some exceptional bikers who are courteous, but they are exceptions.
- 2. On a scale of 1-5 (1- not likely to 5- very likely), how likely are you to support the proposed trail improvement to the PARK ON THE LID portion of the park only?

	#	%
1	50	37%
2	6	4%
3	14	10%
4	22	16%
5	43	32%
TOTAL	105	•

TOTAL: 135 Skipped: 6

The answers are skewed towards either extreme, with 41% of respondents saying they are unlikely or somewhat unlikely to support the proposed improvements, and 44% they a somewhat likely or likely to support the proposed improvements.

3. On a scale of 1-5 (1- not likely to 5- very likely), how likely are you to support potential shoulder, signage, and wayfinding improvements to NORTH AND WEST MERCER WAY portion of the park only?

	#	%
1	47	34%
2	6	4%
3	1 <i>7</i>	12%
4	22	16%
5	45	33%
TOTAL:	137	

TOTAL: 137 Skipped: 4

• The two extremes were represented nearly equally, with 34% of respondents saying they are unlikely to support improvements to North and West Mercer Way portions of the park, while 33% of respondents say they are likely to support those improvements.

4. What would you change about the concepts shown in the Corridor Improvements section above:

	#	%
Add an off-leash dog park	1	1%
Add improved crosswalk	1	1%
Add speed bumps	2	2%
Address rough trail surfaces	3	3%
Against due to concerns about costs	9	10%
Against due to lost natural area	5	5%
Against use by bicycles	8	9%
Against widening	1	1%
Against widening for bicycles	2	2%
Block pedestrian trail from bicycle access	1	1%
Do not add an on-leash dog park	1	1%
Do nothing	1 <i>7</i>	18%
Don't use bright paint	1	1%
General support	3	3%
Include adult fitness equipment	1	1%
Include speed limits and limited to non-motorized bicycles	1	1%
More clear signage	5	5%
None	4	4%
Not clear on proposal	4	4%
Prioritize natural areas	5	5%
Prioritize pedestrian use	3	3%
Prioritize safety	1	1%
Pursue private revenue sources to minimize cost to residents	1	1%
Remove gravel	2	2%
Safety reminders for bicycles	1	1%
Separation for pedestrian and bicycle use is unnecessary	1	1%
Speed limit and leash law enforcement	1	1%
Support widening but concerned about lost natural area	1	1%
Want more differentiation between sections for bicycles and pedestriar	8	9%
TOTAL:	94	
Skipped:	47	

Note: Items listed in this summary were compiled from key word or phrases in the open-ended questions.

- I like it.
- The cost. If the city is has budget constraints that cause it to be unable to fund counselors in our schools, etc... it should not spend \$\$ on the parks unless they are made to be revenue-generating improvements.
- Walking dogs is important and the fast paced bikers are a conflict. I would like to see a specified bike path when coming down the hills so that if we are walking we don't have to watch behind us.
- Leave as is with the exception of adding signage and/or speed bumps where the bikes go too fast close to the play fields
- Glad to see this finally happening!

N and S Trail Options

In this section, the preference seems to differ from the opinions heard at the in-person open house. At the open house, participants seemed to favor the south trail alignment, however respondents of the online survey below were more strongly against the south trail alignment versus the north trail alignment.

5. On a scale of 1-5, where 1 is no way and 5 is absolutely, should the city pursue further feasibility of the NORTH TRAIL OPTION for a new regional trail bypass route?

	#	%
1	32	29%
2	9	8%
3	16	15%
4	18	17%
5	34	31%
TOTAL	100	

TOTAL: 109 Skipped: 6

- Nearly half of respondents (48%) said they think the city should or absolutely should pursue further feasibility of the North Trail Option, while 29% person were strong against this option.
- 15% of respondents were neutral.
- 6. On a scale of 1-5, where 1 is no way and 5 is absolutely, should the city pursue further feasibility of the SOUTH TRAIL OPTION for a new regional trail bypass route?

	#	%
1	46	41%
2	9	8%
3	21	19%
4	11	10%
5	26	23%

TOTAL: 113 Skipped: 2

- Respondents were overall against this proposal, with 41% saying no way, the city should pursue further feasibility of the South Trail Option.
- 19% of respondents were neutral, and just one third of respondents were feeling favorable towards the city pursuing further feasibility of this option.

7. What would you change about the concepts shown in the North and South Trail section above?

	#	%
Add off-leash dog park	1	1%
Add speed bumps	3	4%
Against bright paint	1	1%
Against due to concerns about costs	3	4%
Against use by bicycles	7	10%
Bicycles should use the North Trail option, not the South Trail option	1	1%
Bicycles will continue to use N Mercer Way	1	1%
Choose plants that don't damage the trail	1	1%
Concern about cost	5	7%
Do nothing	11	16%
Do nothing, but increase signage	1	1%
Done	1	1%
General support	4	6%
Improvements for bicycles on N Mercer Way	1	1%
More analysis needed	1	1%
Neither trail	1	1%
No off-leash dog park	1	1%
None	2	3%
North Trail better keeps bicycles away from pedestrians	2	3%
North Trail path does not make sense	1	1%
Prioritize natural areas	9	13%
Separate trails for bicycles and pedestrians are not needed	1	1%
South Trail is most accessible to Seattle neighborhoods and should remain multipurp	2	3%
Support splitting trials for bicycle and pedestrian use	3	4%
Support widening for multipurpose use	3	4%
Trail should parallel N Mercer	1	1%
Unclear on proposal	2	3%
TOTAL:	70	
Skipped:	45	

Note: Items listed in this summary were compiled from key word or phrases in the open-ended questions.

• The largest continency of respondents wished to do nothing at 17%, 13% of respondents said to prioritize natural areas, and 10% were against the use of bicycles.

- I'd not change the trail routing. It's a waste of money. I would support maintenance of the existing trail and greenery.
- Maximally preserve natural habitat and minimize human intrusiveness.
- Leave as is except ensure bike lanes clearly marked on pavement and with warning signs.
- Separate the bicyclists from the pedestrians

East End Option

8. What do you like about the concepts shown for the SE 35TH PLACE CUL-DE-SAC?

	#	%
Boat launch non-pay parking needed	1	1%
Concern about the cost	11	14%
Concern about transient use of parking	1	1%
Connectivity	1	1%
Connectivity and wayfinding	1	1%
Dislike parking improvements	1	1%
General support	11	14%
Need more options	1	1%
None	1	1%
Not clear on the proposal	5	6%
Nothing	23	29%
Parking improvements	11	14%
Parking improvements and seating area	3	4%
Play area	3	4%
Play area, parking improvments, and wayfinding	1	1%
Seating area and wayfinding	1	1%
Water access	1	1%
Wayfinding	1	1%
TOTAL:	78	
Skipped:	15	

Note: Items listed in this summary were compiled from key word or phrases in the open-ended questions.

- Nearly 30% of respondents said they liked nothing about these concepts, and another 6% were not clear on the proposal.
- 14% voiced general support, 14% said they were concerned about the cost, and another 14% said they liked the parking improvements.

- I think this area is underutilized so anything to improve the utilization is good.
- I like the idea of improved wayfinding and signage, though I do not think the area needs to be majorly redeveloped.
- Nothing. Too much manufactured human intrusiveness.
- It provides a great place for transients to park their cars and sleep.
- DO NOT LIKE IT. No one would ever use that play area right next to the freeway. Seems like a
 waste of money.

9. What do you like about the concepts shown for the BOAT LAUNCH AREA?

	#	%
Access	6	8%
Access and play area	2	3%
Concern about the cost	10	13%
General support	8	10%
None	4	5%
Not clear on the proposal	3	4%
Nothing	23	29%
Pedestrian experience	1	1%
Play area	12	15%
Play area and wayfinding	1	1%
Restroom	6	8%
Seating area	1	1%
Wayfinding	1	1%
TOTAL:	78	
Skipped:	15	

Note: Items listed in this summary were compiled from key word or phrases in the open-ended questions.

- Again, 29% of respondents indicated they did not like the concepts shown, and 13% were concerned about cost.
- 15% liked the play area, 10% voiced general support, and 8% liked the bathroom.

- I especially like the play structure for kids, especially near the water.
- This is a boat launch not a playground. We have used this launch for many years and as one of the few boat launches on MI it should stay at it is. Addition of restrooms would be fine.
- Make a value judgement. Not needed.
- The playscape stuff rocks. I've got grandkids!
- We need a bar and party boat area to drive rent revenue for city.
- Getting in and out quickly is the most important thing, not creating art installations.
- Flushing \$20 bills down the toilet would bring more satisfaction to me. This is going to be dark and noisy. No one walks by the boat launch: I used to live by there and no one goes there. Spend money fixing areas and things that people use.

10. What would you change about either of the concepts shown here?

	#	%
Add drinking fountain	1	1%
Add path for pedestrians	2	3%
Boat launch should not be changed	4	5%
Concern about the cost	6	8%
Coordinate with other planned local development	2	3%
Do not include an off-leash dog park	1	1%
Do nothing	22	30%
Ensure adequate lighting	1	1%
General support	2	3%
Improvements should priotize pedestrians and bicycles	1	1%
Include a roundabout	1	1%
Include more natural areas	2	3%
Include more parking	1	1%
Integrate with synagogue	1	1%
Keep restroom	1	1%
Keep the shore area natural	1	1%
No changes	6	8%
None	6	8%
Not clear on the proposal	2	3%
Prioritize natural areas	1	1%
Remove parking	1	1%
Remove play area	5	7%
Remove restrooms	3	4%
Use native plants	1	1%
TOTAL:	74	_
Skipped:	19	

Note: Items listed in this summary were compiled from key word or phrases in the open-ended questions.

30% of respondents suggest doing nothing, while 8% say they're concerned about the cost.

- Be sure to make the restrooms make it into the plan.
- Cul-de -sac should have basic maintenance. Boat launch restrooms would be great but it should stay a boat launch.
- Forget the playscape if Mercer Island is going to pay for it. We have bigger problems on Mercer Island that need fixing, not something new to maintain. If we were in better financial shape, then maybe.
- Looks like a good improvement.
- I question public restrooms their draw for homeless people, public funds for upkeep, security, vandalism.

Luther Burbank Lid Option

What do you like about the LUTHER BURBANK LID concepts shown here?

	#	%
Concern about the cost	7	8%
General support	12	14%
More information needed	1	1%
Natural focus	4	5%
None	2	2%
Not clear on the proposal	1	1%
Nothing	23	26%
Nothing - prioritize natural areas	9	10%
Pedestrian trail on the south side of 1-90	1	1%
Picnic area	1	1%
Picnic area and staircase	1	1%
Play areas	12	14%
Playful design	4	5%
Prioritize natural areas	2	2%
Proximity to dense housing	1	1%
Scenic outlook and staircase	1	1%
Stair connection from 84th Ave and community areas	1	1%
Staircase	4	5%
Too fragile	1	1%
TOTAL:	88	
Skipped:	8	

Note: Items listed in this summary were compiled from key word or phrases in the open-ended questions.

- 36% of respondents said do nothing, or do nothing and prioritize natural areas.
- 14% voiced general support, and 14% supported the play areas

- Very clever! I appreciate the idea of natural looking playstructures.
- I like the idea of adding a play area and trees to the park.
- I think they are beautiful. Luther Burbank provides an incredible opportunity for children to experience the natural world close to the urban center of Mercer Island, so natural play structures seem appropriate and more in line with their surroundings. The structures also may prompt conversations and learning opportunities for children (for example playing the nest structures may lead to learning about our native bird species), and less plastic is always welcome!
- This is ridiculous. Instead of building a playground for children, let's fund YFS counselors to improve their mental health and keep our children safe.
- This space has always been rarely used and any improvements would be a waste of money.

11. What would you change about the LUTHER BURBANK LID concepts shown here?

	#	%
Add shelter	1	1%
Add wayfinding	1	1%
Concern about safety on multiuse path	3	4%
Concern about the cost	8	10%
Concern about vandalism	1	1%
Connect to commercial district	1	1%
Do not remove the basketball courts or include a dog park	1	1%
Do nothing	11	14%
Do nothing - prioritize natural areas	3	4%
General support	8	10%
Improve bike park at Snake Hill	1	1%
Include a grassy field for use as a dog park	1	1%
Include a unique feature like a climbing wall or skate park	1	1%
Include parking	1	1%
nclude solar panels	1	1%
Include trails for pedestrians and bicycles	1	1%
Include volleyball court	1	1%
ncrease ADA accessibility	3	4%
ncrease connection to other parks	1	1%
Keep design simple	1	1%
More information needed	2	3%
None	3	4%
Not clear on the proposal	1	1%
Play areas should be suitable for a range of ages	2	3%
Playful natural elements do not make sense	4	5%
Prioritize natural areas	6	8%
Prioritize walking trails	1	1%
Remove play areas	3	4%
Remove restrooms	1	1%
Replace improvements with unpaved walking path	1	1%
Use funds for park maintenance instead of improvements	2	3%
Use native plants	1	1%
TOTAL:	77	
Skipped:	19	

Note: Items listed in this summary were compiled from key word or phrases in the open-ended questions.

- Eliminate all the manufactured items. They become a target for vandalism and another area of city maintenance burden.
- They represent the desires of out-of-control bureaucrats at the city, county and state levels ALL desiring to burn public resources for the most trivial and frivolous purposes imaginable.
- Make sure there are good walking/ biking trails with wayfinding throughout this lid. My sense is it's not heavily used or even known about.
- Just create a walking path...preferably unpaved

Park on Lid – W Mercer to 72nd

12. On a scale of 1-5, where 1 is no way and 5 is absolutely, should the city consider synthetic surfacing for the soccer field on the lid?

	#	%	
1	39	44%	
2	8	9%	
3	14	16%	
4	11	13%	
5	16	18%	
TOTAL:	88		
Skipped:	8		

 Overwhelmingly, 53% of respondents believed the city should not consider synthetic surfacing for the soccer field on the lid, whereas 31% felt the city should consider this option. 16% were neutral.

13. On a scale of 1-5, where 1 is no way and 5 is absolutely, should West Mercer Way be improved for drop-off and ADA parking?

		-
	#	%
1	37	41%
2	7	8%
3	20	22%
4	10	11%
5	1 <i>7</i>	19%
TOTAL:	91	

Skipped: 5

Over 50% of respondents felt the city should not improve drop-off and ADA parking, whereas 30% felt this option should be considered. 22% were neutral.

EXPANDING GATHERING/FAMILY ACTIVITIES

14. Which concept do you prefer for expanding gathering / family activities in the open space near West Mercer Way and existing basketball courts and why?

	#	%
Option A	10	11%
Option B	28	31%
Neither	52	58%
TOTAL:	90	
Skipped:	6	

Most people (58%) did not feel that either option was suitable. 31% supported Option B, and 11% supported Option A.

Responses if 'Option A' was selected:

	#	%
Add the off leash dog area	1	13%
Better use of space currently used for basketball courts	1	13%
Do not remove the tennis courts	1	13%
Natural play elements	1	13%
Prioritize basketball courts	1	13%
Rain shelter	1	13%
Suggest restricting parking	1	13%
Turfed field	1	13%
TOTAL:	8	
Skipped:	2	

Note: Items listed in this summary were compiled from key word or phrases in the open-ended questions.

Responses if 'Option B' was selected:

Why do you prefer Option B?

	#	%
Option A does not maintain the park's natural look and feel	1	4%
General support	1	4%
Like the bouldering/fitness areas	5	22%
More activities for kids	1	4%
More green space	5	22%
Natural play elements	2	9%
Off leash dog area	2	9%
Preserves basketball courts	2	9%
Prioritize basketball courts	3	13%
Remove off leash dog area	1	4%
TOTAL:	23	
Skipped:	5	

Note: Items listed in this summary were compiled from key word or phrases in the open-ended questions.

- A is ugly, b is ok but don't love it. I REALLY want an open area for dogs. LB was ruined with a silly sand pit and hope that you don't take away our ability to walk when the rain/winds prevent us from using pioneer park.
- Opt B seems is preferred as it seems to leave more of the greenspace intact, which is the point of a park.
- We need more green...trees, plants. This whole plan seems to be catering to kids, what about the adults and dog walkers.
- I like the more natural option as it will fit the location better

Responses if 'Neither' was selected:

Why do you prefer neither option?

	#	%
Do not like off leash dog area	1	2%
Basketball and tennis courts should both be preser	1	2%
Bicycles and pedestrians should not share a path	1	2%
Both options remove green space	8	18%
Concern about the cost	6	14%
Concern about use by the homeless	1	2%
Confused about survey	2	5%
Do not remove the tennis courts	2	5%
More parking is unnecessary	3	7%
Natural play elements	1	2%
No changes are needed	14	32%
None	1	2%
Options cater too much to kids and bicycles	1	2%
Prioritize basketball courts	2	5%
TOTAL:	44	
Skipped:	8	

Note: Items listed in this summary were compiled from key word or phrases in the open-ended questions.

- Most people selected this option because they believe no changes are needed, and don't like that both Option A and Option B remove green space.
- As is a theme throughout the survey, respondents are concerned about the cost of all proposals.

- It's perfect as is. Use the money for other pressing issues around the City.
- Looks like a lot of open space is being taken away with either concept. To me the park is a place to enjoy greenery, not structures or enormous wide pathways. Keep the parks dirt, grass, trees, blackberries, & shrubs, not concrete, structures & wide paved areas.
- Sufficient space exits elsewhere on Mercer Island for Mercer Island citizens. The proposed expansions would encourage regional infringement.
- The park as it is great. It needs some TLC but not a re purposing.
- Picnic areas are ok but I would prefer to keep the area open and natural with trees and grass.
- I like them just the way they are. If you start introducing climbing walls, should someone have a bad fall and injure themselves, are you, the City, responsible? And you keep forgetting, you don't have money. Why are you looking to come up with expensive projects when you don't have money? It doesn't make sense.

TENNIS COURT ACCESSIBILITY AND MORE GATHERING/FAMILY ACTIVITIES IN AREA

15. Which concept do you prefer for making the tennis court area more accessible and programming more gathering / family activities in this area and why? (or neither)

	#	%
Option A	9	10%
Option B	23	26%
Neither	58	64%
TOTAL:	90	
Skipped:	6	

Response if 'Option A' was selected:

Why do you prefer Option A?

	#	%
More functional	1	13%
More aesthically pleasing	1	13%
Offers more seating	1	13%
Prefer off leash area	1	13%
Prefer open lawn	1	13%
Tennis courts are not needed	1	13%
TOTAL:	6	
Skipped:	3	

Note: Items listed in this summary were compiled from key word or phrases in the open-ended questions.

Response if 'Option B' was selected:

Why do you prefer Option B? # % General support 1 13% Includes activities for teens 1 13% More family friendly 13% Paths are more direct 13% Picnic areas 13% Prefer off leash area 13% Preserves tennis courts 1 13% 2 25% Prioritize green space 13% Prioritize play areas 1 **TOTAL:** 10 Skipped: 13

Note: Items listed in this summary were compiled from key word or phrases in the open-ended questions.

Response if 'Neither' was selected:

Why do you prefer neither option?

	#	%
Confused about survey	1	2%
Both options remove green space	1	2%
Cars not needed	1	2%
Concern about the cost	1	2%
Confused by the survey	1	2%
Congestion	1	2%
Do not include the off leash area	1	2%
Encourages use by non-residents	3	7%
Lawn by tennis courts should be repurposed	2	4%
More activities for teens	1	2%
No changes are needed	20	44%
No opinion on tennis courts	1	2%
Not ADA accessible	1	2%
Other activities are needed	1	2%
Park improvements will not be used	1	2%
Parking is currently adequate	1	2%
Preserve the tennis courts	4	9%
Tennis courts are not needed	1	2%
Too elaborate	1	2%
Viewing area instead of tennis courts	1	2%
TOTAL:	45	
Skipped:	13	

Note: Items listed in this summary were compiled from key word or phrases in the open-ended questions.

44% of respondents suggest no changes are needed, 9% wish to preserve the tennis courts, and 7% are concerned the options encourage use by non-residents.

- Keep the playground where it is but make it more interesting and active. Places to hide and climb.
 Less pre-fab boring play structures.
- Saving money by keeping the tennis courts in their current spot, and adding an activity zone is a good balance. Adding many picnic tables in this area will not get as much use for the money.
- The tennis courts are very accessible now, but other activities should be added to the area.
- This area is fine as it is. There is plenty of parking and the picnic tables and open grass areas do not need to be changed.
- FISCALLY IRRESPONSIBLE. COURTS ARE PERFECT. PLEASE STOP ADDING PAVEMENT TO OUR PARKS.
- Increased accessibility to facilities will encourage more off island users.

IMPROVING AREA OF STACKS FOR ACCESSIBILITY AND SECURITY

16. Which concept do you prefer for improving the use of the area around the existing stacks to improve accessibility and increase eyes on the park for safety and security in this area and why? (or neither)

	#	%
Option A	6	7%
Option B	21	25%
Neither	56	67%
TOTAL:	83	
Skipped:	13	

Two thirds of respondents do not like either option.

Response if 'Option A' was selected:

Why do you prefer Option A?

	#	%	
Do not include an off leash area	1	13%	
General support	1	13%	
Open spaces are not cozy	1	13%	
TOTAL:	3		
Skipped:	3		

Note: Items listed in this summary were compiled from key word or phrases in the open-ended questions.

Response if 'Option B' was selected:

Why do you prefer Option B?

	#	%
Bouldering area	1	8%
General support	1	8%
More aesthically pleasing	1	8%
Offers more activities	1	8%
Prioritize green space	1	8%
Security is not an issue	1	8%
Support the off leash area	6	46%
Support the shade structure	1	8%
TOTAL:	13	
Skipped:	8	

Note: Items listed in this summary were compiled from key word or phrases in the open-ended questions.

Response if 'Neither' was selected:

Why do you prefer neither?

	#	%
Area is already a de facto off leash area	1	2%
Concern about the cost	2	5%
Confused about survey	5	12%
Do not include an off leash area	2	5%
Dog walkers concerned about being restricting to	1	2%
Encourages use by non-residents	1	2%
Ensure fence is tall	1	2%
Install cameras	1	2%
More information needed	1	2%
No changes are needed	15	36%
None	1	2%
Off leash area should be fenced	1	2%
Play areas are too safe - saftey is a parent's job	1	2%
Prefer only the look-out area	1	2%
Preserve basketball courts	1	2%
Prioritize green space	3	7%
Remove bushes	1	2%
Security is not an issue	3	7%
TOTAL:	42	
Skipped:	14	

Note: Items listed in this summary were compiled from key word or phrases in the open-ended questions.

There were varied reasons why people chose 'neither', however 36% of those who chose this option suggest no changes are needed.

- I would say just ensure that the fence around is very tall and to make sure that there is very dense vegetation around the fence to prevent anyone from climbing it.
- It's perfect as is. Use the money for other pressing issues around the City.
- People will allow their dogs off leash in that area whether you say they can or not. With no enforcement of the leash rules in that area they have already de facto made it an off leash area and it will be very difficult to change that behavior.
- MI can't afford any part of this "improvement"
- I think we need to take out all the bushes. As someone who lives near the LID this is where all the trouble happens. This is where teens do things like drink, smoke, etc. We don't need added accessibility.
- If the City is concerned about security, install cameras. Allow the community to paint the stacks perhaps a place where graffiti is allowed maybe people would be less likely to do it elsewhere.

Park on Lid -72^{nd} to 74^{th}

17. On a scale of 1-5, where 1 is no way and 5 is absolutely, would you support a concept that included additional ADA parking and a drop-off area near the cul-de-sac at 74th Avenue SE?

	#	%
1	36	42%
2	8	9%
3	11	13%
4	19	22%
5	12	14%
TOTAL:	86	
Skipped:	7	

 42% of respondents are strongly unfavorable to ADA parking and drop-off areas in this portion of the Park on the Lid.

INCREASE GATHERING/FAMILY ACTIVITIES EAST OF BALLFIELDS

18. Which concept do you prefer to increase gathering / family activities in the open space area east of the existing ballfields and why? (or neither)

	#	%
Option A	8	9%
Option B	32	37%
Neither	47	54%
TOTAL:	87	
Skipped:	6	

Response if 'Option A' was selected:

	#	%
Concern about parking	1	20%
Keep tennis courts	1	20%
More green space	2	40%
Support off leash dog park	1	20%
TOTAL:	5	
Skipped:	3	

Note: Items listed in this summary were compiled from key word or phrases in the open-ended questions.

Response if 'Option B' was selected:

	#	%
Expand playground	1	5%
Improve playground	1	5%
Increase gathering spaces	1	5%
Keep tennis courts	1	5%
Like overlook	4	18%
More green space	1	5%
More play structures	2	9%
No change	4	18%
No off leash	3	14%
Support off leash dog park	3	14%
Support trails	1	5%
TOTAL:	22	
Skipped:	10	

Note: Items listed in this summary were compiled from key word or phrases in the open-ended questions.

Response if 'Neither' was selected:

	#	%
Add ballfields	1	3%
Concern about bikes	2	5%
Concern about costs	6	15%
Concern about homeless	1	3%
Confused about the options	1	3%
Increase ADA parking	1	3%
Keep green space	1	3%
Keep tennis courts	2	5%
More green space	3	8%
Neither	4	10%
No change	12	30%
No off leash	6	15%
TOTAL:	40	
Skipped:	7	

Note: Items listed in this summary were compiled from key word or phrases in the open-ended questions.

- Don't love hardscapes. Not sure what you think it will be used for. Prefer as much greenery and open as possible (no fences).
- I use dog parks, they also increase year round use in the park, whereas younger families use the parks less in the winter than dog families
- Playgrounds near sporting fields is very helpful for siblings of athletes. I do love the observation area concept.
- Again I vehemently oppose off leash areas near highly trafficked play areas
- Increased shelters will encourage homeless gatherings like just across the floating bridge in Seattle.
- There are parts of both plans that I like but I don't love either one.

19. What would you change in any of the concepts?

	#	%
Add bouldering area	1	2%
Add parking	1	2%
Add volleyball court	1	2%
Amenities for young people	3	6%
Concern about bikes	4	8%
Concern about costs	8	16%
Concerns about traffic	1	2%
Increase ADA Parking	1	2%
Increase open space	2	4%
Keep off leash	4	8%
Keep tennis courts	4	8%
More open space	1	2%
No change	13	25%
No off leash	5	10%
Reduce concrete	2	4%
TOTAL:	51	
Skipped:	42	

Note: Items listed in this summary were compiled from key word or phrases in the open-ended questions.

- It's perfect as is. Use the money for other pressing issues around the City.
- We need to retain green space. We do not have to pave over areas of the park. Keep it simple and think about how much this will cost. This is not a bicycle throughway. People need to be able to walk and enjoy each other when they meet without worrying about being run over by a fast moving bike.
- I'm guessing that these changes will also include an attempt to limit dogs and their owners from the park. I do not support this so any proposal will also have to state that no new areas will be made out of limits for dogs and their owners.
- Eliminate them...a waste of \$
- Just please leave everything alone. If there is a way to make some traffic calming measures without being gaudy, then fine, but please show us. And also show us where the fast bicyclists will be riding.
- Support Option A if dog park will be in final design. Don't see need for fence around ball fields.
- Not too sold on the off the leash area.
- I support ADA parking & accessibility as well as improved drop off areas, but I don't want to expand parking otherwise. I would like the priority to be to keep our green spaces green and see the city/state prioritize alternative modes of transportation (like bikes/bike shares/walking/bus service) to get to and from the park.
- This all sounds like a significant increase in our property taxes down the road. Enough is enough.

Park on Lid – SE 24th Open Space

20. Which concept do you prefer to increase gathering / family activities in the SE 24th Street Open Space and why? (or neither)

	#	%
Option A	19	21%
Option B	18	20%
Neither	52	58%
TOTAL:	89	
Skipped:	3	

As is a theme throughout this survey, the majority of respondents (58%) did not prefer either option.

Response if 'Option A' was selected:

	#	%
Concerns about safety	1	7%
Like wayfinding	1	7%
More amenities for young people	1	7%
More general use	1	7%
More green space	2	14%
No major changes	1	7%
No more parking	2	14%
No preference	1	7%
Support additional picnic options	1	7%
Visually appealing	3	21%
TOTAL:	14	
Skipped:	5	

Note: Items listed in this summary were compiled from key word or phrases in the open-ended questions.

Response if 'Option B' was selected:

	#	%
More active uses	1	8%
More interactive space	1	8%
No major changes	1	8%
No preference	1	8%
Visually appealing	8	67%
TOTAL:	12	
Skipped:	6	

Note: Items listed in this summary were compiled from key word or phrases in the open-ended questions.

Response if 'Neither' was selected:

	#	%
Concerns about costs	6	14%
Concerns about maintenance	1	2%
Dislike changes	1	2%
More green space	8	19%
More natural materials	6	14%
No changes	10	23%
No major changes	4	9%
No more concrete	3	7%
No preference	2	5%
Preserve green space	1	2%
Too much change	1	2%
TOTAL:	43	
Skipped:	9	

Note: Items listed in this summary were compiled from key word or phrases in the open-ended questions.

- Both of these plans destroy the natural, peaceful part of the park. Most of the people that go there to enjoy nature. This current plans eliminate the glassy areas in favor of pavement.
- It's perfect as is. Use the money for other pressing issues around the City.
- I probably sound like a broken record, but this project is to enhance a green space that crosses Mercer Island. We have plenty of urban space where families can experience modern art, medal structures, and plastic playgrounds. This space is green, should stay green, and should teach our children how to live more sustainably and in harmony with our natural world.
- I don't want to add car access to the park. I think we should keep green areas green. Option B with a parking focus would make this area more unpleasant for cyclists, pedestrians and families.
- I like this playful look with opportunities for kids to engage.
- This area could be used as is for walking up to the more open area where the fields are and dog area is.
- FISCALLY IRRESPONSIBLE. CITIZENS WANT TREES AND NATURAL NATIVE FLORA. PLEASE FOCUS MONEY ON PLATING NATIVE CONIFIER TREES WHERE POSSIBLE
- Let's try and keep it natural !!
- Too much money and citizen time has already been wasted. Citizens do not want wider paths or more paved surfaces in our parks. Retain green space.
- Option B with its artistic use of materials that can also be played with/on is a more visually appealing and functional use of the space.

21. What would you change in any of the concepts?

	#	%
Add bouldering	1	2%
Add off leash	1	2%
Concerns about bikes	1	2%
Concerns about costs	3	7%
Concerns about maintenance	1	2%
Confused	1	2%
Dislike changes	4	9%
Like play structure	2	5%
More ballfields	1	2%
More green space	9	20%
More natural materials	2	5%
More seating	3	7%
No changes	12	27%
No preference	1	2%
Not visually appealing	1	2%
Too much change	1	2%
TOTAL:	44	
Skipped:	48	

Note: Items listed in this summary were compiled from key word or phrases in the open-ended questions.

- Don't put a bunch of structures and concrete in the park!
- Burn them, or visit them on some other community gullible enough to accept your "choices".
- Definitely NO MORE art. The "art" that you have is hideous.
- Leave it relatively as-is.
- Not necessary, not environmentally friendly, not inviting, not safe.
- Get rid of all the bright lights for a start, and the metal bars, and the cement. It is too artificial. We are a bedroom community which you keep forgetting.
- Make a combination of uses. Wayfinding and seating should be included but perhaps expanded seating including tables/shaded areas given the lack of adequate town center gathering places.
- I would leave it natural as is
- Please, just think natural. This looks like they are going to pave over the parks, we don't want that.
 Where are you going to get the money from for these projects?
- Redirect high-speed bikers to North Mercer Way.
- Include picnic space, add trees. A play structure invites families.

Demographics

22. What neighborhood do you live in?

#	%
8	9%
7	7.3%
2	2.1%
19	19.8%
1	1.0%
1	1.0%
3	3.1%
2	2.1%
4	4.2%
7	7.3%
14	14.6%
8	8.3%
3	3.1%
6	6.3%
6	6.3%
91	
9	
	8 7 2 19 1 1 3 2 4 7 14 8 3 6 6

Roughly 20% of respondents are from the First Hill neighborhood, with about 15% from the North End.

23. What age group are you in?

	#	%
<18	0	0.0%
18-24	2	2.1%
25-34	6	6.3%
35-44	15	15.6%
45-54	21	21.9%
55-64	22	22.9%
65+	30	31.3%
		<u> </u>

TOTAL: 96 4 Skipped:

- Over half of the respondents are over the age of 55, and nearly 75% are 45 years old or older.
- Very few younger residents responded to the survey.

Aubrey Davis Park Master Plan

Open House #2 | MEETING NOTES

February 28, 2019

Plan Area

Notes

Corridor Trail Improvements (Sheet 1)

Overall (9 orange dots)

- Need more options for local residents. No more parking. What about options for kids 8-22?
- Don't widen the park trails
- Focus on resident needs first
- This is too wide for pedestrian crossing
- Raise up crosswalk to enhance visibility of pedestrians and bikes to cars, slow cars down
- More parking would be good with access to picnicking
- Too many bike/ped accidents here (2 crossings at 72nd Ave SE). Youth do not expect bike when heading to bathroom – and vice versa
- Try to get WSDOT to replant, water and care for trees
- Where is the bike path to the town center?
- Sculpture park between 77th and 78th. Remove ivy from trees. Replant trees that have died. Prevent freeway pollution.
- Please take the bikes off this path altogether (around Mercer Way, SE 24th ST and 81st Ave SE) and have them take the bikes along 84th Ave and use the bike paths
- On-street bikes How does city pay for bike lanes?
- On-street improvements won't push bike users onto the street particularly commuters – will use the most direct route.

Park on the lid trail section (6 green dots, 7 orange dots)

Put speedbumps on trails to slow down the bikes

East corridor trail section (3 green dots, 8 orange dots)

- Put speedbumps on trails to slow down the bikes
- I understand wanting trails narrow but safety matters. 2' is not wide enough to provide safety for a parent with a child



1

Traffic Calming examples (Left to right: A - 3 orange dots; B - 4 green dots, 2 orange dots; C - 2 green dots, 1 orange dot; D - 2 green dots, 1 orange dot; E - 2 green dots, 3 orange dots)

- I like this colorful "calming"
- Yes bike lanes on the road

Corridor Trail Improvements (Sheet 2)

Overall ()

- Need lights in winter pedestrians worried about being hit by bikes in the winter
- No ped route here. Keep natural (2 green dots)
- May want to limit seating for maintenance. Focus at slopes (top of hills)
- Please add a crosswalk across SE 36th Street so that pedestrians can easily cross the trail
- Please create a trail through this city owned property to connect the Mercerwood Neighborhood to the park/trail ////

PROCESS TO DATE

Under "Sports and Boating"

No more parking is needed; all spaces are only taken for times like Blue Angels

KEYMAP

- Crosswalk flashers when people are using at the west end near I-90 entrance
- Permanent restroom at west end would be great
- Remove the painted mural at the I-90 exit at West Mercer, Awful
- I love the new mural! Restful after coming from the city
- Off-leash in lid park is great keep it that way! Fence off off-leash to keep separate from trail
- Avoid herbicides, compost trimmings, light pathways, use solar panels, and include multi-lingual signage
- Add walking trail to "wooded" section (not a bike path a "rustic walking path")
- Walking along natural paths
- Keep I-90 bike trail open for bike commuters
- Keep plant height less than 5'
- Be sustainable
- Updates on process on website, etc. as a YouTube video
- Signs in parks/landscape in multiple languages
- Do a story map for Aubrey Davis Park (like they did for sculpture gallery)
- Survey too many questions

ACTIVITIES

Gathering (1 dot)

(One dot on mound photo)



Family Activities (2 dots)

- (One dot on artful sandbox photo)
- (One dot on playground photo)

Courts (1 dot)

- (One dot on court photo that says "Tennis Courts")
- Tennis courts have many cracks that <u>need</u> repair
- Tennis court nets are broken
- Court is cracked fix cracks

Other/What else?

- Off-leash dogs need to be in fenced area please
- I like things just as they are no wider paths

PROGRAMMING Segment 1

Passive recreation such as fishing at the water access point

PROGRAMMING Segment 2

Area C

- (Sports dot on field)
- (Gathering area dot on field)
- (Family activities dot on field)
- Trees way overgrown. Can't see beautiful views that the island is so lucky to have
- Trees are overgrown onto trail on southeast side of park (x2)
- I lead group bicycle rides and I'd love to start from the Segment 2 parking lot but the time limit is 2 hours; typical bike ride is 4 hours

Trail

- Trail 6' wide only through park
- No change in width of path wider and faster bikes are more dangerous to other users
- Bikers zoom so fast they almost hit pedestrians, especially the elderly. Need separate bike lanes
- Trail 10' wide
- Need fence between dog areas and trail; poop bag dispenser and garbage can and signage at voice control

Area B

(Sports dot in Area B)



- (Gathering dot south of playground in Area B)
- Keep Area B as a family/open area

Tennis Court Area

- (Sports dot in tennis court area)
- (Family activities dot in tennis court area) (x2)
- Area by the tennis courts has one of the best views in the park how can we make this available to more people
- Need sign-up sheet for courts too many people waiting/fighting for court time

Other

- Survey didn't consider "no change" option as if nothing is there now
- After activities on fields immediate maintenance repairs to divets/torn up areas, etc.
- No field lights and no astroturf please, thanks
- All lighting should point down and not shine into neighborhoods or the eyes of migrating birds
- Stacks could be amazing pieces of artwork
- Basketball court area could be a stunning piece of art
- Keep park as is and no reason for any change and can't afford it
- In WSDOT maintenance area: more sport courts in addition tennis, pickleball, table tennis, etc.

PROGRAMMING Segment 3

Other

- Ivy is killing the trees; please remove it
- No more rubber matting and no more plastic [in playground]; it should be more natural
- Major trail to town center going east on south side of Area A
- Transient drug use in forested area on the west side of I-90 and N Mercer Way intersection
- First hill does not have sidewalks for the walkers; provide walkers with a trail loop around the perimeter of the Aubrey Davis lid park
- Bikes should use street not park park is for kids and residents
- Bikes belong on streets NOT in park
- Cars come too fast going north/south on 72nd
- Need crosswalk connecting top of ramp across 72nd
- Vehicular conflict zone at 72nd and 24th possible to route cars onto 71st; low visibility due to grades; pedestrian crosswalk not visible at top of hill



Ramp to 72nd Ave SE

- Opportunity for artwork along ramp wall
- Ramp is first opportunity for parks to get off street keep it

Restroom Conflict Zone

- (Gathering area dot on field)
- Loop around field used as trike trail conflict with faster bikes around restroom
- Conflicts with bicyclists need to watch out for dogs here. Blind spot they are going too fast
- Re-route bikes behind restroom

PROGRAMMING Segment 4

Opportunity Area F

- (Gathering area dot here)
- Less grass; sustainable groundcover and more edible plants

76th Ave Overpass

- Irrigation leaking/problems in 76th Ave overpass
- Realign trail here for safety

Other

- (Gathering area dot at cul-de-sac on Sunset Highway)
- Foot, bike trail to 77th Ave SE (From bike path along N Mercer Connector)
- Madrona (cropped) creating sight distance issue at intersection of N Mercer Way and 76th
- Boundary check just north of this tree
- Trees that have been cut because of disease do not have to be replaced. Use money for more trees needing replacement elsewhere
- Maintain trees all cedars dying along corridor
- Drug use and dumping at NE corner of 77th Ave SE and N Mercer Way
- Terrace trail along contour and open understory (reduce homeless)

PROGRAMMING Segment 5

Other

- Love to see more public art
- Bikes in bike only lane
- Keep bikes on road (for bikes going east on SE 24th street)
- Yes, bikes on road

Sound Transit Parking Area

Need place for car share and drivers to drop-off/pick up riders



- Different colors between peds and cyclists would be better can't see symbols from a far distance
- Hate green, walkers go on full width
- Need a bus rider drop-off/pick up area
- Bicycle crossing in blind spot of left turn vehicle hazard
- Please add yield sign for cyclists travelling east on N Mercer Way to yield to cars turning left (North) at 81st SE

New Sound Transit Station

- West end: Too much transparency and doesn't meet original MOA & intent
- East end: Keep lots of green and add more trees at entry
- East end: Minimal change keep just as green and replace landscape

Sculpture Garden

- Mitigate the freeway noise and sight of new 77th Ave light rail station by re-planting evergreen trees in the open space where trees have died behind the bench
- Incorporate seating artistically along path
- I love artwork in the community

PROGRAMMING Segment 6

Opportunity Area G

- Better walking space between SE 27th Street and entrance to Opportunity Area G
- Entrance to Luther Burbank Park from city
- Entrance to Luther Burbank Park from town center
- (Gathering area dot in NE corner)
- Luther Burbank outreach center

Opportunity Area H

- "The Lookout" overhang area to the north
- (Gathering area dot in north section)
- Name and sign as "Luther Lid"
- Keep open/natural area

Other

- Keep the bikes out of the park
- No bikes in park
- Keep bikes on the I-90 bike trail
- No improvements and activities wanted in this part of the park



PROGRAMMING

Segment 7

Other

- Connect Shorewood and Upper Luther Burbank Park via trail on south side of I-90
- We like the park as it is! No changes! Use \$ for maintenance not new construction
- Complete east portion of Upper Luther trail up into Shorewood now only ending in the ravine
- Existing trails to ravine in cul-de-sac in Shorewood neighborhood
- No improvements or activities wanted in this part of the park
- Put some water in the planters along the Shorewood drive overpass

Bikes

- Bikes here along N Mercer Way
- Put bikes on road (widen) and 6' trail only
- The city spent a lot of money making roads safe for bikers; keep them on roads

PROGRAMMING Segment 8

Boat launch

- Parcel by the boat launch should be acquired
- Restroom in area just to the right of the boat launch

Opportunity Area I

- (Gathering area dot here)
- (Family activities dot here)
- There are no public playgrounds in this quadrant of the island would be great to see a small playground for kids (x2)
- Access area for gatherings, bike rides/events (gather and park here)

Opportunity Area J

- (Family activities dot here) (x2)
- Protect bike/pedestrian access to park along E Mercer Way

Other

- (Family Activities dot in forested area behind Bright Horizons)
- Connector Trail to access park from Mercer Wood neighborhoods
- Pedestrian scale lighting to improve commute and improve safety
- Fix root bumps & cracks in asphalt of bike trail

TRAILS Lidded Park

- Add restroom on West side
- Trees along west side of I-90 trail need to be cut are way overgrown



- Bikers speed down this hill [west side of I-90 trail]
- Loop walking trail along north side of lidded park
- Make it lighted (x2)
- Bikers speed on trail down the hill east of W Mercer Way not safe for walkers
- Entrance to park needs barricade between 66th Ave parking lot and trail
- This sidewalk is bad easy to fall down
- Bikes speed around corner approaching 72nd overpass
- Improve this area only at trail and overpass intersection
- Tennis courts: fix cracks, sign-up sheet (always people)
- Fix courts
- Sidewalk access to park on the north side of park at 72nd
- No sidewalks in neighborhoods south of park need a place to walk!
- Love having sculpture in this park
- Bikes & off-leash dogs conflicts
- Fencing or designated off-leash area
- Keep trail width as-is (x3)
- Safer roads for hwy bike users trail for everyone else on other side

TRAILS Town Center

- Move cyclists to road northbound (right lane shared with bus)
- How will bikes get from bike trail to bike parking on 77th at light rail? Consider ped/bike/bridge to facilitate safe crossing
- Needs trees at sculpture garden
- Accommodate bikes through I/S of 81st and the PiR. Explore bike signals. High conflict areas that need fix on N Mercer Way
- Right hook issues at park & ride entry; signs, bike signal
- Need WF signs; bikes at park and ride
- Very tight spot at Island Crest Way apartments not much room
- Sign alternate routes for bikes to avoid pinch point
- Tully's site How will we get # cars in and out of here?
- Intersection with all extra cars at Sunset Hwy and 77th
- Lots of congestion on city streets on SE 27th

TRAILS East Segment

- The wider you make it the more it'll attract users.
- Concerns with congestion at intersection from current land uses
- Cross Section D No shoulder, but separate paved and gravel path where possible
- Safety warning (balls)
- Using road more because of bumps (roots) in trail
- Accesses to trail are dangerous
- Move high-speed cyclists to North Mercer Way



Faster routes to trail are dangerous

TRAIL EXPERIENCE

- Trail signage where am I supposed to be? Bike signal at Park & Ride
- Wayfinding
- Map of the park mileage marker
- Save the trees mature ones
- Save the trees
- Preserve the natural feel of trail
- City to provide specific location of conflicts and accident data
- Need to get independent counts for bicyclists on existing trail

Trail Design

- 14' trail probably a good idea more leisurely, comfortable, safer.
- Keep to the 10' provide a second separated pedestrian trail
- Narrow trails promote slower speeds & safety!
- Delineated trail; separate trail for cyclists and peds
- Please do not widen trail!
- On 14' bike path, be sure to have a center stripe
- Please don't allow paths to be widened
- Very opposed to widening any portions to 14' (x7)
- Separate bike lanes! Cyclists move way too fast. All weave through pedestrians (esp. elderly). Very unsafe.
- Bikes belong on the roads not on park trails- dangerous for everyone else!
- Lighting on trails
- Separate bikes & peds, more "no dog" signs, voice control is a problem.
- Keep to the 10'; provide a second separated ped trail
- 2 paved trails to separate wheels from peds (See Myrtle Edwards Park) by C. Ridolfi
- Separate paved & gravel trails where possible; through cyclists should be on the road
- Dogs on-leash
- Only widen portions to address conflicts

Trail Location

- Trail to Upper Luther Burbank needed
- Keep the bikes out of the park
- Bikes use streets not park paths
- The paved I-90 bike trail is important for bike traffic and off-island including bike commuters and recreational riders.



Trail Users

- Safety for pedestrians getting to & on the trail
- No electric bikes on pathways
- Widen trail, slow down cyclists!
- The 1% experienced/confident bikers do not share the trail. Too fast for conditions!

TRAIL EXPERIENCE

Wheels

- 3 dots faster through cyclist
- 5 dots fitness cyclist/group riders
- 0 dots e-bike cyclist
- 6 dots casual through cyclist
- 4 dots casual cyclist
- 2 dots first/last milers
- 3 dots family cyclist
- 1 dot alternative wheels
- 0 dots assisted mobility

Feet (4 dots in general)

- 8 dots jogger/runner
- 4 dots fitness pedestrian
- 9 dots casual pedestrian
- 1 dot groups walking
- 2 dots walking with strollers
- 3 dots elderly and senior walkers
- 1 dot visually impaired pedestrians

Other:

- Please consider bicycle commuters (should be added as a category)
- This isn't Mercer Island
- How about the casual pedestrian?
- Scooter share lime scooters
- Note no bikes belong on the roads!
- Elderly this is a good one; putting bicyclists on the same path as the elderly; on your left
- Who is supposed to be on the left (x2)



Mercer Island Aubrey Davis Park

DRAFT October 4, 2019 | Survey #3 - Analysis

Survey Overview

The third Mercer Island Aubrey Davis Park Survey was designed to complement the third open house on September 23rd, 2019. The survey asked for targeted feedback on three design and implementation options for the park. It was passed out on comment cards at the in-person open house, and presented as an online survey. The survey was open from September 23rdto 30th, 2019. It was not a statistically valid survey.

The survey used the ESRI StoryMap platform which presents a graphic narrative with a link to survey questions at the end. The narrative contained four major sections:

- Vegetation Management
- Trail Improvements
- Amenity Improvements
- Arts and Placemaking

After learning about these parts of the Aubrey Davis Park Master Plan, open house attendees and online survey respondents were presented with three proposed actions and asked three questions to give targeted feedback on those actions. The questions were multiple choice or multiple answer to simplify and focus feedback. The three options focused on the following subject areas:

- The Ballfield Conflict Zone
- Soft-Surface Trail Alignment
- Water Conservation

All exhibits below present the combined results of the comment cards filled out at the in-person open house on September 23rd, as well as all online survey responses. There were 33 unique respondents for the online survey, and 41 comment cards received at the in-person open house. Some questions were skipped by respondents, and some questions were multiple answer, allowing respondents to choose more than one response.



1

BALLFIELD CONFLICT ZONE

The area immediately adjacent to Feroglia Fields in the Central Lid Park is one of the most congested areas of Aubrey Davis Park. Two design solutions are proposed to improve safety long term.

What is your preferred approach? (pick one)

1. Option 1: Multi-Modal Plaza



2. Option 2: Trail Behind Restroom



3. Option 3: Neither

Combined Results from Open House and Online Survey:

	#	%
Option 1: Multi- Modal Plaza	14	21%
Option 2: Trail Behind Restroom	41	61%
Option 3: Neither	12	18%
TOTAL	67	

- Over 60% of respondents preferred
 Option 2: Trail Behind Restroom
- 21% chose the Multi-Modal Plaza option, and 18% preferred neither option.

SOFT-SURFACE TRAIL ALIGNMENT

Two soft-surface pedestrian trails are proposed to improve access and provide separation between pedestrians and cyclists.

Which proposed pedestrian paths do you like? (pick all that apply)

1. Option 1: Pedestrian path to the tennis courts



2. Option 2: Pedestrian path along trail



3. Option 3: Neither

Combined Results from Open House and Online Survey:

	#	%
Option 1: Pedestrian Path toTennis Courts	29	35%
Option 2: Pedestrian Path Along Trail	39	46%
Option 3: Neither	16	19%
TOTAL	9.4	

TOTAL: 84

- Nearly half (46%) of respondents chose Option 2: Pedestrian Path Along Trail. However, there was fairly strong support for Option 1: Pedestrian Path to the Tennis Courts, with 35% of respondents choosing that option.
- 19% responded that they did not prefer either option.
- This question was multiple answer question, allowing respondents to pick more than one answer.

WATER CONSERVATION

Water use currently accounts for almost one third of the park's total operating expenditures. Below are three alternatives to consider for reducing annual water usage and cost in selected areas.

What is your preferred water conservation approach? (pick one)

- Option 1: Brown out open lawn areas (nonathletic) in summer
 - Low cost, low water usage
 - Low maintenance
 - Low habitat value



- 2. Option 2: Install lower maintenance meadows
 - Medium cost, some initial water usage
 - Moderate maintenance
 - High habitat value



Combined Results from Open House and Online Survey:

	#	%
Option 1: Brown out open lawn areas in Summer	22	29%
Option 2: Install lower maintenance meadows	36	47%
Option 3: Keep watering existing lawn areas	19	25%
TOTAL	77	

- Nearly half (47%) of respondents preferred
 Option 2: Install lower maintenance
 meadows.
- 29% of respondents preferred Option 1: Brown out open lawn areas (non-athletic) in summer, while one quarter (25%) preferred the current practice of watering existing lawn areas.

- 3. Option 3: Keep watering existing lawn areas (current practice)
 - High cost, high water usage
 - Higher maintenance, higher performance
 - Low habitat value



Aubrey Davis Park Master Plan

Open House #3 | MEETING NOTES

September 23, 2019

Each participant at the Open House received a survey card and three sticky dots when they signed in. They were encouraged to put the dots on their top three favorite projects. They were also encouraged to write any comments they had on sticky notes and place them on the 11 boards that encircled the room.

 Pop-Up Survey 6 dots indicate the top activities include walking or biking on the trail and enjoying the landscape and scenery 2 dots indicate the guiding principles for the master planning process are to reduce conflicts between trail users and other pedestrians and to improve existing amenities Open House #1 Survey 12 dots on retaining the natural park character 3 dots on allowing for a variety of trail experiences 				
Planting Character – Northwest Feel 2 dots on Northwest feel (ferns) "No ivy, plus you can see, there is a lot of weeding involved. You don't have the money! And no more ivy" "Like northwest feel, but low on water usage. Like browning out open lawns (nonathletic areas)" Planting Character - Ornamental 5 dots on ornamental feel (2 on purple flowers, 3 on groomed lawn/garden) On ornamental: "this is just too much foo foo, less is better." Planting Character - Sensory 3 dots on sensory (wind-chime picture) "Who has the time to maintain these gardens? Give details." Water Conservation Options Option 1: Brown out open lawn areas in summer One dot				
יין אין אין אין אין אין אין אין אין אין				



1

Option 2: Lower maintenance meadows

- 4 dots
- "I have no problem with plain old grass."

Trail Improvements

Ballfield Conflict Zone

Option 1: Multi-Modal Plaza

- 3 dots on traffic calming measures
- 3 dots on ghost sketch
- "Every time you want to widen the path and add gravel, trees need to be removed. Please leave natural."
- "Bad as walkers walk across trail, great danger to all users"
- "Like traffic calming element"

Option 2: Trail Behind Restroom

- 12 dots on Option 2
- Drawing: signage indicating bus vs walk paths
- "Separate pedestrian trail is great! Soft shoulder is important for runners knees, not just peds."
- "Traffic circle is great! But here (arrow pointing at path behind bathroom) bikes will take the shortest path rendering the bike detour useless. Slow their speeds down. Widen the trail to 14' standard though.

Soft Surface Trails

- 3 dots total: 2 on connection to tennis courts, 1 on pedestrian path along trail
- "Make new pedestrian path paved!"
- "No disabled person has complained about the paths."
- "Neither. Don't like either. This has been talked about a lot. It is like they are not listening to us."

General Comments

- "Please put your efforts into removing all the ivy first. Then come in with making the area look nice."
- "Not removing the ivy. A large section fell down, that could have killed someone!"
- "Remember you have no money! You need to look at the maintenance cost instead of coming up with projects"
- "Regional best practices and soon-to-be adopted national trail standards underscore that 14' trails give all users room to safely navigate. That's 14 paved feet, plus soft shoulders!"
- "Please just leave as is, just remove the ivy please. Adding plants just leads to more



work for staff. They have enough work to do as is."

Preferred Trail Improvements: West Half

(A) W Mercer Way Crossing

- One dot (existing crossing improvements)
- Pointing at intersection near ramp and existing parking "needs pedestrian safety" and "Encourage alternate routes with wayfinding."
- "High visibility bollards needed throughout the city"

(B) ADA Access to Playground and Basketball Courts

- One dot
- "All islanders pay for the park. All islanders should have access." (one dot)
- "Too expensive"

(C) ADA Access to tennis Courts and Proposed Off-Leash Area

- One dot
- "Unnecessary. Use trail to east."

Optional – Soft Surface Trail Connection

- One dot
- "Separating bikes from walkers is a great idea" (one dot)

(E) Restroom Conflict Zone

- One dot
- "Should relocate trail behind restroom Separation is a great tool to mitigate and prevent user conflicts."
- "Make sure Wash DOT can provide transit for bikes and peds re-order priorities. Ped –
 Bike Car."
- "Relocate bike trail behind and west of bathrooms, limit bike-walker interaction. That section is 'fast' downhill for bikes move them off current trail."

(H) Town Center

- "Ped safety at all intersections."
- "Make sure new round-about for sound transit is safe and user friendly for cyclists."
 (one dot)
- "NO ROUNDABOUT, buses will be blocking the crosswalk going W to East and blocking the roundabout going East to West"
- At 24th and 81st intersection "Prefer stop for vehicles. 4-way stop" and "if trail, needs a lot of work for ped safety."
- At N Mercer Way and parking lot intersection "Pedestrian safety here."
- "Cyclist concern: corner of 81st and north Mercer Way, crosswalk should be painted green so cars know cyclists cross there"
- At 81st and N Mercer Way "there does not need to be any traffic calming. The bike trail should go behind to 24th St. The sidewalk cannot be widened."
- "Cannot widen here. T-Mobile have all their equipment in the side panel."



 "Need to widen Island Crest Way between N Mercer Way and 28th St. How about a Lid?"

(F) Stair Connection & ADA Path from Luther Lid to N Mercer Way (G) Stair Connection & Path from Upper Luther Lid to 84th Ave SE

- "F&G are needed together to finally reconnect Luther Burbank's split halves."
- "Important to have safety features that SLOW bikes down on shared use trails" (one dot)
- "Add connection between MICA and crossing Island Crest to Luther Burbank Lid."
- "Need this trail from Luther Lid to Luther Burbank Park. High Priority!" (one dot)
- "Island Crest Way and North Mercer Way intersection is very dangerous. Need stop sign vs yield sign." (one dot)

Preferred Trail Improvements: East Half

(G) Stair Connection & Path from Upper Luther Lid to 84th Ave SE

- 6 dots
- "Very excited about the stairs from 84th to Upper Luther Lid."

(K) Upper Luther Ravine Trail

- 5 dots
- "Love the Upper Luther trail allows a trail from town center to City Hall"
- "The look of grass on either side of the trail is nice. And please think of the trees before you look at each project."
- "Please remove the gravel. It is a mess of adding to the danger. Plus it causes a lot of work for staff to maintain."
- "K would connect the existing trail from 36th to Shorewood to 84th."

Genera

- "Where the trail crossed Shorewood Dr. east bound the sight line for cyclists is poor and cars are descending Shorewood Drive. Not good."
- "Existing Ped trail show potential for connectivity"
- "East segment Pedestrians and slow cyclists on path. Faster bikes on NMW. Please encourage this."
- "G. I like the connection from 84th to the lid. K. Also the connection to Shorewood"
- "Please build the trail to national standards! Not thinner"
- "East end of trail is too narrow. Electric bikes popularity will overwhelm this sections capacity in a few years. It's tight now with bikes in opposite directions."
- One dot on wayfinding, ADA access, and/or traffic calming for 100th Avenue intersection



Preferred Trail Improvements: General

General

- "Vegetation on water side of wall off W Mercer Way has never been maintained"
- "Force cyclists to use 24th to 81st to avoid high speed conflicts in front of park and ride
- "As cyclist I ride on N Mercer Way."
- One dot for traffic calming measures
- One dot for bollards
- "No new bollards."
- "Alternatives help so ex. width OK."
- "To allow future use, trail width should right size trail width 14' national best practice."
 (One dot)
- "Yup! Heavy congestion and tight path here! Please adhere to the 14' Standard!"
- Along I-90 "More width here GOOD cyclists fast on E end so not comfortable as pedestrian"
- "Ideally, make space for pedestrians! Leave space for trail expansion one day! Don't plant trees too close to trail, and leave right of way."
- "I support the widest trails possible and consistent with best design standards for multimode use." (3 dots)
- "Consider separate trails for wheels and peds (like and Myrtle Edwards Park) 2 surfaces, separated."
- "If bike trail doesn't work for faster commuters and slower recreational users, fewer people will use it and multi-modal option for reducing carbon won't work."

Trail Through East Half Section

- "Use colored stripes to separate wheels from ped areas (fast vs slow) trail"
- "Want 14" with 2" hard pack buffer. No loose gravel dangerous."
- "Adopt new ASHTO 14 ft wide trail wider better for all transportation modes" (4 dots)
- "Separate bikes and pedestrian (unpredictable, do not respond to bells)"
- "This is a heavily used trail! 14" paved trail is safer now and into the future. Let's plan now for growth so that in 2023 when light rail opens we're not hurting ""

Preferred Park Improvements: West Half

General

- At western end of Lid Park "Need restroom in this area" and "Put restroom across the street by parking lot"
- (B) New Restroom Building
- 4 dots
- (E) Dog Off-Leash Area
- One dot
- "Dog parks also kills grass."



- "Dog owners are very good at self-management of their dogs in the park wonderful to have open access to the park makes it so inviting."
- "Don't fence this in." (one dot)
- "Dogs off leash can be scary if in park areas and mobility impaired for others."
- "Bad area for a dog park."
- "It will be disused if you fence off. It would change the feel."
- "How do you enforce off-leash vs on leash areas?"

(F) ADA Seating and Access

 2 dots for ADA seating and access to playground – one dot at each proposed location

(H) Future Commuter Parking

- One dot
- "No parking here!"
- "This is not even a part of the Aubrey Davis Trail."
- "Bad idea to pave this."
- "I agree, very bad idea to pave this."
- "Please clean up the contamination and leave the grass. Why did you put this in here?"

Preferred Park Improvements: East Half

General

- On shoreline restoration "Please don't start interfering. The next minute, you will want to develop it. Thanks." (one dot)
- "Is it possible to create a pedestrian path on the south-side of I-90 from NMW to the TC?"
- "Please consider adding a crosswalk (ideally with flashing lights" to help pedestrians cross SE 36th at N. Mercer Way."

(K) Improved Shoreline Access

One dot

Place-making Opportunities

General

- One dot on the draft vision
- One dot on cultivate an art-inspired environment of the core tenets.
- In town center area "Make a notable gateway space with iconic artwork!"
- "Art for pedestrian safety"
- In town center "Would like this section under a lid"
- "Make art experiences congruent to specific differences in location of park"
- Interactive art installations 6 dots



- Community connection through art inspired spaces 3 dots
- Engage with the outdoors 2 dots
- Explore and discover 2 dots
- Different experiences and different seasons 2 dots
- Create ambience an accessibility 1 dot

Vegetation Management

- Intensive soil amendment and replanting 1 (one) dot
- Infill planting areas 3 dots

General

- "Meadows on the lid" towards Luther Burbank Park
- "If it looks like the meadow along 86th Ave. in Luther Burbank then no meadow. Think of the maintenance."
- "Not infill at IC Way"
- "Keep green" (agree) at IC Way
- "Like blue areas to also block views to freeway"
- "Need to reduce bunny habitat"
- "Like benches and seating along trail"
- "Like all the conservation measures"
- "Trim and lower trees to improve better views west toward Olympic Mountains and East to Cascade snow-capped mountains"
- "Like having hillside green to sit on" (agree) on west side of West Mercer Way
- "Green at picnic areas" (agree) on east side of West Mercer Way
- "Green-space important at this intersection" near town-center
- "Keep green" (agree) at town-center intersection
- One dot on lawn at East Mercer St and I-90
- "Ok with alternative here" at East Mercer St and I-90

Comment Cards

Responses Received: 41

Question 1: Ballfield Conflict Zone preferred approach

- Option 1 (Multimodal Plaza): 6 votes
- Option 2 (Trail behind restroom): 26 votes
- Neither: 5 votes

Question 2: Soft Surface Trail Alignment

- Option 1 (Pedestrian path to tennis courts): 17 votes
- Option 2 (Pedestrian Path along trail): 25 votes
- Neither: 6 votes



Question 3: Water Conservation preferred approach

- Option 1 (Brown out open areas): 13 votes
- Option 2 (Lower Maintenance Meadows): 21 votes
- Option 3 (Keep existing lawn): 10

Additional Comments:

- Multi-modal plaza "with bike-calming"
- "Separate areas to help with congestion," and "safer to separate users. Walk vs. ride." for trail behind restroom
- "ADA soft surface" for path to tennis courts
- "Switchbacks encourage shortcuts" re: pedestrian path to tennis courts
- Meadow "but not near Island Crest Way"
- Meadow is "attractive with native vegetation and no on-going water needed"
- "Mix [of meadow and lawn] keep areas green"
- Lawn "at Island Crest Way"



SEPA ENVIRONMENTAL CHECKLIST

Purpose of checklist:

Governmental agencies use this checklist to help determine whether the environmental impacts of your proposal are significant. This information is also helpful to determine if available avoidance, minimization or compensatory mitigation measures will address the probable significant impacts or if an environmental impact statement will be prepared to further analyze the proposal.

Instructions for applicants:

This environmental checklist asks you to describe some basic information about your proposal. Please answer each question accurately and carefully, to the best of your knowledge. You may need to consult with an agency specialist or private consultant for some questions. You may use "not applicable" or "does not apply" only when you can explain why it does not apply and not when the answer is unknown. You may also attach or incorporate by reference additional studies reports. Complete and accurate answers to these questions often avoid delays with the SEPA process as well as later in the decision-making process.

The checklist questions apply to <u>all parts of your proposal</u>, even if you plan to do them over a period of time or on different parcels of land. Attach any additional information that will help describe your proposal or its environmental effects. The agency to which you submit this checklist may ask you to explain your answers or provide additional information reasonably related to determining if there may be significant adverse impact.

Instructions for Lead Agencies:

Please adjust the format of this template as needed. Additional information may be necessary to evaluate the existing environment, all interrelated aspects of the proposal and an analysis of adverse impacts. The checklist is considered the first but not necessarily the only source of information needed to make an adequate threshold determination. Once a threshold determination is made, the lead agency is responsible for the completeness and accuracy of the checklist and other supporting documents.

Use of checklist for nonproject proposals:

For nonproject proposals (such as ordinances, regulations, plans and programs), complete the applicable parts of sections A and B plus the <u>SUPPLEMENTAL SHEET FOR NONPROJECT ACTIONS (part D)</u>. Please completely answer all questions that apply and note that the words "project," "applicant," and "property or site" should be read as "proposal," "proponent," and "affected geographic area," respectively. The lead agency may exclude (for non-projects) questions in Part B - Environmental Elements –that do not contribute meaningfully to the analysis of the proposal.

A. Background

1. Name of proposed project, if applicable:

Preferred Aubrey Davis Park Master Plan Draft

2. Name of applicant:

City of Mercer Island Parks and Recreation Department

3. Address and phone number of applicant and contact person:

4. Date checklist prepared:

August 2019

5. Agency requesting checklist:

City of Mercer Island Community Planning and Development

6. Proposed timing or schedule (including phasing, if applicable):

This master plan considers a twenty year planning timeframe: 2020-2040

7. Do you have any plans for future additions, expansion, or further activity related to or connected with this proposal? If yes, explain.

No. There is no plan update anticipated in this planning timeframe.

8. List any environmental information you know about that has been prepared, or will be prepared, directly related to this proposal.

None. Projects listed in this plan maybe subject to additional SEPA and/or other environmental review during design development.

- 9. Do you know whether applications are pending for governmental approvals of other proposals directly affecting the property covered by your proposal? If yes, explain. King County Wastewater Treatment Division is currently designing the North Mercer Entatai Interceptor project that occupies part of the same site. There may be pending governmental approvals for that project.
- 10. List any government approvals or permits that will be needed for your proposal, if known. The City of Mercer Island and Washington State Department of Transportation are expected to take action to adopt the proposed plan.
- 11. Give brief, complete description of your proposal, including the proposed uses and the size of the project and site. There are several questions later in this checklist that ask you to describe certain aspects of your proposal. You do not need to repeat those answers on this page. (Lead agencies may modify this form to include additional specific information on project description.)

The Aubrey Davis Park Master Plan guides the operations, capital renovation and future development of the 91.8 acre park based on anticipated community and regional needs. Proposed future projects included in the plan are summarized as follows (refer to plan sheets that accompany this checklist):

- Soil amendment, landscape renovation, and operational changes to landscape management;
- New trail construction and improvements to existing trails, including accessibility improvements;
- Trail crossing improvements at street locations;
- Construction of a new restroom, dog off-leash area, ADA parking stalls, shoreline access This checklist evaluates the expected cumulative impact of these proposed projects. These changes are relatively minor improvements to the park. The character and functions of the park remain similar to current conditions. It is uncertain at this time whether any or all of these projects will be implemented and in what timeframe.
- 12. Location of the proposal. Give sufficient information for a person to understand the precise location of your proposed project, including a street address, if any, and section, township, and range, if known. If a proposal would occur over a range of area, provide the range or boundaries of the site(s). Provide a legal description, site plan, vicinity map, and topographic map, if reasonably available. While you should submit any plans required by the agency, you

are not required to duplicate maps or detailed plans submitted with any permit applications related to this checklist.

Aubrey Davis Park extends from the Homer Hadley Floating Bridge and the shoreline of Lake Washington on the west side of Mercer Island to the East Channel Bridge and the shoreline of Lake Washington on the east side of Mercer Island. It is an irregular linear shape that straddles Interstate 90 and is roughly bounded by SE 20th Street at its northermost extent and SE 38th Street at its southernmost extent. See site map attached to this checklist.

B. ENVIRONMENTAL ELEMENTS

1.	Earth
а. (General description of the site:
(circ	cle one): Flat, rolling, hilly, steep slopes, mountainous, other

- b. What is the steepest slope on the site (approximate percent slope)? The steepest slope is 60 percent.
- c. What general types of soils are found on the site (for example, clay, sand, gravel, peat, muck)? If you know the classification of agricultural soils, specify them and note any agricultural land of long-term commercial significance and whether the proposal results in removing any of these soils.

The soils of the site are mostly imported, manufactured sand-based soils that contain some organic content. Areas of larger cut slopes are exposed compacted subgrade typically of lacustrine origin. They exhibit poor soil development.

d. Are there surface indications or history of unstable soils in the immediate vicinity? If so, describe.

WSDOT reports that the slopes along the south boundary of the park east of 72nd Ave SE exhibited some symptoms of instability during the construction of the highway in the late 1980's. These slopes were left undeveloped and remain in WSDOT ownership.

- e. Describe the purpose, type, total area, and approximate quantities and total affected area of any filling, excavation, and grading proposed. Indicate source of fill.
- All filling, excavation and grading is related to improvements to trails and ADA connections, addition of restroom building and associated utility work, drainage improvements at sport filed and landscape improvements. The exact extent is to be determined with future projects, approximate affected areas are 34,617 SF for new development and 570,420 SF for soil renovation for a total disturbance area of 605,037 SF or 13.9 acres. New development areas are primarily trails. Total excavation would be approximately 480 CY and fill import would be 575 CY. Import materials would be primarily crushed rock, asphalt and concrete with small amounts of topoil. In soil renovation areas, no excavation export would occur and fill import would be limited to organic soil amendments totaling approximately 12,000 CY. This assumes all projects are implemented. More accurate excavation, fill and grading qualtities will be developed for specific projects as require by local codes and/or WSDOT regulations.
- f. Could erosion occur as a result of clearing, construction, or use? If so, generally describe. The plan anticipates intensively amending large areas of soil and replanting them to improve landscape performance. On sloping sites, this activity will require use of temporary erosion and sedimentation control measures (TESC). Other construction activities for trails, new restroom and shoreline improvements will require the same. Specific TESC will be identified as part of the design of specific projects. No erosion is anticipated from any finished project.
- g. About what percent of the site will be covered with impervious surfaces after project construction (for example, asphalt or buildings)?

Current percentage impervious surface is 18.9%. Projected percentage impervious surface is 19.7%, an increase of 0.8%.

h. Proposed measures to reduce or control erosion, or other impacts to the earth, if any: On WSDOT property, standard WSDOT TESC measures will be proposed as part of project design and approved by WSDOT prior to construction. On City property, a TESC plan will be developed as part of project design and approved by Mercer Island Community Planning and Development prior to construction.

2. Air

a. What types of emissions to the air would result from the proposal during construction, operation, and maintenance when the project is completed? If any, generally describe and give approximate quantities if known.

During vegetation removal and tilling operations, dust may be generated. During construction, hydrocarbon emissions from the operation of trucks and equipment will temporarily impact air quality. Quantities are unknown and depend on weather and site conditions. Operation and maintenance impacts should be unchanged.

b. Are there any off-site sources of emissions or odor that may affect your proposal? If so, generally describe.

None

c. Proposed measures to reduce or control emissions or other impacts to air, if any: All construction projects will identify measures to reduce or control emissions as required by City and/or WSDOT standards, and/or as required as part of project permitting.

3. Water

- a. Surface Water:
 - 1) Is there any surface water body on or in the immediate vicinity of the site (including year-round and seasonal streams, saltwater, lakes, ponds, wetlands)? If yes, describe type and provide names. If appropriate, state what stream or river it flows into. The site is bounded by Lake Washington to the east and west. According to Mercer Island GIS data, the site contains portions of seven piped watercourses that run underneath Interstate 90.
 - 2) Will the project require any work over, in, or adjacent to (within 200 feet) the described waters? If yes, please describe and attach available plans.

 Yes. There would be work within 200 feet of described waters if that portion of the plan is implemented. Work along Lake Washington shoreline would consist of beach gravel placement for shoreline access, as well as upland grading and access trail construction above ordinary mean high water. There is no design for this project at this time.
 - 3) Estimate the amount of fill and dredge material that would be placed in or removed from surface water or wetlands and indicate the area of the site that would be affected. Indicate the source of fill material.
 - This is a non-project application and quantities cannot be fully estimated at this time. The approximate range of volume could be 5-50 cubic yards of spawning gravel or similar material.
 - 4) Will the proposal require surface water withdrawals or diversions? Give general description, purpose, and approximate quantities if known. None expected.

- 5) Does the proposal lie within a 100-year floodplain? If so, note location on the site plan. No. Lake Washington is a controlled system and not considered to be within a 100-year floodplain.
- 6) Does the proposal involve any discharges of waste materials to surface waters? If so, describe the type of waste and anticipated volume of discharge. None are anticipated. If the design of any project includes temporary discharge of groundwater, for example from construction excavation, a separate environmental review process would be initiated as part of permitting for that project.

b. Ground Water:

1) Will groundwater be withdrawn from a well for drinking water or other purposes? If so, give a general description of the well, proposed uses and approximate quantities withdrawn from the well. Will water be discharged to groundwater? Give general description, purpose, and approximate quantities if known.

No.

2) Describe waste material that will be discharged into the ground from septic tanks or other sources, if any (for example: Domestic sewage; industrial, containing the following chemicals. . . ; agricultural; etc.). Describe the general size of the system, the number of such systems, the number of houses to be served (if applicable), or the number of animals or humans the system(s) are expected to serve.

No waste material will be discharged into the ground.

- c. Water runoff (including stormwater):
 - Describe the source of runoff (including storm water) and method of collection and disposal, if any (include quantities, if known). Where will this water flow?
 Will this water flow into other waters? If so, describe.

The existing impervious surfaces on the site either disperse runoff for infiltration or collect runoff and send it to drainage systems that discharge into Lake Washington. New impervious surfaces are minor additions and will generally follow the same strategy.

- 2) Could waste materials enter ground or surface waters? If so, generally describe. No new sources of waste materials are anticipated from this plan. The installation of a dog off-leash area may concentrate some dog wastes (primarily urine) in one portion of the park. Currently they are dispersed throughout a wider area of the park. The total amount of dog waste is not expected to change.
- 3) Does the proposal alter or otherwise affect drainage patterns in the vicinity of the site? If so, describe.

No. It is not anticipated that the projects identified in this plan will alter drainage patterns. Drainage patterns will remain substantially as they are currently.

d. Proposed measures to reduce or control surface, ground, and runoff water, and drainage pattern impacts, if any:

The addition of organic material (i.e. compost, mulch) to the soils throughout the park will substantially increase soil water holding capacity and biological activity. Additional storm water

detention and treatment will result from this improvement. Each project will be evaluated for runoff and storm water management needs.

4. Plants

,.
Xdeciduous tree: alder, maple, aspen, other
Xevergreen tree: fir, cedar, pine, other
X_shrubs
Xgrass
pasture
crop or grain
Orchards, vineyards or other permanent crops.
wet soil plants: cattail, buttercup, bullrush, skunk cabbage, other
Xwater plants: water lily, eelgrass, milfoil, other
other types of vegetation

b. What kind and amount of vegetation will be removed or altered?

Check the types of vegetation found on the site:

Landscaped areas where vegetation is performing poorly will be renovated. Trees, shrubs and groundcovers will be removed, soils amended with compost and/or organic mulch, and new plants will be replanted. The structure of the park landscape will not substantially change. Forested area will remain forested, shrub areas will remain in shrubs and lawn areas will remain lawn. Approximately 570,420 SF of tree and shrub cover and 19,400 SF of lawn would be removed or altered if all project areas identified area implemented.

c. List threatened and endangered species known to be on or near the site.

None known.

d. Proposed landscaping, use of native plants, or other measures to preserve or enhance vegetation on the site, if any:

The park will continue to contain an abundance of trees and shrubs very similar to the current composition of the landscape. The structure of the landscape will become more complex as understory plantings are introduced in areas with low species diversity. Removing English ivy in particular and replanting with non-invasive species will also promote landscape complexity. Plant selection will emphasize native and native-like plant species. Pollinator support plants will be introduced as well. Meadow plant communities will be introduced in select areas that are currently lawn. This will also support pollinator species. The presence of invasive English ivy will be significantly reduced

e. List all noxious weeds and invasive species known to be on or near the site.

English ivy *Hedera helix* is a invasive plant that currently dominates the park landscape. It was planted as part of the original construction and has overtaken many tree stands and shrub beds. Other invasive plants on the site include:

- Himalayan blackberry Rubus armeniacus
- English holly *Ilex aquifolium*
- Scots broom Cytisus scoparius
- Yellow flag iris *Iris pseudoacorus*
- Eurasian Milfoil Myriophyllum spicatum

Other noxious weeds may be identified on a specific project site and addressed during design and permitting through the appropriate jurisdiction. State and County regulations regarding noxious weed control will be followed.

5. Animals

a. <u>List</u> any birds and <u>other</u> animals which have been observed on or near the site or are known to be on or near the site.

Bolded and underlined indicate presence:

birds: hawk, heron, eagle, songbirds, other: waterfowl

mammals: deer, bear, elk, beaver, other: coyote, squirrel, racoon, etc.

fish: bass, salmon, trout, herring, shellfish, other _____

b. List any threatened and endangered species known to be on or near the site.

Chinook salmon (*Oncorhynchus tshawytscha*), NMFS Threatened Steelhead (*Oncorhynchus mykiss*), NMFS Threatened Bull trout (*Salvelinus confluentus*), USFWS Threatened

c. Is the site part of a migration route? If so, explain.

Yes. The site bisects a flyway migration route that includes Luther Burbank Park and Upper Luther Burbank Park. Also, wild juvenile Chinook salmon enter Lake Washington from the Cedar River during January through June. These small wild fish use the southern shallow shoreline areas of the lake for feeding, protection, and during their migration to the Lake Washington Ship Canal during the summer months. Wild fish also come from the Bear Creek and Issaquah drainages through Lake Sammamish and the Sammamish Slough to Lake Washington. Most of the Chinook salmon coming into the northern end of Lake Washington probably come from the Issaquah hatchery. However, as the numbers of wild fish from the Sammamish system increase, suitable habitat for feeding, migration, and predator avoidance should be available in the north end of Lake Washington as well.

Steelhead: Winter-run and ocean maturing steelhead return as adults to Puget Sound tributaries from December to April. Spawning occurs from January to mid-June with peak spawning occurring from mid-April through May. The majority of steelhead juveniles reside in fresh water for 2 years prior to emigrating to marine habitats, with limited numbers emigrating as 1- or 3-year-old smolts. Smoltification and seaward migration occur principally from April to mid-May. The inshore migration pattern of steelhead in Puget Sound is not well understood; it is generally thought that steelhead smolts move quickly offshore. Little information is currently known about juvenile steelhead use of Lake Washington. WDFW researchers have captured steelhead migrants in the Cedar River from mid-April through the end of May but if or how they use the nearshore area of the lake has not been determined.

Bull trout: Bull trout make use of Lake Washington for migrating; however, the migratory corridor for bull trout is generally not in the nearshore area.

d. Proposed measures to preserve or enhance wildlife, if any:

The plan preserves plant communities that support wildlife (shrub and forest habitat). It will create new meadow habitats in certain areas which supports pollinator species. Plant selection in the plan will emphasize native and native-like plants, plants with high habitat value and pollinator-support plant species. Minimal shoreline work is anticipated. It would include spawning gravel placement to improve shoreline access for foot traffic.

e. List any invasive animal species known to be on or near the site.

Norway rat (*Rattus norvegicus*)

There are no invasive fish or other aquatic vertebrates known to occur along the pipeline alignment. Invasive crayfish of the northern, red swamp, and rusty varieties may also be found at or near the site in freshwater.

One invasive invertebrate species, the New Zealand mudsnail, is known to occur in Lake Washington and its tributaries, although it has not been documented in the specific areas of

Lake Washington that will be disturbed by the shoreline access project. The nearest observation of New Zealand mudsnail is in Mercer Slough, greater than 2000 feet from the proposed planning site.

6. Energy and Natural Resources

a. What kinds of energy (electric, natural gas, oil, wood stove, solar) will be used to meet the completed project's energy needs? Describe whether it will be used for heating, manufacturing, etc.

Electricity will be used to power restroom utilities and trail lighting. This plan does not involve a significant increase in energy demand.

b. Would your project affect the potential use of solar energy by adjacent properties? If so, generally describe.

No.

c. What kinds of energy conservation features are included in the plans of this proposal? List other proposed measures to reduce or control energy impacts, if any:

The projected increase in commuting using regional trails for active transportation will reduce the growth in energy consumption for transportation. This plan supports active transportation with regional trail upgrades including capacity improvements, safety improvements and wayfinding.

7. Environmental Health

a. Are there any environmental health hazards, including exposure to toxic chemicals, risk of fire and explosion, spill, or hazardous waste, that could occur as a result of this proposal? If so, describe.

No.

- 1) Describe any known or possible contamination at the site from present or past uses. None known.
- 2) Describe existing hazardous chemicals/conditions that might affect project development and design. This includes underground hazardous liquid and gas transmission pipelines located within the project area and in the vicinity.

None.

 Describe any toxic or hazardous chemicals that might be stored, used, or produced during the project's development or construction, or at any time during the operating life of the project.

None.

- 4) Describe special emergency services that might be required. None.
- 5) Proposed measures to reduce or control environmental health hazards, if any:

None.

b. Noise

1) What types of noise exist in the area which may affect your project (for example: traffic, equipment, operation, other)?

Traffic noise from Interstate 90 and local streets, airplane noise, boat noise, construction noise from light rail, street repairs and building construction.

2) What types and levels of noise would be created by or associated with the project on a short-term or a long-term basis (for example: traffic, construction, operation, other)? Indicate what hours noise would come from the site.

Noise from construction equipment during project work. Slight noise reduction from reduced mowing of lawn areas.

3) Proposed measures to reduce or control noise impacts, if any:

Construction will typically follow local codes for noise levels and hours of construction.

8. Land and Shoreline Use

a. What is the current use of the site and adjacent properties? Will the proposal affect current land uses on nearby or adjacent properties? If so, describe.

The site is an urban park next to an interstate highway. It is surrounded by residential property primarily, with some multi-family and commercial property in the Town Center portion of the site.

b. Has the project site been used as working farmlands or working forest lands? If so, describe. How much agricultural or forest land of long-term commercial significance will be converted to other uses as a result of the proposal, if any? If resource lands have not been designated, how many acres in farmland or forest land tax status will be converted to nonfarm or nonforest use?

No. There is no conversion of farm or forest lands contemplated under this plan.

1) Will the proposal affect or be affected by surrounding working farm or forest land normal business operations, such as oversize equipment access, the application of pesticides, tilling, and harvesting? If so, how:

No. There is no working farm or forest land in the vicinity that will be affected by or affect this plan.

c. Describe any structures on the site.

Restroom and shop building, picnic shelter, retaining walls, overpasses and other highway structures.

d. Will any structures be demolished? If so, what?

No.

e. What is the current zoning classification of the site?

The park is primarily City and State rights-of-way. The property is excluded from zoning according to City of Mercer Island Code, Title 19 Appendix D.

f. What is the current comprehensive plan designation of the site?

Linear Park (I-90)

g. If applicable, what is the current shoreline master program designation of the site?

Urban Park Environment

h. Has any part of the site been classified as a critical area by the city or county? If so, specify.

The City of Mercer Island classifies parts of the site as potential landslide, steep slopes, seismic hazard and potential erosion.

- i. Approximately how many people would reside or work in the completed project? None. There is no residential development in this proposal.
- j. Approximately how many people would the completed project displace? None.
- k. Proposed measures to avoid or reduce displacement impacts, if any: None.
- L. Proposed measures to ensure the proposal is compatible with existing and projected land uses and plans, if any:

The proposed plan substantially preserves the natural character of the existing park.

m. Proposed measures to reduce or control impacts to agricultural and forest lands of long-term commercial significance, if any:

Not applicable.

9. Housing

 a. Approximately how many units would be provided, if any? Indicate whether high, middle, or low-income housing.

None. This proposal does not include residential development.

b. Approximately how many units, if any, would be eliminated? Indicate whether high, middle, or low-income housing.

None.

c. Proposed measures to reduce or control housing impacts, if any:

None.

10. Aesthetics

a. What is the tallest height of any proposed structure(s), not including antennas; what is the principal exterior building material(s) proposed?

Not determined. A single story restroom could be as tall as 16-20 feet above grade. Principal exterior is undetermined but could be similar to the other restroom and picnic shelter at the site which consist of concrete block, wood timber, and standing seam metal roof. Specific designs will be developed as part of future project work.

- b. What views in the immediate vicinity would be altered or obstructed? Minor views of Seattle from a short section of the main multiuse trail could be obstructed by the restroom construction.
- c. Proposed measures to reduce or control aesthetic impacts, if any:

Design elements for proposed projects would be compatible with existing structures and/or follow the draft WSDOT style manual for the Mountains to Sound Greenway which includes this site.

11. Light and Glare

a. What type of light or glare will the proposal produce? What time of day would it mainly occur?

Lighting is anticipated on the Mountain to Sound Trail between Island Crest Way and Shorewood Drive. This could increase light penetration to houses on the north side of North Mercer Way. These houses are located downslope from the trail and typically do not have direct sightlines to the trail. Existing tree and vegetation cover currently would block light from the trail.

- b. Could light or glare from the finished project be a safety hazard or interfere with views? No. Views for adjacent residences are in the direction of Lake Washington to the north, in the opposite direction from proposed lighting. Views from Shorewood Apartments would remain unaffected because of the distance and large elevation differences between the two sites.
- c. What existing off-site sources of light or glare may affect your proposal? None.
- d. Proposed measures to reduce or control light and glare impacts, if any:

This plan would maintain street trees along North Mercer Way which would screen lighting from the trail. Trail lighting design would typically utilize engineered lighting products that controls light spillage. Other mitigation measures may be identified during project design.

12. Recreation

- a. What designated and informal recreational opportunities are in the immediate vicinity? walking, biking, art viewing, tennis, basketball, soccer, lacrosse, softball, baseball, power boating, kayaking, canoeing, shoreline access, picnicking, dog walking
- b. Would the proposed project displace any existing recreational uses? If so, describe. No. The project maintains the existing recreational uses.
- c. Proposed measures to reduce or control impacts on recreation, including recreation opportunities to be provided by the project or applicant, if any:
 Applicant proposes to provide recreational opportunities at levels equal to or greater than what currently exists.

13. Historic and cultural preservation

a. Are there any buildings, structures, or sites, located on or near the site that are over 45 years old listed in or eligible for listing in national, state, or local preservation registers? If so, specifically describe.

No.

- b. Are there any landmarks, features, or other evidence of Indian or historic use or occupation? This may include human burials or old cemeteries. Are there any material evidence, artifacts, or areas of cultural importance on or near the site? Please list any professional studies conducted at the site to identify such resources.
- No. The entire site was heavily disturbed for highway construction in the 1980's and 1990's. It is exceedingly unlikely that any historic cultural resources remain.

- c. Describe the methods used to assess the potential impacts to cultural and historic resources on or near the project site. Examples include consultation with tribes and the department of archeology and historic preservation, archaeological surveys, historic maps, GIS data, etc. Historic aerial images have been used to document land use changes.
- d. Proposed measures to avoid, minimize, or compensate for loss, changes to, and disturbance to resources. Please include plans for the above and any permits that may be required. Specific project locations that are determined to be outside of historic highway construction limits will be subject to consultation with the Muckleshoot Tribe and the Washington Dept. of Archaeology and Historic Preservation.

14. Transportation

- a. Identify public streets and highways serving the site or affected geographic area and describe proposed access to the existing street system. Show on site plans, if any. Interstate 90 on Mercer Island serves the subject site at three interchanges. Numerous local streets intersect or parallel the site. The site has open permeable borders along much of its boundary for non-motorized vehicle access. Motor vehicle access is provided by three parking lots at West Mercer Way, 72nd Ave SE and East Mercer Way.
- b. Is the site or affected geographic area currently served by public transit? If so, generally describe. If not, what is the approximate distance to the nearest transit stop? Yes. Sound Transit and King County Metro run bus services that serve the site for both local and regional transportation. Sound Transit light rail service will begin in 2023.
- c. How many additional parking spaces would the completed project or non-project proposal have? How many would the project or proposal eliminate?

The projected range of additional parking spaces is 2-4. No parking would be eliminated.

d. Will the proposal require any new or improvements to existing roads, streets, pedestrian, bicycle or state transportation facilities, not including driveways? If so, generally describe (indicate whether public or private).

The proposal will maintain the existing roads and trails through the site. Large sections of the regional trail in the eastern half of the park will be widened one foot to a 12' width and shoulder clear zones will be re-established. The proposal also includes other trail safety improvements and wayfinding to support active transportation on the regional trail. New paths are anticipated to provide ADA access to certain facilities that do not currently have such access. A new path or a wider trail is also anticipated to mitigate conflicts among trail users in one high traffic area at the sportsfield complex.

e. Will the project or proposal use (or occur in the immediate vicinity of) water, rail, or air transportation? If so, generally describe.

The proposal will integrate with light rail transportation that is scheduled to begin in 2023. The proposal will maintain water access for recreational boating but does not anticipate transportation by boat. The proposal maintains the Mercer Island Marine Patrol facility which supports marine traffic safety on Lake Washington.

f. How many vehicular trips per day would be generated by the completed project or proposal? If known, indicate when peak volumes would occur and what percentage of the volume would be trucks (such as commercial and nonpassenger vehicles). What data or transportation models were used to make these estimates?

The proposal is not expected by itself to increase traffic to or from the site. The site is expected to gain additional traffic as a result of local growth in the population of Mercer Island Town Center and regional

Item	1.

growth in general. Bicycle counter data was reviewed as part of this proposal. No transportation modeling was used to develop this proposal.

- g. Will the proposal interfere with, affect or be affected by the movement of agricultural and forest products on roads or streets in the area? If so, generally describe.
 No.
- h. Proposed measures to reduce or control transportation impacts, if any:
 The proposal will improve the function of the Mountain to Sound Regional Trail as an active transportation facility. This provides some mitigation for the anticipated increase in active transportation that can be anticipated from regional growth and state energy policy.

15. Public Services

a. Would the project result in an increased need for public services (for example: fire protection, police protection, public transit, health care, schools, other)? If so, generally describe.

The addition of a restroom may result in a slight increase in police and fire incidents.

b. Proposed measures to reduce or control direct impacts on public services, if any. The restroom and other projects proposed in the plan will be sited and designed with Crime Prevention through Environmental Design (CPTED) principles.

1	6.	1	Itil	iti	29
	υ.	•	,		

a.	Circle utilit	ies currently	availab	le at the	e site:				
	electricity,	natural gas,	water,	refuse	service,	telephone,	sanitary sewer	, septic syste	m,
	other								

 Describe the utilities that are proposed for the project, the utility providing the service, and the general construction activities on the site or in the immediate vicinity which might be needed.

Electricity, water, stormwater and sewer utilities will be needed to implement the proposal. City of Mercer Island will provide the water, stormwater and sewer utilities. Puget Sound Energy will provide the electricity.

C. Signature

The above answers are true and complete to the best of my knowledge. I understand that the lead agency is relying on them to make its decision.

Signature: (Janol	Jest
Name of signee	Paul D. West	
Position and Ag	ency/Organization _	Parks Capital Projects and Planning Manager
Date Submitted:	: September 3,	, 2019

D. supplemental sheet for nonproject actions

(IT IS NOT NECESSARY to use this sheet for project actions)

Because these questions are very general, it may be helpful to read them in conjunction with the list of the elements of the environment.

When answering these questions, be aware of the extent the proposal, or the types of activities likely to result from the proposal, would affect the item at a greater intensity or at a faster rate than if the proposal were not implemented. Respond briefly and in general terms.

1. How would the proposal be likely to increase discharge to water; emissions to air; production, storage, or release of toxic or hazardous substances; or production of noise? If all projects in the proposal are developed, a 0.8% increase in impervious surfaces will result. This will increase the amount of surface water discharge from the site.

Proposed measures to avoid or reduce such increases are:

The system for handling additional surface water runoff will be determined at the design phase of the specific project. All project work on WSDOT property must be approved by WSDOT and will follow the agency's design standards. All project work on City property must be permitted through the Mercer Island Community Planning and Development Department and conform to City codes.

2. How would the proposal be likely to affect plants, animals, fish, or marine life? The proposal is likely to benefit plants and animals through improvement of soils and terrestrial habitat. The extent of landscaping of the park will remain similar to the pre-plan, but it will be improved by increased diversity and complexity. Shoreline habitat is likely to remain similar to current conditions. Reducing irrigation of lawn areas may have a slight negative impact on certain animals that forage for soil insects.

Proposed measures to protect or conserve plants, animals, fish, or marine life are: Soil improvement, replanting of vegetation and conservation of viable trees.

3. How would the proposal be likely to deplete energy or natural resources? The addition of a restroom and trail lighting will increase energy and water usage.

Proposed measures to protect or conserve energy and natural resources are: Use of energy conservation technology, such as LED lights and low-flow water fixtures.

4. How would the proposal be likely to use or affect environmentally sensitive areas or areas designated (or eligible or under study) for governmental protection; such as parks, wilderness, wild and scenic rivers, threatened or endangered species habitat, historic or cultural sites, wetlands, floodplains, or prime farmlands?

The proposed plan does not substantially change the current use of environmentally sensitive areas or areas of habitat protection. Projects will be designed to be in compliance with all applicable local, state and federal regulations.

Proposed measures to protect such resources or to avoid or reduce impacts are: None.

5. How would the proposal be likely to affect land and shoreline use, including whether it would allow or encourage land or shoreline uses incompatible with existing plans? The proposal has a slight impact on shoreline use where it expands shoreline access at the boat launch. Otherwise there is no anticipated change to the shoreline in the proposed plan.

Proposed measures to avoid or reduce shoreline and land use impacts are:

Page 14 of 15

Use of spawning gravels for beach surfacing; other mitigation will be developed at the design phase of this project in conjunction with Washington State Department of Fish and Wildlife guidelines and best practices for aquatic habitat.

6. How would the proposal be likely to increase demands on transportation or public services and utilities?

The project does increase the capacity of the regional multi-use trail for active transportation modes (cycling, walking, etc.). This might increase demand slightly for public transportation. This plan may place a slight demand on police services and energy usage as a result of a new restroom facility (see above). Trail lighting may increase energy usage but decrease the demand for police services slightly.

Proposed measures to reduce or respond to such demand(s) are:

Transit integration for public transportation will include active transportation.

7. Identify, if possible, whether the proposal may conflict with local, state, or federal laws or requirements for the protection of the environment.

No conflicts with environmental regulations are anticipated.

Aubrey Davis Park Master Plan

Open House #3 | MEETING NOTES

September 23, 2019

Each participant at the Open House received a survey card and three sticky dots when they signed in. They were encouraged to put the dots on their top three favorite projects. They were also encouraged to write any comments they had on sticky notes and place them on the 11 boards that encircled the room.

Plan Area	Notes
Process to Date	Pop-Up Survey
Board	 6 dots indicate the top activities include walking or biking on the trail and enjoying the landscape and scenery
	 2 dots indicate the guiding principles for the master planning process are to reduce conflicts between trail users and other pedestrians and to improve existing amenities
	Open House #1 Survey
	 12 dots on retaining the natural park character
	 3 dots on allowing for a variety of trail experiences
Planting	Planting Character – Northwest Feel
Character	2 dots on Northwest feel (ferns)
Board	• "No ivy, plus you can see, there is a lot of weeding involved. You don't have the
	money! And no more ivy"
	"Like northwest feel, but low on water usage. Like browning out open lawns (non- athletic areas)"
	Planting Character - Ornamental
	 5 dots on ornamental feel (2 on purple flowers, 3 on groomed lawn/garden)
	On ornamental: "this is just too much foo foo, less is better."
	Planting Character - Sensory
	3 dots on sensory (wind-chime picture)
	• "Who has the time to maintain these gardens? Give details."
	Water Conservation Options
	Option 1: Brown out open lawn areas in summer
	One dot
	• "No brown in high visual areas."



Option 2: Lower maintenance meadows

- 4 dots
- "I have no problem with plain old grass."

Trail Improvements

Ballfield Conflict Zone

Option 1: Multi-Modal Plaza

- 3 dots on traffic calming measures
- 3 dots on ghost sketch
- "Every time you want to widen the path and add gravel, trees need to be removed. Please leave natural."
- "Bad as walkers walk across trail, great danger to all users"
- "Like traffic calming element"

Option 2: Trail Behind Restroom

- 12 dots on Option 2
- Drawing: signage indicating bus vs walk paths
- "Separate pedestrian trail is great! Soft shoulder is important for runners knees, not just peds."
- "Traffic circle is great! But here (arrow pointing at path behind bathroom) bikes will take the shortest path rendering the bike detour useless. Slow their speeds down. Widen the trail to 14' standard though.

Soft Surface Trails

- 3 dots total: 2 on connection to tennis courts, 1 on pedestrian path along trail
- "Make new pedestrian path paved!"
- "No disabled person has complained about the paths."
- "Neither. Don't like either. This has been talked about a lot. It is like they are not listening to us."

General Comments

- "Please put your efforts into removing all the ivy first. Then come in with making the area look nice."
- "Not removing the ivy. A large section fell down, that could have killed someone!"
- "Remember you have no money! You need to look at the maintenance cost instead of coming up with projects"
- "Regional best practices and soon-to-be adopted national trail standards underscore that 14' trails give all users room to safely navigate. That's 14 paved feet, plus soft shoulders!"
- "Please just leave as is, just remove the ivy please. Adding plants just leads to more



work for staff. They have enough work to do as is."

Preferred Trail Improvements: West Half

(A) W Mercer Way Crossing

- One dot (existing crossing improvements)
- Pointing at intersection near ramp and existing parking "needs pedestrian safety" and "Encourage alternate routes with wayfinding."
- "High visibility bollards needed throughout the city"

(B) ADA Access to Playground and Basketball Courts

- One dot
- "All islanders pay for the park. All islanders should have access." (one dot)
- "Too expensive"

(C) ADA Access to tennis Courts and Proposed Off-Leash Area

- One dot
- "Unnecessary. Use trail to east."

Optional – Soft Surface Trail Connection

- One dot
- "Separating bikes from walkers is a great idea" (one dot)

(E) Restroom Conflict Zone

- One dot
- "Should relocate trail behind restroom Separation is a great tool to mitigate and prevent user conflicts."
- "Make sure Wash DOT can provide transit for bikes and peds re-order priorities. Ped –
 Bike Car."
- "Relocate bike trail behind and west of bathrooms, limit bike-walker interaction. That section is 'fast' downhill for bikes move them off current trail."

(H) Town Center

- "Ped safety at all intersections."
- "Make sure new round-about for sound transit is safe and user friendly for cyclists."
 (one dot)
- "NO ROUNDABOUT, buses will be blocking the crosswalk going W to East and blocking the roundabout going East to West"
- At 24th and 81st intersection "Prefer stop for vehicles. 4-way stop" and "if trail, needs a lot of work for ped safety."
- At N Mercer Way and parking lot intersection "Pedestrian safety here."
- "Cyclist concern: corner of 81st and north Mercer Way, crosswalk should be painted green so cars know cyclists cross there"
- At 81st and N Mercer Way "there does not need to be any traffic calming. The bike trail should go behind to 24th St. The sidewalk cannot be widened."
- "Cannot widen here. T-Mobile have all their equipment in the side panel."



 "Need to widen Island Crest Way between N Mercer Way and 28th St. How about a Lid?"

(F) Stair Connection & ADA Path from Luther Lid to N Mercer Way (G) Stair Connection & Path from Upper Luther Lid to 84th Ave SE

- "F&G are needed together to finally reconnect Luther Burbank's split halves."
- "Important to have safety features that SLOW bikes down on shared use trails" (one dot)
- "Add connection between MICA and crossing Island Crest to Luther Burbank Lid."
- "Need this trail from Luther Lid to Luther Burbank Park. High Priority!" (one dot)
- "Island Crest Way and North Mercer Way intersection is very dangerous. Need stop sign vs yield sign." (one dot)

Preferred Trail Improvements: East Half

(G) Stair Connection & Path from Upper Luther Lid to 84th Ave SE

- 6 dots
- "Very excited about the stairs from 84th to Upper Luther Lid."

(K) Upper Luther Ravine Trail

- 5 dots
- "Love the Upper Luther trail allows a trail from town center to City Hall"
- "The look of grass on either side of the trail is nice. And please think of the trees before you look at each project."
- "Please remove the gravel. It is a mess of adding to the danger. Plus it causes a lot of work for staff to maintain."
- "K would connect the existing trail from 36th to Shorewood to 84th."

General

- "Where the trail crossed Shorewood Dr. east bound the sight line for cyclists is poor and cars are descending Shorewood Drive. Not good."
- "Existing Ped trail show potential for connectivity"
- "East segment Pedestrians and slow cyclists on path. Faster bikes on NMW. Please encourage this."
- "G. I like the connection from 84th to the lid. K. Also the connection to Shorewood"
- "Please build the trail to national standards! Not thinner"
- "East end of trail is too narrow. Electric bikes popularity will overwhelm this sections capacity in a few years. It's tight now with bikes in opposite directions."
- One dot on wayfinding, ADA access, and/or traffic calming for 100th Avenue intersection



Preferred Trail Improvements: General

General

- "Vegetation on water side of wall off W Mercer Way has never been maintained"
- "Force cyclists to use 24th to 81st to avoid high speed conflicts in front of park and ride
- "As cyclist I ride on N Mercer Way."
- One dot for traffic calming measures
- One dot for bollards
- "No new bollards."
- "Alternatives help so ex. width OK."
- "To allow future use, trail width should right size trail width 14' national best practice."
 (One dot)
- "Yup! Heavy congestion and tight path here! Please adhere to the 14' Standard!"
- Along I-90 "More width here GOOD cyclists fast on E end so not comfortable as pedestrian"
- "Ideally, make space for pedestrians! Leave space for trail expansion one day! Don't plant trees too close to trail, and leave right of way."
- "I support the widest trails possible and consistent with best design standards for multimode use." (3 dots)
- "Consider separate trails for wheels and peds (like and Myrtle Edwards Park) 2 surfaces, separated."
- "If bike trail doesn't work for faster commuters and slower recreational users, fewer people will use it and multi-modal option for reducing carbon won't work."

Trail Through East Half Section

- "Use colored stripes to separate wheels from ped areas (fast vs slow) trail"
- "Want 14" with 2" hard pack buffer. No loose gravel dangerous."
- "Adopt new ASHTO 14 ft wide trail wider better for all transportation modes" (4 dots)
- "Separate bikes and pedestrian (unpredictable, do not respond to bells)"
- "This is a heavily used trail! 14" paved trail is safer now and into the future. Let's plan now for growth so that in 2023 when light rail opens we're not hurting ""

Preferred Park Improvements: West Half

General

- At western end of Lid Park "Need restroom in this area" and "Put restroom across the street by parking lot"
- (B) New Restroom Building
- 4 dots
- (E) Dog Off-Leash Area
- One dot
- "Dog parks also kills grass."



- "Dog owners are very good at self-management of their dogs in the park wonderful to have open access to the park makes it so inviting."
- "Don't fence this in." (one dot)
- "Dogs off leash can be scary if in park areas and mobility impaired for others."
- "Bad area for a dog park."
- "It will be disused if you fence off. It would change the feel."
- "How do you enforce off-leash vs on leash areas?"

(F) ADA Seating and Access

 2 dots for ADA seating and access to playground – one dot at each proposed location

(H) Future Commuter Parking

- One dot
- "No parking here!"
- "This is not even a part of the Aubrey Davis Trail."
- "Bad idea to pave this."
- "I agree, very bad idea to pave this."
- "Please clean up the contamination and leave the grass. Why did you put this in here?"

Preferred Park Improvements: East Half

General

- On shoreline restoration "Please don't start interfering. The next minute, you will want to develop it. Thanks." (one dot)
- "Is it possible to create a pedestrian path on the south-side of I-90 from NMW to the TC?"
- "Please consider adding a crosswalk (ideally with flashing lights" to help pedestrians cross SE 36th at N. Mercer Way."

(K) Improved Shoreline Access

One dot

Place-making Opportunities

General

- One dot on the draft vision
- One dot on cultivate an art-inspired environment of the core tenets.
- In town center area "Make a notable gateway space with iconic artwork!"
- "Art for pedestrian safety"
- In town center "Would like this section under a lid"
- "Make art experiences congruent to specific differences in location of park"
- Interactive art installations 6 dots



- Community connection through art inspired spaces 3 dots
- Engage with the outdoors 2 dots
- Explore and discover 2 dots
- Different experiences and different seasons 2 dots
- Create ambience an accessibility 1 dot

Vegetation Management

- Intensive soil amendment and replanting 1 (one) dot
- Infill planting areas 3 dots

General

- "Meadows on the lid" towards Luther Burbank Park
- "If it looks like the meadow along 86th Ave. in Luther Burbank then no meadow. Think of the maintenance."
- "Not infill at IC Way"
- "Keep green" (agree) at IC Way
- "Like blue areas to also block views to freeway"
- "Need to reduce bunny habitat"
- "Like benches and seating along trail"
- "Like all the conservation measures"
- "Trim and lower trees to improve better views west toward Olympic Mountains and East to Cascade snow-capped mountains"
- "Like having hillside green to sit on" (agree) on west side of West Mercer Way
- "Green at picnic areas" (agree) on east side of West Mercer Way
- "Green-space important at this intersection" near town-center
- "Keep green" (agree) at town-center intersection
- One dot on lawn at East Mercer St and I-90
- "Ok with alternative here" at East Mercer St and I-90

Comment Cards

Responses Received: 41

Question 1: Ballfield Conflict Zone preferred approach

- Option 1 (Multimodal Plaza): 6 votes
- Option 2 (Trail behind restroom): 26 votes
- Neither: 5 votes

Question 2: Soft Surface Trail Alignment

- Option 1 (Pedestrian path to tennis courts): 17 votes
- Option 2 (Pedestrian Path along trail): 25 votes
- Neither: 6 votes



Question 3: Water Conservation preferred approach

- Option 1 (Brown out open areas): 13 votes
- Option 2 (Lower Maintenance Meadows): 21 votes
- Option 3 (Keep existing lawn): 10

Additional Comments:

- Multi-modal plaza "with bike-calming"
- "Separate areas to help with congestion," and "safer to separate users. Walk vs. ride." for trail behind restroom
- "ADA soft surface" for path to tennis courts
- "Switchbacks encourage shortcuts" re: pedestrian path to tennis courts
- Meadow "but not near Island Crest Way"
- Meadow is "attractive with native vegetation and no on-going water needed"
- "Mix [of meadow and lawn] keep areas green"
- Lawn "at Island Crest Way"



Mercer Island Aubrey Davis Park

DRAFT October 4, 2019 | Survey #3 - Analysis

Survey Overview

The third Mercer Island Aubrey Davis Park Survey was designed to complement the third open house on September 23rd, 2019. The survey asked for targeted feedback on three design and implementation options for the park. It was passed out on comment cards at the in-person open house, and presented as an online survey. The survey was open from September 23rdto 30th, 2019. It was not a statistically valid survey.

The survey used the ESRI StoryMap platform which presents a graphic narrative with a link to survey questions at the end. The narrative contained four major sections:

- Vegetation Management
- Trail Improvements
- Amenity Improvements
- Arts and Placemaking

After learning about these parts of the Aubrey Davis Park Master Plan, open house attendees and online survey respondents were presented with three proposed actions and asked three questions to give targeted feedback on those actions. The questions were multiple choice or multiple answer to simplify and focus feedback. The three options focused on the following subject areas:

- The Ballfield Conflict Zone
- Soft-Surface Trail Alignment
- Water Conservation

All exhibits below present the combined results of the comment cards filled out at the in-person open house on September 23rd, as well as all online survey responses. There were 33 unique respondents for the online survey, and 41 comment cards received at the in-person open house. Some questions were skipped by respondents, and some questions were multiple answer, allowing respondents to choose more than one response.



BALLFIELD CONFLICT ZONE

The area immediately adjacent to Feroglia Fields in the Central Lid Park is one of the most congested areas of Aubrey Davis Park. Two design solutions are proposed to improve safety long term.

What is your preferred approach? (pick one)

1. Option 1: Multi-Modal Plaza



2. Option 2: Trail Behind Restroom



3. Option 3: Neither

Combined Results from Open House and Online Survey:

	#	%
Option 1: Multi- Modal Plaza	14	21%
Option 2: Trail Behind Restroom	41	61%
Option 3: Neither	12	18%
TOTAL	67	

OTAL:

- Over 60% of respondents preferred
 Option 2: Trail Behind Restroom
- 21% chose the Multi-Modal Plaza option, and 18% preferred neither option.

SOFT-SURFACE TRAIL ALIGNMENT

Two soft-surface pedestrian trails are proposed to improve access and provide separation between pedestrians and cyclists.

Which proposed pedestrian paths do you like? (pick all that apply)

1. Option 1: Pedestrian path to the tennis courts



2. Option 2: Pedestrian path along trail



3. Option 3: Neither

Combined Results from Open House and Online Survey:

	#	%
Option 1: Pedestrian Path toTennis Courts	29	35%
Option 2: Pedestrian Path Along Trail	39	46%
Option 3: Neither	16	19%
TOTAL	9.4	

TOTAL: 84

- Nearly half (46%) of respondents chose Option 2: Pedestrian Path Along Trail. However, there was fairly strong support for Option 1: Pedestrian Path to the Tennis Courts, with 35% of respondents choosing that option.
- 19% responded that they did not prefer either option.
- This question was multiple answer question, allowing respondents to pick more than one answer.

WATER CONSERVATION

Water use currently accounts for almost one third of the park's total operating expenditures. Below are three alternatives to consider for reducing annual water usage and cost in selected areas.

What is your preferred water conservation approach? (pick one)

- 1. Option 1: Brown out open lawn areas (nonathletic) in summer
 - Low cost, low water usage
 - Low maintenance
 - Low habitat value



- 2. Option 2: Install lower maintenance meadows
 - Medium cost, some initial water usage
 - Moderate maintenance
 - High habitat value



Combined Results from Open House and Online Survey:

	#	%
Option 1: Brown out open lawn areas in Summer	22	29%
Option 2: Install lower maintenance meadows	36	47%
Option 3: Keep watering existing lawn areas	19	25%
TOTAL	77	

- Nearly half (47%) of respondents preferred Option 2: Install lower maintenance meadows.
- 29% of respondents preferred Option 1: Brown out open lawn areas (non-athletic) in summer, while one quarter (25%) preferred the current practice of watering existing lawn areas.

- 3. Option 3: Keep watering existing lawn areas (current practice)
 - High cost, high water usage
 - Higher maintenance, higher performance
 - Low habitat value



QUESTION 1:

BALLFIELD CONFLICT ZONE

The area immediately adjacent to Feroglia Fields in the Central Lid Park is one of the most congested areas of Aubrey Davis Park. Two design solutions are proposed to improve safety long term.

What is your preferred approach? (Circle one)



Option 1: Multi-Modal Plaza



Option 2: Trail Behind Restroom

Neither

Option 3: Neither

Neither

BALLFIELD CONFLICT ZONE

The area immediately adjacent to Feroglia Fields in the Central Lid Park is one of the most congested areas of Aubrey Davis Park. Two design solutions are proposed to improve safety long term.

What is your preferred approach? (Circle one)



Option 1: Multi-Modal Plaza



Option 2: Trail Behind Restroom

Neither

Option 3: Neither

Neither

QUESTION 2:

SOFT SURFACE TRAIL ALIGNMENT

Two soft-surface pedestrian trails are proposed to improve access and provide separation between pedestrians and cyclists.

Which proposed pedestrian paths do you like? (Circle all that apply)



Pedestrian path to the tennis courts



Pedestrian path along the trail

QUESTION 2:

SOFT SURFACE TRAIL ALIGNMENT

Two soft-surface pedestrian trails are proposed to improve access and provide separation between pedestrians and cyclists.

Which proposed pedestrian paths do you like? (Circle all that apply)



Pedestrian path to the tennis courts



Pedestrian path along the trail



AUBREY DAVIS PARK MASTER PLAN

AB 5613 | Exhibit 3 PARK

AUBREY DAVIS PARK MASTER PLAN

WATER CONSERVATION

Water currently accounts for almost one third of the park's total operating expenditures. Below are three alternatives to consider for reducing annual water usage and cost in selected areas.

What is your preferred water conservation approach? (Pick one)

Option 1: Brown out open lawn areas

- Low cost, low water usage
- Low maintenance
- Low habitat value



Option 2: Install lower maintenance meadows

- Medium cost, some initial water usage
- Higher maintenance
- High habitat value



Option 3: Keep existing lawn

- High cost, high water usage
- Higher maintenance
- Low habitat value



WATER CONSERVATION

Water currently accounts for almost one third of the park's total operating expenditures. Below are three alternatives to consider for reducing annual water usage and cost over time.

What is your preferred water conservation approach? (Pick one)

Option 1: Brown out open lawn areas

- Low cost, low water usage
- Low maintenance
- Low habitat value



Option 2: Install lower maintenance meadows

- Medium cost, some initial water usage
- Higher maintenance
- High habitat value



Option 3: Keep existing lawn

- High cost, high water usage
- Higher maintenance
- Low habitat value







BUSINESS OF THE CITY COUNCIL CITY OF MERCER ISLAND

AB 5618 October 15, 2019 Special Business

AGENDA BILL INFORMATION

TITLE:	AB 5618: Domestic Violence Ano. 247	Action Month Proclamation	☐ Discussion Only☐ Action Needed:
RECOMMENDED ACTION:	Proclaim October 2019 as Domestic Violence Action Month in Mercer Island.		☐ Motion☐ Ordinance
			☐ Resolution
	T		
DEPARTMENT OF:	Youth and Family Services	Derek Franklin Senior Programs Manager a	nd Clinical Supervisor
COUNCIL LIAISON:	n/a		
EXHIBITS:	Proclamation No. 247		
CITY COUNCIL PRIORITY:	n/a		
	-		
	AMOUNT OF EXPENDITURE	\$ n/a	
	AMOUNT BUDGETED	\$ n/a	
	APPROPRIATION REQUIRED	\$ n/a	

SUMMARY

Domestic Violence Action Month is recognized nationally and highlights the importance of preventing domestic violence through awareness, direct action, and support for survivors.

Domestic violence is defined as the willful intimidation, physical assault, battery, sexual assault, and/or other abusive behavior as part of a systemic pattern of power and control perpetrated by one intimate partner against another.

The Department of Youth and Family Services ("YFS") provides counseling, assessment and referral for those experiencing domestic violence and for survivors. Simultaneously, because domestic violence treatment and intervention is a subspecialty within the human services field, YFS relies on the ability to refer to local partner agencies, such as Lifewire, for specific services including victim advocacy, safety planning, 24-hour crisis response, and technical consultation.

Additional facts from the National Coalition Against Domestic Violence:

- 1 in 4 women and 1 in 9 men have reported experiencing sexual violence, physical violence or stalking by an intimate partner and suffered significant impacts such as PTSD and injury as a result.
- 1 in 10 high school students has been purposefully hit, slapped or physically hurt by a boyfriend or girlfriend.
- Domestic violence survivors lose a total of nearly 8 million days of paid work or the equivalent of more than 32,000 full-time jobs.

Item 2.

Ms. Rachel Krinsky, Executive Director from Lifewire, will be present at the Council meeting to receive the proclamation.

Contact Youth and Family Services for information or involvement: miyfs@mercergov.org or (206) 275-7611.

RECOMMENDATION

Mayor presents the proclamation proclaiming October 2019 as Domestic Violence Action Month.



The City of Mercer Island, Washington



2019 DOMESTIC VIOLENCE ACTION MONTH

WHEREAS, Domestic violence is a serious crime that affects one in four women and one in nine men during their lifetime. It is widespread and has a devastating impact on survivors, children, families and our community. It does not discriminate and crosses all economic, racial, gender, educational, religious, and societal barriers.

WHEREAS, the City of Mercer Island's Department of Youth and Family Services provides services to help mitigate the devastating impact of domestic violence on survivors, children, families, and the community. Education, prevention, and intervention efforts are imperative to not only protect victims, but also to increase public awareness of the severity and extent of domestic violence.

WHEREAS, this October, let us honor **DOMESTIC VIOLENCE ACTION MONTH** by promoting peace in our own families, homes, and community. Let us renew our commitment to end domestic violence and its brutal and destructive effects on Mercer Island and in every city, every town, and every corner of America.

NOW, THEREFORE, I, Debbie Bertlin, Mayor of the City of Mercer Island, Washington, and on behalf of its City Council, do hereby proclaim the month of October 2019 as

DOMESTIC VIOLENCE ACTION MONTH

in Mercer Island. I urge all residents to speak out against domestic violence and support efforts to prevent and end domestic abuse and the indifference that sustains it. We must work together to increase public awareness of, and action on this issue. We must work with young people to stop violence before it starts. Only then will we be able to truly put an end to this epidemic.

We encourage survivors, their loved ones, and concerned citizens to learn more by calling the Youth and Family Services Department at 206-275-7611 or www.mercergov.org/yfs or the LifeWire Helpline at 425-746-1940 or www.lifewire.org.

APPROVED, this 15th day of October 2019





Debbie Bertlin, Mayor



MERCEA JOE

CITY OF MERCER ISLAND CERTIFICATION OF PAYROLL

PAYROLL PERIOD ENDING 10.4.		10.4.2019
PAYROLL DATED	10.11.2019	
Net Cash	\$	557,750.05
Net Voids/Manuals	\$	18,493.91
Net Total	\$	576,243.96
Federal Tax Deposit - Key Bank	\$	90,074.04
Social Security and Medicare Taxes	\$	44,892.71
Medicare Taxes Only (Fire Fighter Employees)	\$	2,645.26
Public Employees Retirement System 2 (PERS 2)	\$	30,124.81
Public Employees Retirement System 3 (PERS 3)	\$	6,660.49
Public Employees Retirement System (PERSJM)	\$	737.83
Public Safety Employees Retirement System (PSERS)	\$	229.38
Law Enforc. & Fire fighters System 2 (LEOFF 2)	\$	28,311.91
Regence & LEOFF Trust - Medical Insurance	\$	13,275.03
Domestic Partner/Overage Dependant - Insurance	\$	2,159.74
Group Health Medical Insurance	\$	1,036.24
Health Care - Flexible Spending Accounts	\$	2,136.78
Dependent Care - Flexible Spending Accounts	\$	1,531.09
United Way	\$ \$ \$ \$ \$ \$ \$ \$ \$ \$ \$ \$ \$ \$	80.00
ICMA Deferred Compensation	\$	32,932.00
Fire 457 Nationwide	\$	8,134.08
Roth - ICMA	\$	510.00
Roth - Nationwide	\$	701.43
Tax Levy	\$ \$ \$ \$	780.29
Child Support	\$	599.99
Mercer Island Employee Association	\$	300.00
Cities & Towns/AFSCME Union Dues	\$	-
Police Union Dues	\$	-
Fire Union Dues		2,111.33
Fire Union - Supplemental Dues	\$ \$	160.00
Standard - Supplemental Life Insurance		300.00
Unum - Long Term Care Insurance	\$	476.90
AFLAC - Supplemental Insurance Plans	\$	470.79
Coffee Fund	\$	148.00
Transportation	\$	62.08
HRA - VEBA	\$	5,266.81
Miscellaneous	\$ \$ \$ \$ \$ \$ \$ \$ \$	(2,731.26)
Nationwide Extra	\$	2,166.66
GET	\$	250.00
Tax & Benefit Obligations Total	\$	276,534.41
TOTAL GROSS PAYROLL	\$ 5	352.778.37

TOTAL GROSS PAYROLL \$ 852,778.37

Finance Director

Mayor

I, the undersigned, do hereby certify under penalty of perjury that the materials have been furnished, the services rendered or the labor performed as described herein, that any advance payment is due and payable pursuant to a contract or is available as an option for full or partial fulfillment of a contractual obligation, and that the claim is a just, due and unpaid obligation against the City of Mercer Island, and that I am authorized to authenticate and certify to said claim.

I, the undersigned, do hereby certify that the City Council has reviewed the documentation supporting claims paid and approved all checks or warrants issued in payment of claims.



BUSINESS OF THE CITY COUNCIL CITY OF MERCER ISLAND

AB 5614 October 15, 2019 Consent Calendar

AGENDA BILL INFORMATION

TITLE:	AB 5614: HB 1406 Resolution No. 1568 - Shared Revenue for Affordable Housing	☐ Discussion Only☒ Action Needed:	
RECOMMENDED ACTION:	Declare intent to adopt legislation to authorize a sales and use tax for affordable housing and supportive services. ☐ Motion ☐ Ordinance ☐ Resolution		
DEPARTMENT OF:	Community Planning and Development Alison Van Gor	p, Deputy Director	
COUNCIL LIAISON:	n/a		
EXHIBITS:	Resolution No. 1568		
CITY COUNCIL PRIORITY:	1. Implement a Fiscal Sustainability Plan		
	AMOUNT OF EXPENDITURE \$ n/a		
	AMOUNT BUDGETED \$ n/a		
	APPROPRIATION REQUIRED \$ n/a		

SUMMARY

BACKGROUND

Approved in the 2019 legislative session, HB 1406 provides new resources for cities and counties for affordable housing and supportive services through a credit against the state share of local sales taxes. Staff presented information on the legislation to the Council at the September 17 meeting (see AB 5608).

In order to secure the ability to access these funds, cities are required to adopt a resolution of intent to implement the tax credit by January 28, 2020. If a city does not adopt a resolution of intent by the statutory deadline, the ability to access those funds is transferred to the county.

The maximum rate that the City may retain under the bill is 0.0073% of local sales. Approximate annual revenue is estimated to be \$36,000 based on the estimated sales in 2019. The credit expires 20-years after it is first implemented.

TIMELINE

Once the City adopts an ordinance implementing the tax, there will be a 30-day noticing period before the tax can go into effect. The tax will take effect on the first day of the month after the 30-day noticing period. Thus, if the implementing ordinance is adopted in November 2019, the tax would go into effect on January 1, 2020. Sales tax revenue from January 2020 will be remitted by retailers to the state Department of Revenue by February 25, 2020 and would be disbursed to the City at the end of March 2020.

ELIGIBLE EXPENDITURES

Cities may use funds collected from the tax credit for:

- Acquiring, rehabilitating, or constructing affordable housing;
- Operations and maintenance of new affordable or supportive housing facilities; and,
- For cities with populations below 100,000, funds may also be used for rental assistance.

The funding must be spent on projects or services that serve persons whose income is at or below 60% of the City's median income. Revenues from the tax may be pooled with other local governments or a public housing authority via interlocal agreements and may also be used to repay bonds issued to carry out projects authorized under the law.

USE OF REVENUES

If the tax goes into effect on January 1, 2020, it is expected to generate approximately \$36,000 in revenue to the city in 2020. The city is not required to designate how the funds generated by the tax will be used as a part of the adopting ordinance. Staff anticipates bringing a budget adjustment to the City Council related to use of the new tax revenue in the first quarter of 2020.

City Council can choose to use the new revenues to directly support affordable housing by contributing to the ARCH Housing Trust Fund ("HTF"), currently budgeted at \$50,000 in 2020. Alternatively, the Council can replace general fund dollars currently budgeted for the HTF, freeing up those funds for other purposes, such as the ARCH administrative budget increase that is anticipated in 2020 for expanded staffing.

In addition, City Council has the option to use the new revenue to support or expand rental assistance through the Family Assistance program in the Youth and Family Services Department. The City currently spends approximately \$18,000 to \$20,000 per year on rental assistance.

Beyond 2020, the City will need to budget for the use of revenues generated from the sales and use tax as a part of the 2021-2022 Biennial Budget process. The City will be required to report annually to the Department of Commerce on the collection and use of the revenue, documenting its proper use as required in HB 1406.

NEXT STEPS

City Council needs to adopt an ordinance to enact the sales and use tax by July 28, 2020. However, the sooner the ordinance is adopted, the earlier the City can begin collecting the new tax revenue. Staff recommend suspending the City Council Rules of Procedure requiring a second reading of an ordinance thereby providing for the Ordinance's adoption at the November 4, 2019 Special Meeting and allowing the tax to take effect on January 1, 2020. Staff will return in the first quarter of 2020 to discuss how revenue will be used.

RECOMMENDATION

Approve Resolution No. 1568 declaring the intent of the Council to adopt legislation to authorize a sales and use tax for affordable housing and supportive services.

CITY OF MERCER ISLAND RESOLUTION NO. 1568

A RESOLUTION OF THE CITY OF MERCER ISLAND DECLARING THE INTENT OF THE CITY COUNCIL TO ADOPT LEGISLATION TO AUTHORIZE A SALES AND USE TAX FOR AFFORDABLE AND SUPPORTIVE HOUSING.

WHEREAS, in the 2019 Regular Session, the Washington State Legislature approved, and the Governor signed, Substitute House Bill 1406 (Chapter 338, Laws of 2019) ("SHB 1406"); and

WHEREAS, SHB 1406 authorizes the governing body of a city or county to impose a local sales and use tax for the acquisition, construction or rehabilitation of affordable housing or facilities providing supportive housing, for the operations and maintenance costs of affordable or supportive housing, or, for providing rental assistance to tenants; and

WHEREAS, the tax will be credited against state sales taxes collected within the City and, therefore, will not result in higher sales and use taxes within the City and will represent an additional source of funding to address housing needs in the City; and

WHEREAS, the tax must be used to assist persons whose income is at or below sixty percent of the City median income; and

WHEREAS, the City Council has determined that imposing the sales and use tax program authorized by SHB 1406 to address the housing needs of the community will benefit its citizens; and

WHEREAS, to take advantage of this funding source, the City Council must pass a resolution of intent by January 31, 2020 and within twelve months of the effective date of SHB 1406, or July 28, 2020, must adopt legislation to authorize the maximum capacity of the tax; and

WHEREAS, this resolution constitutes the resolution of intent required by SHB 1406; and

WHEREAS, the City Council now desires to declare its intent to impose a local sales and use tax as authorized by SHB 1406 as set forth herein;

NOW, THEREFORE, BE IT RESOLVED BY THE CITY COUNCIL OF THE CITY OF MERCER ISLAND AS FOLLOWS:

- **Section 1. Resolution of Intent.** The City Council declares its intent to adopt legislation to authorize the maximum capacity of the sales and use tax authorized by SHB 1406 within one year of the effective date of SHB 1406, or by July 28, 2020.
- **Section 2. Further Authority; Ratification.** All City officials, their agents, and representatives are hereby authorized and directed to undertake all action necessary or desirable from time to time to carry out the terms of, and complete the actions contemplated by, this resolution. All acts taken pursuant to the authority of this resolution but prior to its effective date are hereby ratified.

Section 3. Severability. The provisions of this Resolution are declared separate and severable. The invalidity of any clause, sentence, paragraph, subdivision, section, or portion of this Resolution or the invalidity of the application thereof to any person or circumstance, shall not affect the

Section 4. Effective Date. This resolution shall take effect immediately upon its passage and adoption.

PASSED BY THE CITY COUNCIL OF THE CITY OF MERCER ISLAND, WASHINGTON AT ITS REGULAR MEETING ON THE 15TH DAY OF OCTOBER 2019.

	CITY OF MERCER ISLAND	
	Debbie Bertlin, Mayor	
ATTEST:		
Deborah A. Estrada, City Clerk		



BUSINESS OF THE CITY COUNCIL CITY OF MERCER ISLAND

AB 5617 October 15, 2019 Regular Business

AGENDA BILL INFORMATION

TITLE:	AB 5617: 2019 Comprehensive Plan Amendments (1st Reading)	☑ Discussion Only☐ Action Needed:	
RECOMMENDED	Receive presentation.	☐ Motion	
ACTION:		☐ Ordinance	
		☐ Resolution	
DEPARTMENT OF:	Community Planning and Development Evan Maxim, Di	rector	
COUNCIL LIAISON:	n/a		
EXHIBITS:	Draft Ordinance No. 19C-17 with Attachment "A"		
CITY COUNCIL PRIORITY:	3. Support the Leadership Team's Work Plan		
	AMOUNT OF EXPENDITURE \$ n/a		
	AMOUNT BUDGETED \$ n/a		
	APPROPRIATION REQUIRED \$ n/a		

SUMMARY

BACKGROUND

The City of Mercer Island may update the Mercer Island Comprehensive Plan, the document that provides policy direction for City codes, programs, and other work, once every year. In November of 2018, the City Council passed Resolution 1554 establishing the docket of Comprehensive Plan Amendments for 2019, identifying four amendment topics for review by the Planning Commission. The Planning Commission initiated their review of the four docketed amendments in February of 2019.

The Planning Commission began their review of the proposed Comprehensive Plan amendments include:

Item 1: Remove Town Center specific subarea designations from the Land Use Element

The figures establishing subarea designations within the Town Center Map also appears in Chapter 19.11
Mercer Island City Code "MICC", creating redundancy by having the same information in two documents. The subareas designations are distinct from the "Land Use Designation" and are a development regulation rather than a policy, making the MICC the appropriate location for this figure.

Item 2: Establish goals and policies to prevent and/or mitigate the impacts of climate change

This amendment creates two goals, and associated policies, that generally support activities currently underway to address and mitigate climate change. Aspirational policies supporting future action to reduce greenhouse gas emissions are also proposed. The proposed amendment revises the narrative of the Land Use, Utilities, and Capital Facilities Element in order to add relevant historical context.

<u>Item 3</u>: Placeholder for the development of goals and policies supporting economic development on Mercer Island

Land Use Goal 14 has been revised and an associated policy has been added in support of economic development on Mercer Island.

<u>Item 4</u>: Goals and policies supporting the review and possible establishment of multi-modal transportation level of service

Policies supporting the creation of multimodal levels of service, together with policies guiding service levels were added to the Transportation Element. Levels of service are currently established for automobile use within the Transportation Element, which help guide future infrastructure improvements. The addition of policies supporting other transportation modes—specifically pedestrian, bicycle, and transit—will facilitate and systematic approach to infrastructure improvements for these modes.

CRITERIA FOR APPROVAL

The decision to amend the Mercer Island Comprehensive Plan should be based on the criteria contained with the City's code. The first criterion requires amendments to be consistent with the Growth Management Act and countywide planning policies. Proposed amendment 1 would maintain land use policies consistent with the Growth Management Act and King County Countywide Planning Policies. Proposed amendments 2, 3, and 4 would advance planning goals of the Growth Management Act and are in consistent with existing King County Countywide Planning Policies.

The second criterion requires Comprehensive Plan amendments to either correct a technical error in the Comprehensive Plan or to address changing circumstances of the city. Proposed amendment 1 corrects the erroneous inclusion of a development regulation in the Comprehensive Plan, which is intended to be a policy document. Proposed amendments 2, 3, and 4 provide policy guidance for changing environmental, economic, and transportation needs affecting the community and Mercer Island.

PLANNING COMMISSION RECOMMENDATION

The Planning Commission held five public meetings between February and August of 2019 to review the draft amendments and held a public hearing on October 2, 2019. The Planning Commission considered public testimony throughout the review process, including all the written comment. Public comment generally expressed support for the amendments related to addressing climate change and establishing policies supporting multi-modal transportation and suggested specific strategies to implement policy direction. Some public comment expressed concerns about the aspirational nature and broad scope of some of the amendments.

Following the public hearing, the Planning Commission thoroughly reviewed the amendments and unanimously recommended approval (see Exhibit 1, Attachment "A"). The Planning Commission Chair, Tiffin Goodman, will formally present the Planning Commission's recommendation to City Council on October 15.

The Planning Commission recommended amendments were reviewed for internal consistency with the existing Comprehensive Plan and Mercer Island City Code, ensuring consistency between the amendments and these documents.

RECOMMENDATION

Set Ordinance 19C-17 for second reading and adoption on November 4, 2019 Consent Calendar.

CITY OF MERCER ISLAND ORDINANCE NO. 19C-17

AN ORDINANCE OF THE CITY OF MERCER ISLAND AMENDING THE MERCER ISLAND COMPREHENSIVE PLAN LAND USE ELEMENT, CAPITAL FACILITIES ELEMENT, AND TRANSPORTATION ELEMENT; PROVIDING FOR SEVERABILITY; AND ESTABLISHING AN EFFECTIVE DATE.

WHEREAS, in compliance with the Washington State Growth Management Act, chapter 36.70A RCW, the City of Mercer Island adopted a Comprehensive Plan in 1994 and has amended the plan on several occasions since that time; and

WHEREAS, in accordance with RCW 36.70A.130, an adopted Comprehensive Plan shall be subject to continuing evaluation and review; and

WHEREAS, the City sought community participation in the 2019 Citizen Comprehensive Plan Amendments by publishing notice through multiple channels, publicizing the opportunity for residents, business owners and interested parties to submit amendments to the Mercer Island Comprehensive Plan; and

WHEREAS, on November 20, 2018, the City Council passed Resolution No. 1554, which established a docket of four proposed Comprehensive Plan amendments for review in 2019; and

WHEREAS, pursuant to RCW 36.70A.130(2)(b), all proposals that were submitted were considered concurrently so the cumulative effect of the various proposals could be ascertained; and

WHEREAS, the City of Mercer Island has met all applicable public notice requirements for said Comprehensive Plan amendments consistent with chapter 19.15 MICC in effect at the time notice was given; and

WHEREAS, the Department of Commerce received notice of Mercer Island's proposed Comprehensive Plan amendments on August 20, 2019; and

WHEREAS, the City of Mercer Island issued SEPA Threshold Determinations (DNS) for the respective amendments on August 30, 2019; and

WHEREAS, the Planning Commission held the required public hearing on October 2, 2019 and recommended approval of the Comprehensive Plan Amendments; and

WHEREAS, the proposed amendments have been reviewed for internal consistency with the comprehensive plan and for consistency with the applicable review criteria in chapter 19.15 MICC; and

WHEREAS, the City Council considered the proposed Comprehensive Plan Amendments on October 15, 2019 (first reading) and November 4, 2019 (second reading);

NOW, THEREFORE, THE CITY COUNCIL OF THE CITY OF MERCER ISLAND, WASHINGTON, DO ORDAIN AS FOLLOWS:

Section 1. Adoption of Amendments.

The amendments to the Land Use, Capital Facilities, and Transportation Elements as set forth in Attachment "A" to this Ordinance are hereby adopted.

Section 2. Severability.

If any section, sentence, clause, or phrase of this Ordinance or any municipal code section amended hereby should be held to be invalid or unconstitutional by a court of competent jurisdiction, such invalidity or unconstitutionality shall not affect the validity of any other section, sentence, clause or phrase of this Ordinance or the amended code section.

Section 3. Effective Date.

This ordinance shall take effect five days after passage and publication in the official newspaper of the City.

ADOPTED BY THE CITY COUNCIL OF MERCER ISLAND, WASHINGTON AT ITS REGULAR MEETING ON THE 4^{TH} DAY OF NOVEMBER, 2019.

	CITY OF MERCER ISLAND
	Debbie Bertlin, Mayor
ATTEST:	APPROVED AS TO FORM:
Deborah A. Estrada, City Clerk	Bio Park, Interim City Attorney
Date of Publication:	

Draft comprehensive plan goals and policies Planning Commission Recommendation October 8, 2019

3 4

5

7

11

12

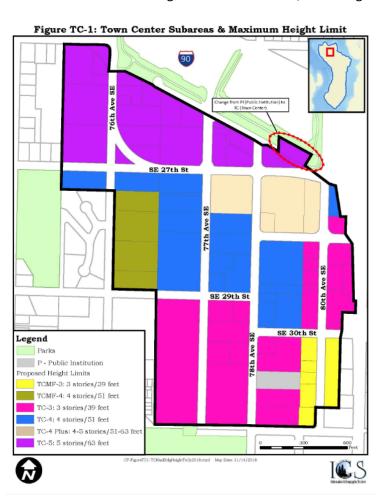
13

14

1

2

- Item No. 1: Remove Specific Town Center subarea designations from the Land Use
- 6 Element
 - Suggested Amendments:
- 8 Land Use Goal 3:
- Have a mixture of building types, styles and ages that reflects the evolution of the Town Center over
 time, with human-scaled buildings, varied height, set-backs and step-backs and attractive facades.
 - 3.1 Buildings taller than two stories may be permitted if appropriate public amenities and enhanced design features are provided.
 - 3.2 Locate taller buildings on the north end of the Town Center and step down building height through the center to lower heights on the south end, bordering Mercerdale Park. See Figure TC 1.

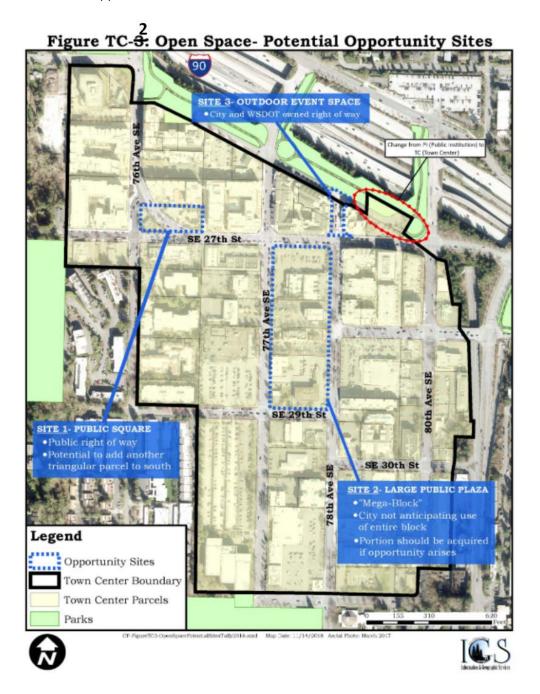


15

4.2 Retail street frontages (Figure TC-21) should be the area where the majority of retail activity is focused. Retail shops and restaurants should be the dominant use, with personal services also encouraged to a more limited extent. [...]

encouraged to a more limited extent. [...] Figure TC-2: Retail Use Required Adjacent to Street Frontages 76th Ave SE Change from PI (Public Institution) to IC (Town Center) SE 27th St 77th Ave SE 80th Ave SE SE 29th St SE 30th St 78th Ave SE Legend Retail Street Frontage Town Center Boundary Town Center Parcels Parks

12.3 Investigate potential locations and funding sources for the development (and acquisition if needed) of one or more significant public open space(s) that can function as an anchor for the Town Center's character and redevelopment. Identified "opportunity sites" are shown in Figure TC-3-2 and described below. These opportunity sites should not preclude the identification of other sites, should new opportunities or circumstances arise.



- 1 Item No. 2: Establish goals and policies to prevent and/or mitigate the impacts of climate
- 2 change
- 3 Land Use Element
- 4 I. Introduction [...]
- 5 The community strongly values environmental protection. As a result, local development regulations
- 6 have sought to safeguard land, water and the natural environment, balanced with private property
- 7 rights. To reflect community priorities, development regulations also attempt to balance views and tree
- 8 conservation.

9 Town Center

- 10 For many years, Mercer Island citizens have been concerned about the future of the community's
- downtown. Past business district revitalization initiatives (e.g. Project Renaissance in 1990) strove to
- 12 overcome the effects of "under-capitalization" in the Town Center. These efforts sought to support and
- 13 revitalize downtown commercial/retail businesses and devised a number of recommendations for future
- 14 Town Center redevelopment. Growing out of previous planning efforts, a renewed interest in Town
- 15 Center revitalization emerged in 1992 -- one looking to turn the 33-year-old downtown into the vital
- 16 economic and social center of the community.[...]

17 Sustainability

- 18 Mercer Island has a proud tradition of accomplishment toward sustainability. One of the earliest efforts
- 19 was the formation of the Committee to Save the Earth by high school students in the early 1970s.
- 20 Through the students' fundraising, the construction and opening of the Mercer Island Recycling Center
- 21 was realized in 1975. The self-supported Center was well-patronized by Islanders and, during its many
- 22 years of operation, it prevented millions of pounds of recyclable materials from ending up in the landfill
- while contributing to the development of a sustainability ethic on Mercer Island.
- 24 <u>Numerous community groups have contributed to sustainability accomplishments in the ensuing years,</u>
- and many are still active. Sustainable Mercer Island (SMI), has helped organize and publicize solarize
- 26 campaigns, among other contributions. SMI participants are also independently involved in youth
- 27 environmental education, public outreach, advocating for bicycle and pedestrian facilities, and many
- other activities. Some are doing research and many are volunteering with national and local
- 29 <u>organizations working to solve the climate crisis. One volunteer leads the very successful Green Schools</u>
- program for the Mercer Island School District, supported by King County Department of Natural
- 31 Resources and Parks. It fosters waste reduction, recycling, and conservation by students and schools.
- 32 <u>IslandVision</u>, a non-profit organization, encourages and supports sustainable practices on Mercer Island.
- 33 <u>It provided to the City, in 2018, a technical analysis of GHG sources on Mercer Island and recommended</u>
- 34 <u>strategies to reduces GHG emissions.</u>
- 35 In 2012, the City convened a Sustainability Policy Taskforce, a City/community partnership, to
- 36 recommend sustainability policies to the City. The Council adopted its recommendations including
- 37 <u>dedicated staffing, incorporation of recommendations into City planning documents, development of a</u>

- 1 Sustainability Plan, and legislative actions to foster sustainability. The Sustainability Manager was hired
- 2 <u>in 2013.</u>
- 3 In 2006, a grassroots effort of Island citizens led the City to modify the vision statement in its
- 4 comprehensive plan to include language embracing general sustainability, and in May 2007 the Council
- 5 committed to a sustainability work program as well as a specific climate goal of reducing greenhouse gas
- 6 emissions by 80% from 2007 levels by 2050, which was consistent with King County and Washington
- 7 State targets. Later in 2007, the Council set an interim emissions reduction goal (often called a
- 8 "milepost") for City operations of 5% by 2012.
- 9 From 2010 to 20149, with the entire community's sustainability in mind, the City has implemented a
- 10 wide range of outreach programs, efficiency campaigns, alternative energy initiatives, land-use
- 11 guidelines, and other natural resource management measures designed to minimize the overall impacts
- 12 generated by Island residents, for the benefit of future generations. Due to the 20-year horizon
- 13 envisioned by this comprehensive plan, it is especially appropriate to include measures that address the
- 14 long-term actions needed to reduce greenhouse gas emissions, ideally in collaboration with other local
- 15 governments. Actions that the City will take in the management of its own facilities and operations are
- 16 addressed in the Capital Facilities Element of this plan. In 2018, the City continued to promote and
- support sustainable development, through the development of green building goals and policies for all
- 18 residential development.
- 19 Beginning in 2018, the City assessed the City's strengths and weaknesses in supporting sustainability
- 20 using the STAR Communities framework. Information from this assessment, along with the measures
- 21 discussed above, and others under consideration, will be identified in more detail in a rolling 6-year
- 22 Sustainability Plan, to be adopted in 2019, which will guide the City's internal and external actions while
- 23 taking into account the interrelated issues of climate change, population change, land use, public
- 24 infrastructure, transportation choices, natural resources management, equitable services and
- 25 accessibility, arts and community, public health and safety, human services, and economic development.
- 26 Climate Change
- 27 Climate change has far-reaching and fundamental consequences for our economy, environment, public
- 28 health, and safety. Cities have a vital role in mitigating and adapting to climate change both individually
- 29 and by working collaboratively with other local governments. Current science indicates that to avoid the
- worst impacts of global warming we need to reduce global greenhouse gas (GHG) emissions sharply.
- 31 In 2008, the City created a Climate Action Task Force which was charged with developing a climate
- 32 action plan for the City and Community. The resulting plan called for tracking emissions and the
- 33 formation of a City/community partnership which was called the Green Ribbon Commission. It was
- 34 tasked with identifying strategies to reduce GHG emissions. Notable outcomes were the successful
- 35 promotion of Puget Sound Energy's Green Power Program, which generated funds to cover the cost of
- 36 the solar array the City installed at the Community Center, and the 22 Ways emissions reduction
- 37 <u>campaign.</u>

- 1 Leap for Green Sustainability Fair spearheaded by IslandVision and co-developed with the City is a vital
- 2 instrument to educate and encourage engagement in sustainability. In addition to food and
- 3 <u>entertainment, the fair offers activities for kids and adults, demonstrations and displays of</u>
- 4 environmentally friendly ways of living, sustainability vendors, and more. The fair was not held in 2019
- 5 <u>due to budget constraints.</u>
- 6 In 2013, the City was recognized by the EPA as a Green Power Community of the Year for its Green
- 7 Power sign up campaign and for its commitment to local solar power generation. It was awarded Sol
- 8 Smart Gold Designation from the Department of Energy in January 2018 for removing obstacles to solar
- 9 <u>development. The City offers same-day permitting for most solar installations. The City has installed</u>
- 10 <u>electric vehicle charging stations, banned plastic bags, and successfully piloted bike share and ride</u>
- 11 hailing services among many other actions.
- 12 <u>The Capital Facilities Element includes a summary of the City's actions to reduce its own carbon</u>
- 13 <u>footprint</u>.
- 14 King County and cities formed the innovative King County-Cities Climate Collaboration (K4C) in 2014 to
- 15 coordinate and enhance local government climate efforts. They have charted opportunities for joint
- action to reduce GHG emissions and accelerate progress toward a clean and sustainable future. Mercer
- 17 Island is a member of K4C and seeks opportunities to partner on outreach to decision-makers and the
- 18 public, adopt consistent standards and strategies, share solutions, and cooperate on seeking funding
- resources. In 2016, Mercer Island, along with King County and other partners in K4C was recognized
- with a national Climate Leadership Award from EPA. In 2013, the City was recognized by the EPA as a
- 21 Green Power Community of the Year for its very successful Green Power sign up campaign for residents
- and for its commitment to local solar power generation.
- 23 As of January 2018 there were 184 known solar installations, higher per capita than any other Eastside
- 24 City. The City offers same day permitting for most solar installations and most require only an electrical
- 25 permit.
- The City has been active in reducing its own carbon footprint by reducing fleet emissions and energy use
- 27 in facilities and lighting, and by minimizing and managing waste more sustainably. The City has installed
- 28 electric vehicle charging stations, banned plastic bags, and successfully piloted bike share and ride
- 29 hailing services among many other actions. In 2017, the City confirmed a major commitment to clean
- 30 power by announcing its contract with Puget Sound Energy for 2019 through 2039, in which it will buy
- 31 20 years of clean wind power to replace its current mix of electricity, covering its annual municipal usage
- 32 of three million kilowatt-hours.
- 33 Community GHG emissions have been inventoried and reported to K4C and the public when possible.
- 34 From 2016 through 2019, staff was not able to complete this task. The major sources of GHG on Mercer
- 35 <u>Island have been found to be passenger car travel (estimated at 40% of total) and building energy</u>
- 36 consumption (48% residential plus commercial).

1	With many good efforts completed and underway, it is necessary to take further action in order to meet
2	GHG reduction targets, both in our households and in our community.
3	
4	Goal 28: Reduce community-wide greenhouse gas emissions
5	28.1 Collaborate with King County and cities as a member of the King County-Cities Climate
6	Collaboration (K4C) to increase the efficiency of efforts to reduce GHG emissions.
_	20.2 Positive to the first order to the first to MAC and the conditions of the condit
7 8	28.2 Dedicate staff to represent the City in K4C and to coordinate City programs and actions to mitigate climate change.
0	<u>climate change.</u>
9	28.3 Update and adopt Mercer Island GHG reduction targets consistent with K4C, as amended.
10	28.4 Prioritize for implementation those K4C-recommended strategies that are relevant and feasible for
11	Mercer Island.
12	29 E Support appual reporting of Morsey Island CHC emissions to MAC and the public
12	28.5 Support annual reporting of Mercer Island GHG emissions to K4C and the public.
13	28.6 Engage individuals, community organizations, and businesses in a collaborative effort to mitigate
14	<u>climate change.</u>
15	28.7 Provide public outreach and information to citizens about how they can mitigate and respond to
16	climate changes.
17	28.8 GHG reduction strategies should be evaluated and used to set a priority for actions. Community
18	acceptance and legal requirements should be considered.
19	28.9 Consider for early action the reduction of emissions from passenger vehicles.
20	a) Work with the community to develop zero-greenhouse gas emitting transportation option
21	for traveling intra-Island to or from community connection points. These options should be
22	popular enough in use to substantially reduce aggregate GHG emissions from passenger
23	vehicles. The program should be in place by 2023 when light rail arrives.
24	b) Promote electric vehicles.
25	28.10 Consider for early action the reduction of energy use in in buildings.
26	a) Determine the best methods to promote a transition from natural gas to electricity for the
27	energy needs of new buildings and retrofit of existing buildings as the regional source of
28	power moves entirely away from fossil fuels.
29	b) Encourage and provide incentives for energy-saving retrofits of existing homes and
30	buildings, in partnership with Puget Sound Energy and other organizations.
31	c) Determine the best methods to promote the use of construction materials that embody the
32	least carbon feasible in manufacture and use. Consider building code changes, as necessary,
33	to accommodate this transition.

1	 d) Consider adopting a local building energy-benchmarking and disclosure ordinance.
2	e) Support green power community challenges and other programs to reduce building energy
3	use.
4	28.11 Promote renewable power generation in the community.
5	a) Support campaigns to install solar energy and other power generation methods.
6	b) Continue to offer streamlined renewable energy installation permitting, when possible,
7	incentives, and other means to encourage power generation.
8	c) Consider building code changes, as necessary, to accommodate community renewable
9	power generation.
10	28.12 Focus future land development where utility and transportation investments have been made and
11	encourage land use patterns to be carbon efficient.
12	28.13 Strive to increase carbon sequestration and resilience to urban heat island effects by expanding
13	tree canopy and vegetation cover. Consider the use of cool roofs and pavements (reflective, for
14	example), reduced pavement widths, green roofs, and other potentially useful strategies.
17	example), reduced pavement widths, green roots, and other potentially ascrar strategies.
15	28.14 Consider development of an Urban Forest Management Plan to assess canopy cover, set goals, and
16	establish implementation strategies.
17	28.15 Encourage residents using fossil fuels, such as home heating oil, to convert to clean and renewable
18	energy sources.
40	
19	Goal 29: Develop a Climate Action Plan.
20	Consider development of a Climate Action Plan including the following components:
21	 A summary of City actions to date;
22	 A broad examination of actions to reduce greenhouse gas emissions;
23	• Re-evaluation of the recommendations from the 2012 Sustainability Policy Recommendations
24	Report;
25	 Provisions to monitor progress of implementation; and
26	 Provisions to update the plan in response to changing conditions and new opportunities.
27	
28	Goal 30: Adapt to climate change.
29	Place the highest priority on mitigating climate change but respond to indications of impacts in the
30	community that may require an adaptive response.
31	[]
32	Utility Element
33	Solid Waste Policies

1	5.1 All new construction, with the exception of single-family homes, shall be required to provide
2	adequate space for on-site storage and collection of recyclables pursuant to Ordinance A-99.

- 5.2 The City shall actively promote and support recycling, composting and waste reduction techniques
 among the single-family, multi-family and commercial sectors with the aim of meeting or exceeding
 King County diversion goals.
- 5.3 The City shall, whenever practical, provide convenient opportunities for residents to recycle appliances, tires, bulky yard debris and other hard-to-recycle materials.
- 5.4 The City shall actively promote and support the proper handling and disposal of hazardous waste produced by households and businesses. The use of alternate products that are less hazardous or produce less waste shall be encouraged.
- 5.5 City departments and facilities shall actively participate in waste reduction and recycling programs.
- 5.6 All hazardous waste generated by City departments and facilities shall be handled and disposed of in accordance with applicable county, state, regional and federal regulations.
- 5.7 The City shall actively enforce the Solid Waste Code and other ordinances and regulations that prohibit the illegal dumping of yard debris and other types of waste.
- 5.8 The City shall play an active role in regional solid waste planning, with the goal of promotinguniform regional approaches to solid waste management.
- 5.9 The City shall actively promote and support the recycling, re-use or composting of construction,demolition and land-clearing debris wherever feasible.
- 20 [...]
- 21 Capital Facilities Element
- 22 I. Introduction [...]
- 23 In 2012, activities were expanded further with the hiring of the City's first dedicated Sustainability
- 24 Manager, who designs, implements, and then oversees much of the internal sustainability project work.
- 25 In addition, the Mayor and Council have increasingly addressed or supported specific regional and state-
- 26 level climate commitments or legislation.
- 27 In 2017, the City confirmed a major commitment to clean power by announcing its contract with Puget
- 28 Sound Energy for 2019 through 2039, in which it will buy 20 years of clean wind power to replace its
- 29 current mix of electricity, covering its annual municipal usage of three million kilowatt hours.
- 30 Due to the 20-year horizon envisioned by this comprehensive plan, it is especially appropriate to include
- 31 internal measures that address the long-term actions needed to reduce greenhouse gas emissions,
- 32 ideally in collaboration with other local governments. Actions that the City will implement with the
- 33 entire community's sustainability in mind are addressed in the Land Use Element of this plan. Various
- 34 City Departments, such as Parks and Recreation and Maintenance, prepare functional plans that directly
- 35 implement some sustainability programs.

- 1 These Capital Facilities measures, and others under consideration, are identified in more detail in a
- 2 rolling 6 year Sustainability Plan, to be adopted in 2016, which will guide the City's internal and external
- 3 actions while taking into account the interrelated issues of climate change, population change, land use,
- 4 public infrastructure, natural resources management, quality of life, public health, and economic
- 5 development.
- 6 V. Capital Facilities Goals and Policies [...]
- 1.20 City operations should be optimized to minimize carbon footprint impacts, especially with respect to energy consumption and waste reduction. New Capital Facilities should incorporate and encourage the sustainable stewardship of the natural environment, and consider the benefit of creating cutting-edge, demonstration projects, and favor options that have the lowest feasible carbon footprint and greatest carbon sequestration potential. The adoption of greenhouse gas emission reduction targets recommended by King County-Cities Climate Collaboration should be considered.
- 1.21 City procurement should include consideration of total lifecycle costs, recycled content, and other
 common measures of product sustainability.
 - 1.22 Current City facilities are operated in an energy-efficient manner, and opportunities for improvement are implemented when feasible. New City facilities should explore meeting public and private-sector sustainable building certification standards, such as the 'BuiltGreen' system and the Leadership in Energy and Environmental Design (LEED) system.
- 1.23 Parks & Open Space <u>Capital Facilities</u> <u>Identify measures to reduce carbon footprint and GHG</u>
 emissions when planning projects, choosing options with the lowest feasible carbon footprint and
 greatest carbon sequestration potential. Implement sustainability measures identified within the
 City's Parks and Recreation Management Plan, including special attention to direct sustainability
 measures, such as tree retention, preference for native vegetation and habitat creation, minimized
 use of chemicals, and reductions in energy and fuel use.

26

16

17

18

19

	Land Use Element GOAL 14:
	development on Mercer Island
1	Item No.3: Placeholder for the development of goals and policies supporting economic

- 5 <u>Support the continued Continue to encourage vitality through the support of e</u>conomic development of
- 6 Mercer Island, particularly activities in the Town Center.
- 7 14.1 Establish the Town Center as an active and attractive commercial node, including the use of gateways, wayfinding and signage, and links to transit.
- 9 14.2 Maintain a diversity of downtown land uses.
- 14.3 Support economic growth that accommodates Mercer Island's share of the regional employment
 growth target of 1,228 new jobs from 2006-2035, by maintaining adequate zoning capacity,
 infrastructure, and supportive economic development policies.
- 14.4 Investigate formation of a business improvement area (BIA), or other mechanism authorized by state law, to help promote Island businesses, to support Town Center activities, and to finance improvements and amenities. Identify a staff person who will help coordinate economic development activities.
- 14.5 Support public and private investment in existing properties, infrastructure, and marketing to help
 maintain longstanding businesses and attract new ones.
- 19 14.6 Create a healthy economic environment where Town Center businesses can serve the needs of Mercer Island residents as well as draw upon broader retail and commercial market areas.
- 21 14.7 Engage residents, community organizations, and businesses in a collaborative effort to establish a
 22 strategy for Mercer Island economic development.

- Item No. 4: Goals and policies supporting the review and possible establishment of multi-1 2 modal transportation level of service 3 Transportation Element 4 II. Transportation Goals and Policies 5 Goal 7: Provide a safe, convenient and reliable transportation system for Mercer Island. 6 7.1 Include in the City's roadway design standards, requirements for facilities to safely accommodate 7 travel by all travel modes. 8 7.2 Provide a safe transportation system through maintenance and upkeep of transportation facilities. 9 7.3 Monitor the condition and performance of the transportation system to compare growth projections 10 with actual conditions, assess the adequacy of transportation facilities and services, and to identify 11 locations where improvements may become necessary. 12 7.4 Monitor traffic collisions, citizen input/complaints, traffic violations, and traffic volumes to identify 13 and prioritize locations for safety improvements. 14 7.5 Where a need is demonstrated, consider signage, traffic controls, or other strategies to improve the 15 safety of pedestrian crossings. 16 7.6 Verify the policies, criteria and a process to determine when, and under what conditions, private 17 roads and privately maintained roads in the public right of way should be accepted for public 18 maintenance and improvement. 19 7.7 Coordinate with local and regional emergency services to develop priority transportation corridors 20 and develop coordinated strategies to protect and recover from disaster. 21 7.8 Strive to create a complete, connected active transportation system allowing direct and safe access 22 for active transportation modes. 23 7.9 New or remodeled public institution, commercial mixed use and multifamily facilities should have 24 sufficient storage for bicycles and other active transportation modes. 25 [...] 26 27 Goal 10: Maintain acceptable levels of service for transportation facilities and services on Mercer Island. 28 10.1 The City of Mercer Island Level of Service (LOS) at arterial street intersections shall be a minimum 29 of "C" within and adjacent to the Town Center and "D" for all other intersections. 30 10.2 Use the level of service standard to evaluate the performance of the transportation system and
 - 10.3 Implement the following strategy when vehicle capacity or funding is insufficient to maintain the LOS standard: (1) seek additional funding for capacity improvements, (2) explore alternative,

the movement of people and provide alternatives to driving alone.

guide future system improvements and funding. Emphasize projects and programs that focus on

31

32

33 34

1 2 3 4	lower-cost methods to meet level-of-service standards (e.g., transportation demand management program, bicycle corridor development or other strategies), (3) reduce the types or size of development, (4) restrict development approval, and (5) reevaluate the level of service standard to determine how it might be adjusted to meet land use objectives.		
5 6	10.4 Ensure that the City's level of service policies are linked to the land use vision and comply with concurrency requirements.		
7 8	10.5 Revise the Transportation Element if the Land Use and/or Capital Facilities Element of the Comprehensive Plan are changed to maintain a balanced and consistent plan.		
9 10			
11	[]		
12 13	, , , , , , , , , , , , , , , , , , , ,		
14 15	12.1 Maximize the safety and functionality of the bicycle system by enhancing road shoulders, which are to be distinguished from designated bicycle lanes.		
16 17 18	12.2 Implement the Pedestrian and Bicycle Facilities Plan to meet existing and anticipated needs for non-motorized transportation. This Plan should be coordinated with other transportation planning efforts and periodically updated.		
19 20	12.3 Study opportunities for use of innovative methods for pedestrians crossing streets, including use of colored and textured pavements within the City.		
21 22	12.4 Strive to build community through the in-person interactions facilitated by active transportation at community connection points (schools, library, community centers, bikeshare hubs, etc.)		
23 24 25	12.5 Areas near schools and commercial areas should have higher levels of service for pedestrians, bicycles, and transit.		



BUSINESS OF THE CITY COUNCIL CITY OF MERCER ISLAND

AB 5619 October 15, 2019 Regular Business

AGENDA BILL INFORMATION

TITLE:	AB 5619: Draft 2020 Legislative Priorities	☑ Discussion Only☐ Action Needed:	
RECOMMENDED	Review draft 2020 State Legislative Priorities and provide	☐ Motion	
ACTION:	direction to staff.	☐ Ordinance	
		☐ Resolution	
DEPARTMENT OF:	City Manager Ali Spietz, Assistant to the City Manager		
COUNCIL LIAISON:	n/a		
EXHIBITS:	 Draft City of Mercer Island 2020 State Legislative Priorities Association of Washington Cities 2020 Legislative Priorities Sound Cities Association 2020 Legislative Agenda Discussion Memo City of Mercer Island 2019 State Legislative Priorities 		
CITY COUNCIL PRIORITY:	COUNCIL PRIORITY: n/a		
	AMOUNT OF EXPENDITURE \$ n/a		
	AMOUNT BUDGETED \$ n/a		

SUMMARY

The Legislative Priorities serves as a guide for 2020 work with area legislators. The adopted Legislative Priorities allow the City to respond quickly and efficiently to issues of interest that arise in Olympia during the Washington State Legislative Sessions. This also allows the Mayor, Council, and staff to respond to requests for endorsement letters and other opportunities to advocate for the City's Legislative Priorities.

\$ n/a

APPROPRIATION REQUIRED

2020 STATE LEGISLATIVE SESSION

The 2020 Washington State Legislative Regular Session will begin on January 13, 2020 and is scheduled to end on or by March 13, 2020. The Legislature works within the framework of a two-year cycle.

The entire 2019-2020 Session is considered the 64th Session of the Legislature and consists of at least two regular sessions. The "long" session will be held in 2019 (105 days), and the "short" session will be held in 2020 (60 days). There could also be any number of special sessions called by the Governor during each two-year cycle, none of which can last longer than 30 days.

PROPOSED MERCER ISLAND 2020 LEGISLATIVE PRIORITIES

The draft 2020 State Legislative Priorities for the Council to discuss at the meeting (see Exhibit 1), which have been updated to reflect current conditions, interests, and goals of the City Council, are as follows:

- 1. Transportation Funding
- 2. Sustainable Local Funding
- 3. Maintaining Local Control
- 4. Protecting Our Health
- 5. Preserving and Protecting the Environment

Attached for the Council's reference are Association of Washington Cities' 2020 Legislative Priorities (Exhibit 2) and the Sound Cities Association's Public Issues Committee's memo regarding the development of their 2020 Legislative Agenda (Exhibit 3). The Eastside Transportation Partnership and the King County-Cities Climate Collaboration's (K4C) have not yet developed their 2020 priorities.

2019 LEGISLATIVE SUCCESSES

For comparison, the City's priorities for the 2019 are attached as Exhibit 4. Below are a few of the successes the City has with its legislative priorities:

- Aubrey Davis Park Trail Upgrade Project: \$500,000 state grant in the 2019-2021 Capital Budget to
 help fund the trail upgrade project as part of King County Wastewater Division's North Mercer Sewer
 Interceptor project.
- EHB 1074: Increasing the Minimum Legal Age of Sale of Tobacco and Vapor Products to 21
- ESSB 5160: Concerning property tax exemptions for service-connected disabled veterans and senior citizens.
- EHB 1219: Providing cities and counties authority to use real estate excise taxes to support affordable housing and homelessness projects.
- <u>E2SSB 5116</u>: Supporting Washington's clean energy economy and transitioning to a clean, affordable, and reliable energy future.

NEXT STEPS

Following Council's feedback on the draft priorities, staff will prepare the final version for adoption on November 4. Due to the Council's schedule this fall, a meeting with the 41st Delegation has not been scheduled; however, staff will ensure the final priorities are communicated to the legislators and their staff. The final priorities will also be sent to the Association of Washington Cities and the Sound Cities Association.

RECOMMENDATION

Review the draft 2020 State Legislative Priorities and provide comments and direction to staff for final review and adoption at the November 4, 2019 City Council meeting.



CITY OF MERCER ISLAND 2020 STATE LEGISLATIVE PRIORITIES

The City of Mercer Island supports the following legislative priorities for 2020:

1. TRANSPORTATION FUNDING

The Puget Sound Region needs funding for transportation projects to reduce congestion, enhance traffic safety, and increase mobility. We support policies and legislation that:

- a. Pursues a comprehensive transportation bill or grants that provide new resources and options for local government actions;
- b. Engages regional groups (e.g. SCA) with the development of any statewide transportation package; and
- c. Delivers solutions to relieve congestion on I-90 and I-405.

2. SUSTAINABLE LOCAL FUNDING

Stable tax revenues for local government are essential for providing quality, predictable services to the public. City revenue streams are limited and not structured to keep-up with rising costs. We support legislation to:

- a. Preserve city fiscal health with secure funding sources such as replacing the annual 1% cap on property tax revenues with a growth limit whose maximum is inflation plus the rate of population growth and removing restrictions on REET revenues;
- b. Retain State-shared revenues and curtail unfunded mandates; and
- c. Identify funding source for emergency response and disaster recovery.

3. MAINTAINING LOCAL CONTROL

Preserve local control around local land use planning (e.g. implementation of GMA-related items, housing, concurrency, etc.) by:

- a. Extending the timeline/grant cycle for HB 1923 to include another round in 2020;
- b. Extending the timeline for approving a "Qualifying Local Tax" under HB 1406 so that cities can choose to put a levy on the ballot after enacting the tax; and
- c. Identifying funding options for long range planning work related to GMA major updates.

4. PROTECTING OUR HEALTH

The health of our community is tied to our residents' individual health. We encourage legislation that:

- a. Supports mental health counseling and social emotional learning in all schools; and
- b. Continue to pursue new resources and policies to increase affordable housing both at the state and local level.

5. PRESERVING AND PROTECTING THE ENVIRONMENT

It is essential to preserve and protect the environment today and for future generations. We encourage legislation and partnerships that support progressive clean energy, climate protection, or other environmental health measures to achieve the following:

- a. A statewide price on carbon pollution that reinvests a substantial share of revenues into efforts to reduce greenhouse gas emissions;
- b. Reduce transportation-related greenhouse gas emissions by supporting access to public transit, fleet electrification, commute reduction programs, and cleaner fuel standards;
- c. Support an accelerated timeline to retire fossil fuel energy supplies from Puget Sound Energy's portfolio, maximizing replacement with new renewable energy sources;
- d. Expand incentives for distributed solar energy generation; and
- e. Strengthen Washington State Energy Code encouraging "net-zero emissions" buildings.

2020 Legislativ tem 6. Priorities

Adopt a comprehensive set of transportation policies that provide robust new resources and local options

Cities are responsible for a significant share of the statewide transportation system and fund most of that responsibility out of local tax dollars. Cities struggle to meet the \$1 billion gap in transportation maintenance and preservation costs. To meet these ever-expanding needs, the state must maintain existing and create new transportation-specific revenue options for cities. The state must also develop a statewide transportation package that includes increased resources for city transportation needs.



Fully fund the Public Works Trust Fund (PWTF)

The Public Works Trust Fund is a crucial funding partner in our efforts to provide the necessary infrastructure for our communities. We seek full funding for the program and ask the state to protect the current stream of loan repayments

and uphold the 2% state share of REET dedicated to the account. Additionally, we look to strengthen the program by ending the ongoing revenue diversions as soon as possible.



Create a tax increment financing (TIF) option for cities

Washington's cities need economic development tools that help maintain, expand, and modernize local infrastructure to spur local private sector

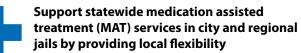
investment. By investing in TIF, the Legislature can partner with cities to advance our shared goals of building a robust and diverse economy for communities around the state. For maximum impact, cities need access to both property-tax and sales-tax based TIF programs.



Preserve city fiscal health with secure funding sources

Cities need revenue authority and flexibility to keep up with community growth and

increasing service needs. State investment in shared revenue distributions is instrumental to support essential city programs and services. Responsive revenue options allow local elected officials to make the best community-based decisions about how to keep up with growth and the increasing costs of providing basic services like public safety and transportation. Arbitrary restrictions on local revenue decisions unnecessarily hurt residents by limiting critical local services.



Cities are experiencing the consequences of an overwhelmed state behavioral health system. While the state has made investments to address some of the challenges, more help is needed. Local jails have increasingly been called to action to address opioid use disorder and provide treatment. However, the costs are overwhelming city criminal justice budgets across the state. City jails need additional state support to access MAT services to save lives and reduce recidivism.



Advance a watershed-based strategic plan to address local fish-blocking culverts along with state culverts

Cities need the state to adopt a broader vision to create a comprehensive response that funds local barrier corrections and provides actual

habitat access for fish. Cities recognize that the state is facing a \$4 billion price tag to fix fish-blocking culverts that the U.S. Supreme Court has found to impinge on tribal treaty rights to fish harvests. Cities also own 1,300 barriers in the same streams, and similarly have no identified revenues to pay for needed corrections. A statewide approach is the only way to achieve meaningful salmon and orca recovery.



Our communities continue to face a housing crisis and need state support to incentivize housing options. The Legislature can help by proactively supporting cities' voluntary adoption of more effective ADU ordinances and providing additional councilmanic tax authority for housing. Cities need enhanced tools to attract and preserve multifamily development, like changing the multifamily tax exemption program to open it to smaller cities, extending the tax exemption for continued affordability guarantees, and expanding the ability to preserve existing affordable housing.



Candice Bock

Government Relations Director candiceb@awcnet.org • 360.753.4137

AB 5619 | Exhibit 2 | Page 4





Item 10:

SCA 2020 Legislative Agenda

DISCUSSION

SCA Staff Contact

Brian Parry, SCA Senior Policy Analyst, brian@soundcities.org, 206-499-4159

SCA Legislative Committee Members

Mayor Leanne Guier, Pacific, Chair; Mayor David Baker, Kenmore; Mayor Dana Ralph, Kent; Mayor Amy Ockerlander, Duvall; Deputy Mayor Catherine Stanford, Lake Forest Park

Discussion

The SCA Legislative Committee will meet on September 13 to begin developing a SCA 2020 Legislative Agenda to recommend to PIC. At future meetings, PIC will review the recommendations of the Legislative Committee and recommend the proposed Legislative Agenda to the SCA Board, by whom it may be formally adopted.

At PIC in September, members will review SCA priorities from the 2019 legislative session, initial legislative priorities being developed by the Association of Washington Cities, and provide input on priorities for consideration by the SCA Legislative Committee. PIC members are encouraged to provide information on any work that has already begun in your city to identify priorities for 2020 and to provide input for the SCA Legislative Committee to consider as it develops recommendations for the full PIC.

Background

The SCA 2019 Legislative Agenda (<u>Attachment A</u>) focused on legislative requests in three priority issue areas: Address the Affordable Housing and Homelessness Crisis; Invest in Transportation Infrastructure and Mobility; and, Provide Tools for Cities to Address Other Critical Local Priorities. As noted in the final SCA Legislative Report following the end of the 2019 session (<u>Attachment B</u>), the legislature did not significantly increase revenue tools for to address local transportation needs; however, significant legislation was approved reflecting SCA priorities for affordable housing, state-shared revenues, and other priorities.

The SCA Legislative Committee will meet on September 13 to begin developing the SCA 2020 Legislative Agenda to recommend to PIC. At a future meeting, PIC will review the recommendations of the Legislative Committee and recommend the proposed Legislative Agenda to the SCA Board, by whom it may be formally adopted.

In prior years, PIC has sought to develop a legislative agenda that is largely consistent with that of the Association of Washington Cities, but with a focus on issues that are unique or particularly important to SCA cities. As part of this discussion item, PIC will be joined by AWC

staff who will provide an update on potential 2020 legislative priorities under consideration by the association. Some of the issue areas under consideration by AWC's Legislative Priorities Committee include:

- Support a comprehensive city transportation bill that provides new resources and options (a recent <u>interview</u> in the *Seattle Times* with Senate Transportation Chair Steve Hobbs indicates there will be continued discussion of a transportation package in 2020);
- Support efforts to fully fund the Public Works Trust Fund;
- Support the creation of tax increment financing options for cities;
- Preserve city fiscal health with secure funding sources and flexibility to meet the growing and evolving needs of their communities;
- Oppose across the board COLA increases to PERS 1 that would further increase unfunded liability in the plan;
- Oppose transfers of funds out of the LEOFF 2 account;
- Support state funding for medication assisted treatment in city and regional jails to address the ongoing opioid crisis;
- Increase capacity to provide community courts;
- Oppose efforts to weaken local law enforcement authority to use drug and property forfeiture and seizure authority for certain crimes and drug offenses;
- Continue to support new resources and polices to increase affordable housing at the state and local level (including voluntary adoption of ADU ordinances, expanding eligibility to implement the multifamily tax exemption; and, providing optional local funding tools);
- Continue to support a watershed-based approach to address local fish-blocking culverts; and.
- Support reforms to the Residential Landlord Tenant Act to require "just cause" before eviction or termination of tenancy.

At the SCA Networking Dinner in May, legislators who participated in a panel discussion stressed the importance of working early prior to the beginning of the legislative session to set priorities and educate members about city priorities. SCA cities are encouraged to schedule meetings with local legislators at your earliest opportunity.

Next Steps

The SCA Legislative Committee will meet beginning on September 13 to start developing recommendations for the SCA 2020 Legislative Agenda. At future meetings, PIC will review the recommendations of the Legislative Committee and recommend the proposed Legislative Agenda to the SCA Board, by whom it may be formally adopted. Questions or feedback can be provided to SCA Senior Policy Analyst Brian Parry at brian@soundcities.org or 206-499-4159.

SCA 2019 Legislative Agenda

Address the Affordable Housing and Homelessness Crisis

The state and cities must partner to preserve and increase the supply of affordable housing as, well as address behavioral health needs and other root causes of homelessness. Sound Cities Association urges the Legislature to:

- Take steps to preserve and increase the supply of affordable housing, including:
 - Continued investment and expansion of the Housing Trust Fund
 - Expand pathways to homeownership, including reforming condominium liability law
 - Allow cities to create and preserve affordable housing through optional local tools
- Address other underlying causes of homelessness by providing support to cities to implement innovative local solutions and increasing investments in our state's behavioral health system

Invest in Transportation Infrastructure and Mobility

The economic vitality of our state demands that we invest in our existing transportation infrastructure and prioritize new investments that improve the movement of people and goods across the transportation system in an integrated, efficient, and reliable manner. Sound Cities Association urges the Legislature to:

- Create stable, long-term funding available to cities to address maintenance and preservation of existing infrastructure
- Support improving mobility along significant urban, regional, and state corridors by managing them as an integrated system that supports motor vehicle, transit, bicycle, and pedestrian travel

Provide the Tools for Cities to Address Other Critical Local Priorities

City revenue streams are limited and are not structured to sustainably keep-up with rising costs. Cities need flexible local funding tools, fewer unfunded mandates, and continued support from the state for shared responsibilities. Sound Cities Association urges the Legislature to:

- Give cities funding tools to sustainably address local priorities, such as:
 - Replacing the arbitrary annual 1% cap on property tax increases with a limit tied to inflation plus population growth
 - Increasing flexibility for REET and other existing revenues
 - Continuing streamlined sales tax mitigation to affected cities
- Maintain the state's responsibility to cities by:
 - Fully and equitably funding critical public safety and correctional facility investments including the Basic Law Enforcement Academy and Corrections Officers Academy
 - Continuing smart investments in cost-effective programs including MRSC and the Public Works Assistance Account
 - Meeting the state's commitment to share revenues with cities in order to provide vital services to our shared constituents

AB 5619 | Exhibit 3 | Page 7



Sound Cities Association Legislative Report SCA Consultant Briahna Murray; bmurray@gth-gov.com; (253) 310-5477 April 29, 2019

The legislature adjourned sine die (or "last day") on Sunday evening minutes before midnight, completing all of its work within the constitutionally mandated period of time. Below are the highlights for the end of the session. Full details will follow later this week.

Final Budgets Summarized

Operating Budget

The final operating budget spends \$52.4 billion, an increase of roughly 20% from the 2017-19 budget of \$43.7 billion. The budget is based on five new revenue sources: 1) switching from a flat rate Real Estate Excise Tax to a variable rate based on the sale price of the property (SB 5998); 2) removing a preferential business and occupation tax rate for international investment companies (SB 6016); 3) replacing the out-of-state sales tax exemption with a refund mechanism (SB 5997); 4) increasing the B&O tax rate for travel agents (SB 6004) and 5) raising the B&O tax rate for large financial institutions (HB 2167). In addition, the legislature increases the B&O tax rate for certain business categories and dedicates the revenues to higher education (HB 2158). No capital gains tax was passed.

Capital Budget

The capital budget invests \$4.9 billion in state agency construction projects, grant and loan programs for local governments, and in K-12 school and higher education facility construction. In addition, \$3.8 billion is re-appropriated for projects previously authorized but not yet completed. \$96.5 million for local and community projects awarded through competitive programs and direct legislative grants;

Transportation Budget

The final transportation budget includes a very small list of new projects. This is because actual gas tax revenue ended up being less than projected and the legislature was only able to fund new projects through a one-time \$50 million transfer of Hazardous Substance Tax revenue out of the Model Toxics Control Act Account.

Legislative Priorities

Address Affordable Housing and Homelessness

The final budgets made significant investments in affordable housing:

- \$175 million was allocated to the Housing Trust Fund (a historic high amount!);
- The Legislature approved Senate Bill 5334 to reform the Condominium Liability Act;
- The Legislature approved <u>House Bill 1406</u> which allows local jurisdictions to impose a credit against the state sales tax to fund affordable housing. The final version of the bill authorizes cities and counties to each impose a .0146 credit against the state sales tax. A city is authorized to impose the county's portion of the .0146 if the city has imposed a local tax to fund affordable housing (property or sales) or the county does not utilize its authority;
- House Bill 1590, authorizing counties to councilmanically increase the sales tax to fund affordable housing, did NOT pass.
- Local control is maintained over density, land use and accessory dwelling units. The
 Legislature passed House Bill 1923, which incentivizes rather than mandates cities to accept
 AB 5619 | Exhibit 3 | Page 8

density. The ADU bill that preempted local control, <u>Senate Bill 5812</u>, failed to pass the Legislature.

Item 6.

 The Legislature approved <u>Senate Bill 5444</u> implementing reforms to the state mental health system in response to the *Trueblood* settlement. Additionally, the Operating and Capital Budgets made significant investments into implementing these reforms and funding community behavioral health facilities.

Invest in Transportation Infrastructure and Mobility

 The Legislature did not significantly increase revenue to local governments to meet local transportation needs. The Joint Transportation Committee is tasked with making recommendations to the 2020 Legislature regarding local transportation revenues.

Provide the Tools for Cities to Address Other Critical Local Priorities

- State-shared revenues are fully funded in the final Operating Budget, except for the Public Works Assistance Account. The Operating Budget swept \$160 million out of the account, leaving only \$95 million left in the account - \$85 million which will be available for competitive application.
- The Legislature approved House Bill 1219, providing increased flexibility with real estate excise tax revenues to fund affordable housing.
- The final Operating Budget allocates \$16.4 million to continue streamlined sales tax mitigation payments to impacted jurisdictions through 2021. Additionally, the four-year budget includes an intent to continue the payments through the 21-23 biennium.
- The final Operating Budget allocates the necessary funding for 9 additional classes through the Basic Law Enforcement Academy. This is the amount requested by the Criminal Justice Training Committee to meet the expected law enforcement training needs across the state.
- The Legislature approved Senate Bill 5993 increasing the hazardous substance tax to fund the Model Toxics Control Account and additional stormwater projects.

Item 6.



CITY OF MERCER ISLAND 2019 STATE LEGISLATIVE PRIORITIES

The City of Mercer Island supports the following legislative priorities for 2019:

1. IMPROVING I-90 ACCESS

Mercer Island needs improved access to I-90 to reduce impacts to local streets, enhance traffic safety and increase mobility. We support working with the Washington State Department of Transportation (WSDOT) to:

- a. Implement improvements to the I-90 access ramps, and
- b. Support solutions to relieve congestion on I-90 and I-405.

2. PROVIDING LOCAL FUNDING OPTIONS

Stable tax revenues for local government are essential for providing quality, predictable services to the public. We support legislation to:

- a. Expand upon the options available to local governments to raise revenue including, but not limited to, replacing the annual 1% cap on property tax revenues with a growth limit whose maximum is inflation plus the rate of population growth;
- b. Remove restrictions on REET 2 to match REET 1 and remove the technology and equipment restrictions on both REET 1 and REET 2; and
- c. Retain State-shared revenues and curtail unfunded mandates.

3. PRESERVING AND PROTECTING REGIONAL PARKS

Aubrey Davis Park serves as an important regional pedestrian and bicycle corridor and provides a range of park and recreation amenities for the region. We request funds to implement the Aubrey Davis Master Plan improvements as identified through a comprehensive community engagement process.

4. PROTECTING OUR HEALTH

The health of our community is tied to our residents' individual health. We encourage legislation that:

- a. Supports mental health counseling and social emotional learning in all schools; and
- b. Raises the legal age for buying tobacco and vapor products to age 21.

5. PROTECTING OUR SENIORS, VETERANS AND DISABLED RESIDENTS

Rising property taxes may have a disproportionate impact on our senior, veteran, and disabled residents. We support Senate Bill 6251 that would adjust income thresholds for property tax exemptions.

6. PRESERVING AND PROTECTING THE ENVIRONMENT

It is essential to preserve and protect the environment today and for future generations. We encourage legislation and partnerships that support progressive clean energy, climate protection, or other environmental health measures to achieve the following:

- a. A statewide price on carbon pollution that reinvests a substantial share of revenues into efforts to reduce greenhouse gas emissions;
- b. Reduce transportation-related greenhouse gas emissions by supporting access to public transit, fleet electrification, commute reduction programs, and cleaner fuel standards;
- c. Support an accelerated timeline to retire coal from Puget Sound Energy's portfolio, maximizing replacement with renewable energy;
- d. Expand incentives for distributed solar energy generation; and
- e. Strengthen Washington State Energy Code encouraging "net-zero" buildings.



BUSINESS OF THE CITY COUNCIL CITY OF MERCER ISLAND

AB 5586 October 15, 2019 Regular Business

AGENDA BILL INFORMATION

RECOMMENDED ACTION:	AB 5586: Code Amendments Related to Business Licenses Set Ordinance No. 19C-13, amending Chapter 5 MICC related to business licenses, for second reading and adoption on the November 4, 2019 Consent Calendar.	□ Discussion Only □ Action Needed: □ Motion □ Ordinance □ Resolution
DEPARTMENT OF:	City Manager Deb Estrada, City Clerk	
COUNCIL LIAISON:	n/a	
EXHIBITS:	 Ordinance No. 19C-13 2017 Business License Legislation Information from MR City of Mercer Island Letter to Registered Business Lice 	
CITY COUNCIL PRIORITY:	n/a	
		_

AMOUNT OF EXPENDITURE \$ n/a

AMOUNT BUDGETED \$ n/a

APPROPRIATION REQUIRED \$ n/a

SUMMARY

In 2017, the Washington state legislature passed Engrossed House Bill (EHB) 2005, which is intended to simplify the administration of municipal general business licenses for the applicants and improve the business climate. There are three required actions, including that all cities with business licenses administer business licensing through the state's business license system (BLS) by 2027 or through the FileLocal system by 2020. Staff researched each of the systems and recommended BLS as it is a free service to the City (see <u>AB 5461</u>).

The City of Mercer Island requires business licenses for most businesses, as provided by Chapter 5 of the Mercer Island City Code. There are approximately 4,000 current business license holders. In accordance with EHB 2005, the City worked with the State of Washington to move administration of the City's business licenses to the state business license system (BLS), which went live on October 10. Prior to the Go Live date, staff communicated the changes to business licensing in the MI Weekly, on the City website, and with a one-page mailer sent to each business license holder (see Exhibit 3).

The proposed ordinance (Exhibit 1) brings the MICC into alignment with BLS business practices and is part of the City's compliance with the required changes.

Working with BLS creates a simplified process for businesses with locations in more than one jurisdiction, as they can apply for all business licenses needed via one online location. Also, the change from a calendar year

Item 7.

license (Mercer Island current practice) to a rolling 12-month license (State of Washington practice) will allow businesses to reapply for their state and all local jurisdiction licenses at one time.

The City Council Rules of Procedure require a second reading of ordinances. Since the proposed code amendments are simple and straightforward, the City Council could suspend the Rules and adopt the Ordinance at Tuesday's meeting. Otherwise, it should be set for second reading and adoption on the November 4, 2019 Consent Calendar.

RECOMMENDATION

Set Ordinance No. 19C-13, amending Chapter 5 MICC related to business licenses, for second reading and adoption on the November 4, 2019 Consent Calendar.

Or, alternatively:

- 1. Suspend the City Council Rules of Procedures Section 6.3 requiring a second reading of an ordinance.
- 2. Adopt Ordinance No. 19C-13, amending Chapter 5 of the Mercer Island City Code related to business licenses.

ORDINANCE NO. 19C-13 CITY OF MERCER ISLAND, WASHINGTON

AN ORDINANCE OF THE CITY OF MERCER ISLAND, WASHINGTON RELATING TO BUSINESS LICENSES AND AMENDING CHAPTERS 5.01, 5.02, 5.08, 5.12, 5.16, 5.18, 5.20, AND 5.30 OF THE MERCER ISLAND CITY CODE TITLE 5 TO UPDATE ITEMS IN ACCORDANCE WITH THE STATE OF WASHINGTON BUSINESS LICENSES SYSTEM REQUIREMENTS.

WHEREAS, the City of Mercer Island requires certain businesses to obtain business licenses; and

WHEREAS, Engrossed House Bill (EHB) 2005 was passed by the Washington State Legislature with an effective date of July 23, 2017; and

WHEREAS, EHB 2005 is intended to simplify the administration of municipal general business licenses for the applicants and improve the business climate; and

WHEREAS, EHB 2005 requires that all cities with business licenses administer business licensing through the state's business license system (BLS) by 2027 or through the FileLocal system by 2020; and

WHEREAS, the City of Mercer Island will administer its business licensing through BLS starting in 2019; and

WHEREAS, the BLS has requested changes to the Mercer Island City Code to align with BLS business practices.

NOW, THEREFORE, THE CITY COUNCIL OF THE CITY OF MERCER ISLAND, WASHINGTON, DOES HEREBY ORDAIN AS FOLLOWS:

<u>Amend Chapter 5.01, Business Licenses Code of the Mercer Island City</u>

<u>Code.</u> Chapter 5.01, Business License Code of the Mercer Island City Code is hereby amended as follows:

Chapter 5.01 BUSINESS LICENSE CODE

Sections:

5.01.010	Short title.
5.01.020	Purpose.
5.01.030	Scope.
5.01.035	Definition of "engaging in business."
5.01.040	Business license – Required.
5.01.050	Separate general business license required.
5.01.060	License fees – Payment.
5.01.070	Duration of license.
5.01.080	License renewal – Filing date, <u>Late renewal penalty</u> .
5.01.090	Late charge.
5.01. <u>090</u> 100	Refund request.

```
5.01.110 General business license – Application.
5.01.100120 License issuance and renewal – Appeal from denial.
5.01.110130 Denial, suspension, or revocation of licenses.
5.01.120140 Appeal.
5.01.130150 Display of licenses – Transferability.
5.01.160 Notice of right to suspend or revoke.
5.01.140170 Licenses subject to specific controls.
5.01.150180 Separate offenses.
5.01.160190 Penalty for violations – Principal offender.
5.01.170200 Effect on pending or past prosecutions.
```

. . .

5.01.030 Scope.

All persons and businesses engaging in business within the city of Mercer Island shall be subject to the provisions of this chapter regardless of whether or not a place of business within the city is maintained, unless a specific business license is required to be obtained under the provisions of another chapter of the city code or unless specifically exempted from licensing herein.

...

5.01.040 Business license – Required.

A. It is unlawful for any person or business, whether or not a place of business within the city is maintained, to engage in business in the city without having first obtained and being the holder of a valid and subsisting license to do so, to be known as a "business license," and paying the fees, if any, prescribed herein; provided, that persons under the age of 18 years shall not be required to have a business license.

B. Application for the license is made through the Washington State Department of Revenue's Business Licensing Service. The application must include all information required for all the licenses requested and all fees required for all licenses, as well as the handling fee required by RCW 19.02 075.

5.01.050 Separate general business license required.

A separate license shall be obtained for each branch, establishment or location at which the business-related activity is carried on, and each license shall authorize the licensee to carry on or pursue, or conduct only that business, or business-related activity at that location.

. . .

5.01.070 Duration of license.

All licenses issued pursuant to the provision of this chapter shall expire on December 31 of the year for which they were issued the date established by the Business Licensing Service, unless sooner suspended or revoked in the manner provided in this chapter.

5.01.080 License renewal – Filing date, <u>Late renewal penalty</u>.

Applications for renewal of a license shall-must be made on or before the expiration date provided for hereinestablished by the Business Licensing Service. The renewal application must be submitted to the Business Licensing Service and include all information required to renew all licenses requiring renewal, and all fees due for all licenses being renewed, as well as the handling fee required by RCW 19.02.075. Failure to renew the license by the expiration date will

incur the late renewal penalty required by RCW 19.02.085. Failure to renew within 120 days after the expiration date will result in cancellation of the license and will require submission of a new application for license in order to continue to conduct business in the city. All licenses issued subsequent to the original license shall be deemed renewal licenses if there has been no discontinuance of the licensee's operations or activities.

5.01.090 Late charge.

There shall be assessed by the clerk an additional charge on applications not filed on or before said expiration date as follows:

Days Past Due	Percent of License Fee
16 to 30	25
31 to 60	50
61 or more	75

5.01.<u>090</u>400 Refund request.

If, pursuant to the provisions of this chapter, the applicant's request for a license is denied, either upon original application or renewal, 100 percent of the <u>city's business license</u> fee tendered <u>only</u> shall be refunded <u>by the city</u> to the applicant no later than 90 days following such denial; provided, that no refund shall be made where during the pendency of the original application the applicant has engaged in the business activity for which the license was intended, and in that case such amount shall be forfeited to the city.

5.01.110 General business license – Application.

- A. An application for a business license shall be made to the city clerk.
- B. The application shall be on a form prescribed by the city clerk and shall include:
 - 1. The name of the applicant;
 - 2. His/her residence;
 - 3. The address of the principal place of business of the applicant;
 - 4. The nature and/or type of business to be conducted;
 - 5. The applicant's state employer number, if applicable;
 - 6. The applicant's state sales tax number, if applicable;
 - 7. The number of current employees;
 - 8. A statement, executed under the penalty of perjury, that the facts stated in the application are true and correct to the best of the applicant's knowledge.

5.01.100120 License issuance and renewal – Appeal from denial.

A. The city clerk shall <u>approve</u> <u>issue</u> <u>issuance of</u> a business license to the applicant within 10 working days if the information supplied to the city clerk is complete and the required license fee is paid; otherwise, the license application shall be denied. Upon denial of the application, written notice shall be sent to the applicant as set forth in MICC 5.01.140.

B. Any applicant whose application has been denied may file an appeal and request a hearing as set forth in MICC 5.01.140.

. . .

5.01.<u>130</u>150 Display of licenses – Transferability.

A. Licenses – To Be Posted – Exception. All licenses issued pursuant to this chapter authorizing the maintenance or conducting of any occupation, business, trade or entertainment

at a specified location, shall be posted in a conspicuous place at such location, and such license shall not be tampered with in any manner; provided, however, that when the licensee has no established place of business and goes from place to place or from house to house, then such license must be carried on the person of such licensee while actually engaged in the licensed occupation, business or trade.

B. License – Unlawful Use.

- 1. It is unlawful for any person to use, or permit to be used, any license except those issued approved by the city clerk in conformity with the provisions of this chapter.
- 2. It is unlawful for any person to make, or manufacture, any licenses except upon order of the city clerk.
- C. Licenses Not Transferable. No license issued under provisions of this chapter shall be transferable or assignable, unless specifically provided otherwise. All licenses issued by the city clerk are and remain the property of the city and, if If a license is found in the possession of any person other than the licensee or his servants, agents or employees, such license shall be forthwith confiscated by officials of the city.

5.01.160 Notice of right to suspend or revoke.

Every license issued pursuant to the provisions of this chapter shall state thereon in substance that such license is issued in consideration of the fee paid therefor and that the same is subject to suspension or revocation in the manner provided in this chapter.

<u>Amend Chapter 5.02, Amusement Centers and Amusement Devices of the Mercer Island City Code</u>. Section 5.02.020, License Required of the Mercer Island City Code is hereby amended as follows:

5.02.020 Licenses required.

It shall be unlawful for any person, firm or corporation to conduct or operate an amusement center or to have amusement devices in a place of business in the city without having first obtained an applicable license from the city clerk and having paid the applicable license fee(s) pursuant to the requirements of this chapter. The licenses required under this chapter are in addition to the business license that may be required under chapter 5.01 MICC when applicable.

Amusement center licenses, operator's licenses, and amusement device licenses shall not be required for the play, use, or operation of amusement devices in the following places: private recreational areas, noncommercial recreational areas, public and private schools and governmental buildings.

Applications for licenses under the provisions of this chapter shall be made at the office of the city clerk. Licenses shall be issued for the calendar year and shall expire on December 31 of each year. The license fee for the first year of operation shall be prorated from the first of the month in which the license is obtained. During the year, licenses are subject to revocation for cause or for violation of any of the laws of the state or ordinances of the city.

Amusement center licenses and operator's licenses must be posted in a conspicuous place within the business. Each amusement device within the business must have an amusement device license affixed to the device.

Section 3. Amend Chapter 5.08, Massage Parlors and Bathhouses of the Mercer Island City Code. Section 5.08.030, License and Permits Required of the Mercer Island City Code is hereby amended as follows:

5.08.030 License and permits required.

- A. Business License Required. No person shall conduct, operate or maintain an establishment unless that person has a valid business license issued by the city pursuant to the provisions of this chapter for each and every separate office or place of business conducted by such person.
- B. *Permit Required.* No person shall act as a massagist unless a valid and subsisting permit has been issued to that person by the city pursuant to the provisions of this chapter.
- C. The license and permit required under this chapter are in addition to the business license that may be required under chapter 5.01 MICC when applicable.
- <u>Amend Chapter 5.12, Private Security Agencies of the Mercer Island City</u>
 <u>Code.</u> Section 5.12.020, License Required Fee of the Mercer Island City
 Code is hereby amended as follows:

5.12.020 License – Required – Fee.

No contract investigative agency or contract guard or patrol agency shall furnish private security services, nor shall they advertise, solicit, nor in any way promise or inform anyone that they will perform such services in the city without receiving from the city clerk a license as provided in this chapter. The fee for the license required by this section is \$250 per year. The annual license fee will be waived for those years in which the licensee has obtained a valid private security license from another municipality or county; provided, that each employee who performs security services within the city must register under the provisions of this chapter and pay the annual registration fee. The license required under this chapter is in addition to the business license that may be required under chapter 5.01 MICC when applicable.

Section 5. Amend Chapter 5.16, Regulation and Licensing of Solicitors of the Mercer Island City Code. Section 5.16.030, License Required – Exemptions of the Mercer Island City Code is hereby amended as follows:

5.16.030 License required – Exemptions.

A. It is unlawful for any person to act as a solicitor unless that person first secures a license in the manner provided in this chapter. <u>The license required under this chapter is in addition to the business license that may be required under chapter 5.01 MICC when applicable.</u>

- B. The following are exempt from the licensing and application requirements of this chapter, but must comply with MICC 5.16.020:
 - 1. Newspaper carriers;
 - 2. Not-for-profit solicitors;
- 3. Peddlers of fruit, vegetables, berries, eggs, or any farm produce edibles raised, gathered, produced or manufactured by such person;
- 4. A person who, after being specifically requested by another to do so, calls upon the requestor or his/her household for the purpose of displaying or delivering goods, literature, or giving information about any article, thing, product, or service; and

- 5. All persons under the age of 18 unless employed by another person or organization to conduct solicitation.
- <u>Amend Chapter 5.18, Adult Dances and Regulated Teen Dancing of the Mercer Island City Code</u>. Section 5.18.020, Adult Dance or Dance Hall and Regulated Teen Dancing License Required of the Mercer Island City Code is hereby amended as follows:
- 5.18.020 Adult dance or dance hall and regulated teen dancing License required. No person shall conduct or operate an adult dance or dance hall or have regulated teen dancing on the premises unless the person who is conducting or operating such adult dance or dancehall or having regulated teen dancing on the premises has obtained a license in accordance with the provisions of this chapter. The license required under this chapter is in addition to the business license that may be required under chapter 5.01 MICC when applicable.
- <u>Amend Chapter 5.20, Tow Trucks of the Mercer Island City Code</u>. Section 5.20.020, License Required Application of the Mercer Island City Code is hereby amended as follows:

5.20.020 License – Required – Application.

It is unlawful for any person, firm or corporation engaged in the business of motor vehicle wrecker or towing operator as defined in MICC 5.20.010 to tow or otherwise remove motor vehicles from the scene of an accident, disability or impounding, without first obtaining a license pursuant of the provisions of this chapter, by making written application to the city clerk for such license. The license required under this chapter is in addition to the business license that may be required under chapter 5.01 MICC when applicable.

<u>Amend Chapter 5.30, Adult Cabarets and Adult Entertainment of the Mercer Island City Code.</u> Section 5.30.020, License Required of the Mercer Island City Code is hereby amended as follows:

5.30.020 License required.

- A. It is unlawful for any person to conduct, manage or operate an adult cabaret unless such person is the holder of a valid license from the city to do so, obtained in the manner provided in this chapter.
- B. It is unlawful for any entertainer, employee or manager to knowingly work in or about, or to knowingly perform any service or entertainment directly related to the operation of an unlicensed adult cabaret.
- C. It is unlawful for any entertainer to perform in an adult cabaret unless such person is the holder of a valid license from the city to do so.
- D. It is unlawful for any manager to work in an adult cabaret unless such person is the holder of a valid license from the city to do so.
- E. The licenses required under this chapter are in addition to the business license that may be required under chapter 5.01 MICC when applicable.

Section 9.	city code section amended hereby by a court of competent jurisdictio	ence, clause, or phrase of this ordinance or any y should be held to be invalid or unconstitutional n, such invalidity or unconstitutionality shall not tion, sentence, clause, or phrase of this ection.
Section 10.	Ratification. Any act consistent wo of this ordinance is hereby ratified	vith the authority and prior to the effective date and affirmed.
Section 11.	Effective Date. This Ordinance slafter its passage and publication.	hall take effect and be in full force five days
		er Island, Washington at its regular meeting on need in authentication of its passage.
		CITY OF MERCER ISLAND
		Debbie Bertlin, Mayor
Approved as	to Form:	ATTEST:
Bio Park, Inte	rim City Attorney	Deborah A. Estrada, City Clerk
Date of Public	cation:	



Is Your City Ready for the New Business Licensing Requirements?

April 17, 2018 by <u>Toni Nelson</u>
Category: <u>Revenues</u>, <u>Licensing and Regulation</u>



There are 281 incorporated cities and towns in Washington State and of those, 230 have business license requirements and 46 have adopted local business and occupation (B&O) tax regulations.

EHB 2005, which was passed last year by the legislature, is intended to simplify the administration of municipal general business licenses for the applicant and improve the business climate. The legislation required three distinct actions by

those cities and towns with either business licenses requirements and/or local B&O tax regulations. These legislative actions are detailed in this blog post.

Business License Cities and Towns

EHB 2005 required cities and towns with business license regulations to establish a workgroup that would create a model business license with a minimum threshold and a definition of "engaging in business" by July 2018. The model business license created by the workgroup will be adopted by all cities who have business licensing regulations by January 1, 2019.

The City Business License workgroup has been meeting since last August to draft language for a model business license ordinance that includes both of the legislative requirements of defining the meaning of "engaging in business" and setting a minimum threshold. The results of this work have been released in draft form by the Association of Washington Cities (AWC) to all of its members earlier this month and it is **important** for cities to review and provide feedback on this draft.

The draft model business license language addresses:

- General business licenses, not regulatory licenses or other local B&O taxes;
- · A new uniform definition of engaging in business; and

• Registration with no fee for businesses without a location in the city/town under a specified threshold. The current draft proposal sets this minimum threshold of \$1,000 per year

EHB 2005 also requires all cities and towns with business licenses to administer their business licensing through the state's business license system (BLS) by **2027** or through the FileLocal system by **2020**. Information on each system is as follows

- The BLS currently has over 70 cities/towns that use their system (<u>BLS City Partners</u>) and is in the process of onboarding 24 additional cities per the <u>2018-2019 Local Business Licensing Partnership Plan</u>.
- The <u>FileLocal</u> system administers licenses and/or all local taxes and has 5 city partners (Seattle, Tacoma, Bellevue, Everett, and Lake Forest Park). It is adding several new cities during calendar year 2018.

B&O Tax Cities

EHB 2005 required that a task force on local B&O tax service apportionment under RCW 35.102.130 be established in order to report to the legislature by October 2018. A task force was formed and consists of 3 city representatives, 3 business representatives, and 1 member from the Department of Revenue who serves as a non-voting chair.

The task force must prepare a report with recommendations to simplify the 2-factor service income formula in <u>RCW</u> <u>35.102.130</u> using a market-based model and information typically available in business.

The task force has been meeting monthly since August 2017 and has included tax apportionment models in other states as part of its analysis for reporting back to the legislature by October 31, 2018.

Business License Deadlines

Due to the fact that 82% of cities and towns in Washington State have a business license requirement of some form, the focus of this blog is to bring attention to some of the deadlines associated with these new business licensing requirements.

Review of draft model ordinance: The deadline to review the draft model ordinance developed by the AWC and the City Business License workgroup is fast approaching. If it is appropriate for your jurisdiction, providing feedback to AWC on this draft prior to the end of April will be important. The City Business License workgroup will finalize the draft model at its meeting on May 10th and this model will be presented at AWC's annual conference in Yakima, June 26–29th.

Based on results of the feedback received, the model ordinance will be finalized and AWC will distribute it to cities and towns in July. AWC will conduct outreach during the months of July—October to assist cities and towns with the new legislative requirements.

The Department of Revenue (DOR) will be providing <u>Business License workshops</u> for current BLS partner cities and those cities named in the <u>2018-2019 partnership plan</u> to discuss EHB 2005; the rollout of the Department's Tax and Licensing System Replacement (TLSR); the partner planning for 2018—2021; and to offer a demonstration of the Automated Tax and Licensing Administration System (ATLAS) during the month of June. As new partner cities are rolled into the BLS, there will be additional workshops and webinars provided.

Adoption of the new model business license ordinance: January 1, 2019, is the deadline for cities to adopt the new model ordinance, with one exception: For those <u>BLS partner cities</u>, the model business license ordinance to be adopted in October in order to meet the 75-day Notice of Changes to business license fees required. Item 7.

This equates to October 17, 2018, if the city is changing any of its fee structure on January 1, 2019.

Selection of agency to administer business licensing: The legislation requires that all cities must use one of two systems for its business licensing administration. Due to the volume and complexities of establishing a centralized business licensing system under the BLS, the legislation provides for a phased enrollment between January 1, 2018, and December 31, 2021. If FileLocal is the option selected, it must be made by July 1, 2020.

A city or town that imposes a general business license requirement but has not partnered with the BLS by January 1, 2018, may continue to issue and renew its general business licenses until it partners with either the BLS or the FileLocal systems, but it must adopt the new model business license ordinance by January 1, 2019, in order to do so.

Questions? Comments?

If you have questions about the New Business Licensing Requirements, please feel free to contact me at <u>tnelson@mrsc.org</u> or (206) 625-0916 x109.

If you have questions about other local government issues, please use our <u>Ask MRSC form</u> or call us at **(206) 625-1300** or **(800) 933-6772**.



About Toni Nelson

Toni has over 24 years of experience with Local Government finance and budgeting. Toni's area of expertise include "Cash Basis" accounting and reporting, budgeting, audit prep and the financial issues impacting small local government.

VIEW ALL POSTS BY TONI NELSON

•



FINANCE DEPARTMENT CITY OF MERCER ISLAND, WASHINGTON

9611 SE 36th Street | Mercer Island, WA 98040-3732 (206) 275-7787 | <u>www.mercergov.org</u>

City of Mercer Island Business License Changes

September 2019

Dear Business Owner:

GREAT NEWS! You asked and we listened! Effective October 10, 2019, you will be able to process and pay your City business license <u>online</u>. We are pleased to announce that the City of Mercer Island has partnered with the Washington State Department of Revenue's Business Licensing Service (BLS).

Registering with the City of Mercer Island through the Business Licensing Service

Our partnership with BLS will allow you "one-stop shopping" when maintaining or renewing many of your state and city licenses. New or expanding businesses will be able to apply for their city license online along with other state and local licenses that partner with BLS. We are sure you will value the savings in travel time, wait time, and bookkeeping costs that this service represents. (Please note, B&O returns will not be processed by the State; please continue to send those directly to the City.)

What do I have to do?

Right now, you do not have to take any action. About six weeks before your current license expiration date (mid-November), the State's Business Licensing Service will send you a license renewal letter with instructions on how to renew your City of Mercer Island business license. You may use E-check or credit card to make payment for online transactions. If you prefer to renew your license by mail using the BLS renewal form, please do so in plenty of time to reach BLS before the expiration date and include a check made out to DOR for the appropriate amount. If the renewal is received after the expiration date, a \$15 late filing fee will be assessed pursuant to RCW 19.02.085.

What fees will I have to pay?

For new or renewing licenses, you will pay the City of Mercer Island license fee which is still \$30. Your first renewal under the online system may be prorated for less than a year's duration in order to adjust your Mercer Island city license expiration date to match with the expiration date BLS already has for your business in their statewide system. If the renewal is prorated for less than a full year, you probably will not see other fees on this renewal. However, if your renewal is for 12 or more months, it will also show an additional \$11 renewal processing fee. This fee helps cover BLS processing costs, as well as the printing and mailing of renewals and licenses.

For more information, visit the BLS website at bls.dor.wa.gov or call BLS at 1-800-451-7985.

REMEMBER

This new online option applies only to Business Licenses; business owners must still send B&O returns <u>directly</u> to the City of Mercer Island.



PLANNING SCHEDULE

Item 8.

Please email the City Manager & City Clerk when an agenda item is added, moved, or removed. Special Meetings and Study Sessions begin at 6:00 pm. Regular Meetings begin at 7:00 pm. Items are not listed in any particular order. Agenda items & meeting dates are subject to change.

	OBER 15 ENCES: Bon	DUE TO:	10/4 D/P	10/7 FN	10/7 CA	10/8 Clerk
ITEN	1 TYPE TIME TOPIC			STA	FF	SIGNER
STUE	DY SESSION (5:30-7:00 pm)					
90	AB 5613: Aubrey Davis Park Master Plan Review			Paul West 8 Ryan Daly		
SPEC	CIAL BUSINESS (7:00 pm)			,		'
5	AB 5618: Domestic Violence Action Month Proclamation No. 247			Derek Frank	din	
CON	SENT CALENDAR					
	AB 5614: HB 1406 Resolution No. 1568 - Shared Revenue for Affordab	ole Housing		Alison Van	Gorp	
REGI	ULAR BUSINESS					
60	AB 5617: 2019 Comprehensive Plan Amendments (1st Reading)	Evan Maxim	ı			
30 AB 5619: Draft 2020 State Legislative Priorities				Ali Spietz		
15	AB 5586: Code Amendments Related to Business Licenses (1st Reading	g)		Deb Estrada	ì	
	OBER 24 (THURSDAY, 4:45-6:00 PM) I Notice: published 10/16					
	NCES: Wisenteiner & Anderl					
	Joint Meeting with MISD Board					
30	Sister City Student Reception (30 Minutes; 5:45 – 6:15)			Deb		
NO	VEMBER 4 (MONDAY)			10/00	10/00	
Lega	Notice: published 10/30	DUE TO:	10/25 D/P	10/28 FN	10/28 CA	10/29 Clerk
	ENCES:			CTA		CICNED
	1 TYPE TIME TOPIC			STA	FF	SIGNER
EXEC	CUTIVE SESSION (5:00-6:00 pm)	``t C !!	ala andre an Ale			
60	For planning or adopting the strategy or position to be taken by the C bargaining, professional negotiations, or grievance or mediation proceedings while in progress pursuant to RCW 42.30	eedings, or				
STU	DY SESSION (6:00-7:00 pm)					
60	AB xxxx: Zayo Franchise Discussion			Bio Park		
SPEC	CIAL BUSINESS (7:00 pm)					
CON	SENT CALENDAR					
AB xxxx: Puget Sound Emergency Radio Network (PSERN) Operator Interlocal						
	AB xxxx: Puget Sound Emergency Radio Network (PSERN) Operator Interlocal Agreement					
		iteriocai		Dave Jokine Cindy Good		

	AB xxxx: Final 2020 State Legislative Priorities	Ali Spietz	Item 8.
	AB xxxx: Business Licenses and Regulations Code Amendment (2nd Reading & Adoption)	Deb Estrada	
	AB 5612: Groveland Park Repair & Shoreline Improvements Project Closeout	Paul West	
PUBL	IC HEARING		
REGL	JLAR BUSINESS		
15	AB xxxx: City B&O Tax Model Ordinance (1st Reading)	LaJuan Tuttle & Deb Estrada	
30	AB xxxx: Q3 Sustainability Update	Ross Freeman	
30	AB xxxx: HB 1406 Ordinance 1^{st} Reading and Adoption - Shared Revenue for Affordable Housing	Alison Van Gorp	
30	AB xxxx: 2020 Comprehensive Plan Amendment Docket	Evan Maxim	
EXEC	UTIVE SESSION		

	'EMBER 5	
Legal	Notice: published 10/30	
	CANCELED (Election Day)	

	/EMBER 19 NCES:	DUE TO:	11/8 D/P	11/11 FN	11/11 CA	11/12 Clerk	
ITEM	TYPE TIME TOPIC			STA	SIGNER		
STUE	DY SESSION (5:00-7:00 pm) (Time change TBD)						
60	AB xxxx: Community Needs Assessment		Cindy Good	win			
SPECIAL BUSINESS (7:00 pm)							
Key to the City Presentation							
CONS	SENT CALENDAR						
	AB xxxx: Zayo Franchise 2nd Reading & Adoption			Bio Park			
	AB xxxx: City B&O Tax Model Ordinance (2nd Reading & Adoption)				LaJuan Tuttle & Deb Estrada		
PUBL	LIC HEARING						
60	AB xxxx: 2019-2020 Mid-Biennial Budget Review (Third Quarter 2019 Report & 2019-2020 Budget Adjustments; NORCOM 2020 budget resoutility rate resolutions; and 2020 property tax ordinances Legal Notice	olution; 202	20	LaJuan Tuttl	e		
REGU	JLAR BUSINESS						
30	AB xxxx: ARCH Update and 2020 Work Plan and Budget			Alison Van (Gorp		
60	AB xxxx: Minor Code Amendments (1st Reading)			Evan Maxim	l		
30	AB xxxx: Rooftop Railings Code Amendment (1st Reading)			Evan Maxim	1		
60	60 AB xxxx: Aubrey Davis Park Master Plan Adoption				Ryan		
60	AB xxxx: Sound Transit Park-and-Ride Parking Permit Program			Kirsten Tayl	or		
EXEC	UTIVE SESSION						

For planning or adopting the strategy or position to be taken by the City Council during the course of any collective bargaining, professional negotiations, or grievance or mediation proceedings, or reviewing the proposals made in negotiations or proceedings while in progress pursuant to RCW 42.30.140(4)(b)

	EMBER 3 NCES:	11/22 D/P	11/25 FN	11/25 CA	11/26 Clerk		
ITEM	TYPE TIME TOPIC			STA	FF	SIGNER	
STUD	Y SESSION (6:00-7:00 pm)						
SPECIAL BUSINESS (7:00 pm)							
CONS	SENT CALENDAR						
	AB xxxx: Minor Code Amendments (2 nd Reading & Adoption)				Evan Maxim		
	AB xxxx: Rooftop Railings Code Amendment (2 nd Reading & Adoption)			Evan Maxim			
	AB xxxx: CPD Development and Construction Permit Fees Update (Res	solution)		Alison VanG			
PUBL	IC HEARING						
30	AB xxxx: Interim Design and Concealment Standards for Small Cell Fac Ordinance (Extension and Adoption) Legal Notice: 10/30	cilities Depl	oyment	Evan Maxim			
REGL	JLAR BUSINESS						
	AB xxxx: CIP Projects Update and Project Management Report				le		
	AB xxxx: Community Facility – Planning Commission report	Evan Maxim	1				
EXEC	UTIVE SESSION						

DEC	EMBER 17			
	POTENTIALLY CANCELED			

OTHER ITEMS TO BE SCHEDULED:

- Process to Appoint Permanent City Manager K. Segle
- Open Space Vegetation Management Report A.
 Sommargren
- Comprehensive Mobility Plan (ST Settlement) K. Taylor
- Utility Projects Update J. Kintner
- Pilot Project for Short-Term Commuter Parking E. Holmes

2020 Agenda Items:

- Pavement 101 (Q1)
- Stormwater Dissolved Metals Testing Report (Q2)
- Joint Meeting with Parks & Recreation Commission (Feb)
- Code Compliance and Short-Term Rentals Discussion A. Van Gorp

MISD BOARD JOINT MEETING DATES:

- Thursday, October 24, 2019, 4:45-6:00 pm
- Thursday, April 23, 2020, 4:45-6:00 pm

2020

30

JANUARY 7 ABSENCES:	DUE TO:	12/27 D/P	12/30 FN	12/30 CA	12/31 Clerk
ITEM TYPE TIME TOPIC			STA	FF	SIGNER
STUDY SESSION (6:00-7:00 pm)					

Item 8.

					Item 8.
SPECIAL BUSINESS (7:00 pm)					
CONSENT CALENDAR					
CONSERVI CALENDAR					
PUBLIC HEARING					
REGULAR BUSINESS					
EXECUTIVE SESSION					
EXECUTIVE SESSION					
JANUARY 21	DUE	1/10	1/12	1/13	1/14
ABSENCES:	TO:	D/P	1/13 FN	CA	Clerk
ITEM TYPE TIME TOPIC			STA		SIGNER
			JIA		SIGNER
STUDY SESSION (6:00-7:00 pm)					
60 MIFYS Foundation Strategic Plan Report			Cindy Good	win	
SPECIAL BUSINESS (7:00 pm)					
CONSENT CALENDAR					
PUBLIC HEARING					
REGULAR BUSINESS					
EXECUTIVE SESSION					
JANUARY 24 (FRIDAY) - PLANNING SESSION					
LEGAL NOTICE					
JANUARY 25 (SATURDAY) - PLANNING SESSION					
LEGAL NOTICE					
FEDDILARY 4	DUE	4/24-	4/23	1/27	1/20
FEBRUARY 4 ABSENCES:	DUE TO:	1/24 D/P	1/27 FN	1/27 CA	1/28 Clerk
ITEM TYPE I TIME I TOPIC			STA		SIGNER

STUDY SESSION (6:00-7:00 pm)		Item 8.
SPECIAL BUSINESS (7:00 pm)		
CONSENT CALENDAR		
PUBLIC HEARING		
REGULAR BUSINESS		
EXECUTIVE SESSION		

FEBRUARY 18 ABSENCES:	DUE TO:	2/7 D/P	2/10 FN	2/10 CA	2/11 Clerk
ITEM TYPE TIME TOPIC			STAFF		SIGNER
STUDY SESSION (6:00-7:00 pm)					
SPECIAL BUSINESS (7:00 pm)					
CONSENT CALENDAR					
PUBLIC HEARING					
REGULAR BUSINESS					
EXECUTIVE SESSION					

ANNUAL (ROUTINE) ITEMS:

Council/City Manager:

- Legislative Agenda (Q3 & Q4)
- City Council Annual Planning Session (Q1)
- Adoption of City Council Priorities (Q2)
- City Council Mid-Year Planning Session (Q2)
- Sustainability Update (Q1 & Q3)
- Boards & Commissions Annual Appointments (Q2)

Community Planning and Development:

- ARCH Budget and Work Program (Q1)
- ARCH Trust Fund Recommendations (Q1)
- Code Amendment to Update School Impact Fees (Q3)
- Comprehensive Plan Amendments (Q4)
- Comprehensive Plan Docket (Q4)

Finance/Budget:

Every Year:

- General Fund & REET Surplus Disposition (Q2)
- 4th Quarter Financial Status Report & Budget Adjustments (Q2)
- 1st Quarter Financial Status Report & Budget Adjustments (Q2)
- 2nd Quarter Financial Status Report & Budget Adjustments (Q3)
- 3rd Quarter Financial Status Report & Budget Adjustments (Q4)

– Odd Years:

 Mid-Biennial Budget Review (3rd Quarter Financial Status Report & Budget Adjustments, Utility Rates, and Property Tax Levy) (Nov Mtg)

– Even Years:

- Capital Improvement Program (CIP) Budget Kick-Off (2nd Mar Mtg)
- Operating Budget Kick-Off (Mid-Year PS)
- Proposed Budget: Presentation & Distribution (1st Oct Mtg)
- Proposed Budget: Operating Budget Review (2nd Oct Mtg)
- Proposed Budget: Capital Improvement Program Review (1st Nov Mtg)
- Proposed Budget: Finalize Changes & Adopt Tax Ordinances and Fee Resolutions (2nd Nov Mtg)
- Final Budget Adoption (1st Dec Mtg)

Fire Department:

Item 8.

Human Resources:

- Police & Police Support Collective Bargaining Agreements
- Fire Collective Bargaining Agreement
- AFSCME Collective Bargaining Agreement

Parks & Recreation:

- Open Space Conservancy Trust Board Annual Report and Work Plan (Q2)
- Open Space Vegetation Management Report (Q2, every other year)

Public Works:

- Bid Awards & Project Close-Outs
- Public Hearing: Preview of 6-YearTransportation Improvement Program (Q2)
- Adoption of 6-YearTransportation Improvement Program (Q2)

Youth & Family Services:

 Interlocal Agreement with MISD for School Mental Health Counselors (Q3)

Proclamations:

- Martin Luther King Jr. Day (1st Jan)
- Black History Month (1st Feb)
- Women's History Month & International Women's Day (1st Mar)
- Sexual Assault Awareness Month (1st Apr)
- Safe Boating and Paddling Week (2nd May)
- Parks and Recreation Month (1st Jul)
- National Recovery Month (1st Sep)
- National Preparedness Month (1st Sep)
- Mayor's Day of Concern for the Hungry (1st Sep)
- Peace Day on Mercer Island (September 18)
- Domestic Violence Action Month (1st Oct)
- Veteran's Day (1st Nov)